Supplemental Exhibit List

<u>S. Exh.</u>

24	Hall & Assocs. v. Environmental Protection Agency, No. 13-823 RLW (D.D.C. June 4, 2013) Dkt entry #8, Defendant's Motion for Summary Judgment (filed Aug. 7, 2013)
25	Hall & Assocs. v. Environmental Protection Agency, No. 13-830-JEB (D.D.C. June 4, 2013) Dkt entry #9, Defendant's Motion for Summary Judgment (filed Aug. 7, 2013).
26	Letter from Ken Moraff, EPA, to John Hall, Hall & Associates re: Freedom of Information Act Request No. EPA-HQ-2013-000723 (Sept. 11, 2013)
27	EPA Responsive Documents for FOIA Request No. EPA-HQ-2013-000723
28	FOIA Request EPA-HQ-2013-003781
29	FOIA Request EPA-HQ-2013-003782
30	FOIA Request EPA-HQ-2013-003783
31	Letter from Deborah Nagle, EPA to John Hall, Hall & Associates re: Freedom of Information Act Request EPA-HQ-2013-003781, EPA-HQ-2013-003782, EPA- HQ-2013-003783 including the responsive documents (Apr. 19, 2013)
32	Taunton Waste Water Treatment Plant, Draft NPDES Permit No. MA0100897
33	EPA, Guiding Principles on an Optional Approach for Developing and Implementing a Numeric Nutrient Criterion that Integrates Causal and Response Parameters (Sept. 12, 2013)

Supplemental Exhibit 24

S. Exh. 24 Case 1:13-cv-00823-RLW Document 8 Filed 08/07/13 Page 1 of 29

^o

UNITED STATES DISTRICT COURT FOR THE DISTRICT OF COLUMBIA

)
HALL & ASSOCIATES,)
)
Plaintiff,)
)
V.)
)
U.S. ENVIRONMENTAL PROTECTION	
AGENCY,)
)
Defendant.)
)

Civil Action No. 13-823 (RLW)

DEFENDANT'S MOTION FOR SUMMARY JUDGMENT

Plaintiff, Hall & Associates, has brought this action against Defendant, United States Environmental Protection Agency ("EPA"), under the Freedom of Information Act ("FOIA"), 5 U.S.C. § 552, as amended, challenging EPA's response to a series of nine separate FOIA requests that Plaintiff submitted in October 2012. As of this filing, EPA has satisfied all of its obligations with respect to Plaintiff's nine FOIA requests. As there are no material facts in dispute, Defendant respectfully moves this Court pursuant to Federal Rule of Civil Procedure 56 for summary judgment as to all claims asserted in this action. Defendant respectfully submits that the attached memorandum of points and authorities, supporting declaration and exhibits thereto establish that the EPA is entitled to the relief it is seeking.

Date: August 7, 2013

Respectfully submitted,

RONALD C. MACHEN JR., D.C. Bar #447889 United States Attorney for the District of Columbia

DANIEL F. VAN HORN, D.C. Bar #924092 Chief, Civil Division

By: /s/ Michelle Lo

Case 1:13-cv-00823-RLW Document 8 Filed 08/07/13 Page 2 of 29

MICHELLE LO Assistant United States Attorney 555 4th Street, N.W. Washington, D.C. 20530 Tel: (202) 514-5134 Fax: (202) 514-8780 Michelle.Lo2@usdoj.gov

Of counsel: Scott Albright, Esq. Office of General Counsel U.S. Environmental Protection Agency

S. Exh. 24 Case 1:13-cv-00823-RLW Document 8 Filed 08/07/13 Page 3 of 29

UNITED STATES DISTRICT COURT FOR THE DISTRICT OF COLUMBIA

HALL & ASSOCIATES,))
Plaintiff,)))
v.)))
U.S. ENVIRONMENTAL PROTECTION AGENCY,)))
Defendant.))

Civil Action No. 13-830 (JEB)

DEFENDANT'S STATEMENT OF MATERIAL FACTS NOT IN GENUINE DISPUTE

Pursuant to Local Civil Rule 7(h), Defendant, the United States Environmental Protection Agency ("EPA" or "Agency"), respectfully submits this Statement of Material Facts Not in Genuine Dispute in support of Defendant's Motion for Summary Judgment.

1. In October 2012, Plaintiff, a "regulatory consultant and/or special counsel to municipal and private entities regarding environmental matters," submitted a series of nine FOIA requests to EPA Headquarters on behalf of the Great Bay Municipal Coalition ("the Coalition"), an association of five New Hampshire cities, Dover, Exeter, Newmarket, Portsmouth, and Rochester, that discharge directly into the Great Bay Estuary or into its tributaries. Compl. ¶¶ 2, 9 & Ex. 1.

2. Plaintiff's FOIA requests sought records associated with EPA's proposed National Pollutant Discharge Elimination System ("NPDES") permits for Dover, Exeter, and Newmarket, New Hampshire. Declaration of Deborah Nagle ("Nagle Decl.") ¶¶ 5-6.

3. The various requirements for limiting pollution in the Clean Water Act, 33 U.S.C.
§ 1251, *et seq.*, are implemented on a facility-specific basis by incorporating appropriate

Case 1:13-cv-00823-RLW Document 8 Filed 08/07/13 Page 4 of 29

discharge limits and other requirements into an NPDES permit issued to the facility by the EPA or by an EPA-approved state program. *Id.*

4. The subject matter of Plaintiff's FOIA requests generally related to the determination by EPA Region 1 under the Clean Water Act to impose an effluent limitation for total nitrogen on publicly owned treatment works operated by Dover, Exeter, and Newmarket to improve transparency and allow eelgrass recovery in the tidal rivers and Great Bay. *Id.* ¶ 6; Compl. ¶ 2.

5. Prior to the submission of its nine FOIA requests, the Coalition, through Plaintiff, sent a 15-page letter dated May 4, 2012, to the EPA Administrator and the EPA Inspector General alleging "scientific misconduct" on the part of EPA Region 1 over the development of nutrient effluent limitations for sewage treatment plants discharging into the Great Bay Estuary. *Id.* ¶ 11 & Ex. 1; Nagle Decl. ¶ 8.

6. The Coalition demanded that a review of the Great Bay water quality criteria compliance and permitting "be withdrawn from EPA Region 1 and transferred to an independent panel of experts" and that "Region 1's actions be reviewed by the Office of Inspector General." Compl. ¶ 11 & Ex. 1.

7. By letter dated September 27, 2012, Nancy Stoner, then Acting Assistant Administrator for the Office of Water, responded that there was no evidence that Region 1 had engaged in any scientific misconduct. Compl. ¶ 12 & Ex. 2; Nagle Decl. ¶ 8.

8. On October 4, 2012, Plaintiff, on behalf of the Coalition, submitted a FOIA request, EPA-HQ-2013-000197, to EPA Headquarters seeking records relied upon by EPA's Office of Water and the Interim Science Integrity Official to determine that scientific

Case 1:13-cv-00823-RLW Document 8 Filed 08/07/13 Page 5 of 29

misconduct, as alleged in the Coalition's May 4, 2012, letter, had not occurred. Compl. ¶ 13-

14; Nagle Decl. ¶ 7. Specifically, Plaintiff sought the following records:

- 1. Emails or correspondence between EPA Headquarters and any outside party including, but not limited to, EPA Region 1, New Hampshire Department of Environmental Services, Conservation Law Foundation, or Dr. Fred Short regarding the Coalition's allegations.
- 2. The administrative record, excluding emails from the Coalition or the Coalition's counsel, relied upon by EPA Headquarters in rendering the decision that no scientific misconduct has occurred in this case.
- 3. Any documents, developed by EPA Headquarters or its contractors, including fact sheets, internal assessments, briefing memorandums, meeting minutes, which evaluated and/or discussed whether or not EPA Region 1 engaged in scientific misconduct.

Compl. ¶ 13 & Ex. 3; Nagle Decl. ¶ 7.

9. On October 22, 2012, Plaintiff submitted a series of eight additional FOIA requests to EPA Headquarters seeking correspondence associated with the Coalition's May 4, 2012, letter and EPA's September 27, 2012, response, as well as correspondence between EPA and the New Hampshire Department of Environmental Services. Compl. ¶¶ 15, 17 & Exs. 5-11, 19; Nagle Decl. ¶ 9.

10. In seven of the eight requests submitted on October 22, 2012, which were designated EPA-HQ-2013-000711 through EPA-HQ-2013-000717, Plaintiff asked that the EPA produce records to rebut various statements taken directly from the Coalition's May 4, 2012, letter concerning the relationship between nutrient loadings and impairments in the Great Bay Estuary and the decision-making and peer review process. Compl. ¶ 15 & Exs. 5-11; Nagle Decl. ¶¶ 4, 9.

11. On November 16, 2012, Ross Brennan, Associate Chief of the State and Regional Branch, Water Permits Division, requested that the deadline for EPA Headquarters to respond to

Case 1:13-cv-00823-RLW Document 8 Filed 08/07/13 Page 6 of 29

Plaintiff's FOIA requests be extended to November 30, 2012, to allow sufficient coordination with Region 1, to which Plaintiff consented. Nagle Decl. ¶ 10 & Ex. A.

12. On November 17 and November 19, 2012, Plaintiff followed up with Mr. Brennan to clarify its view that the FOIA requests to Headquarters were limited to documents in EPA Headquarters' possession and therefore distinct from the FOIA requests received by Region 1, and that it did not believe that coordination with Region 1 was necessary. *Id.* ¶ 11 & Ex. B.

13. Mr. Brennan replied that he understood the distinction between the FOIA requests sent to Headquarters and Region 1, but that the Agency would nonetheless be coordinating with Region 1 to ensure consistency in its response given that "the two sets of FOIA requests both seek information about aspects of the same issue." *Id.* ¶ 11 & Ex. C.

14. Shortly after receiving Plaintiff's October 4, 2012, FOIA request, EPA-HQ-2013-000197, Mr. Brennan identified all of the EPA employees who had been involved in the Agency's response to the May 4, 2012, letter from the Plaintiff, since the EPA's response was the focus of that FOIA request, provided each staff member with a copy of the October 4, 2012, FOIA request, and asked each to provide "copies of documents and e-mail messages that are potentially responsive." Nagle Decl. ¶¶ 14-17.

15. Mr. Brennan first identified the four staff members of the Water Permits Division who had involvement with the Agency's response to Plaintiff's May 4, 2012, allegations, and followed up with additional potentially relevant custodians in other offices who had also been involved with the Agency's response. *See id*.

16. All relevant custodians searched their files and produced records potentially responsive to Plaintiff's October 4, 2012, FOIA request, or affirmed that they did not have any responsive records. *See id.* ¶¶ 19-20.

Case 1:13-cv-00823-RLW Document 8 Filed 08/07/13 Page 7 of 29

17. On November 1, 2012, following his receipt of seven October 22, 2012, FOIA requests (EPA-HQ-2013-000711 through EPA-HQ-2013-000717), Mr. Brennan forwarded these seven requests to the same set of EPA personnel from whom he had sought documents responsive to the October 4, 2012, FOIA request, although he did not at that time have an opportunity to conduct a full review of the seven requests. *Id.* ¶ 18.

18. Mr. Brennan noted that the October 22 requests focused specifically on certain assertions in EPA correspondence or other documents related to Great Bay, but asked respondents nevertheless to determine whether they had potentially responsive documents in addition to those provided in response to the October 4 FOIA request. *Id.*

19. Subsequent to Mr. Brennan's requests for documents that were potentially responsive to the seven October 22, 2012, requests, Mr. Perkins advised Mr. Brennan that Region 1 had received FOIA requests from the Plaintiff similar to the seven October 22 FOIA requests and considered such requests to be an inappropriate use of FOIA. *Id.* ¶ 21.

20. On November 16, 2012, Mr. Brennan requested from Plaintiff additional time for EPA Headquarters to respond to the October 4 FOIA request and the seven October 22 FOIA requests, at which time Plaintiff observed that it had submitted an eighth FOIA request on October 22, 2012, that had apparently not yet come to Mr. Brennan's attention. *Id.* ¶ 22.

21. That afternoon, Plaintiff confirmed the extension of the deadline to November 30, 2012, and attached a copy of the eighth FOIA request that it submitted on October 22, 2012, EPA-HQ-2013-000723, which sought: "(1) a copy of all materials (other than the 2009 Criteria document) provided to the peer reviewers and (2) any records indicating whether the peer reviewers were allowed to review comments developed by the Coalition, or its representatives,

Case 1:13-cv-00823-RLW Document 8 Filed 08/07/13 Page 8 of 29

after the 'public comment period' for the 2009 Criteria document, when it was learned that a peer review was ongoing." *Id.*; Compl. ¶ 17 & Ex. 19.

22. Based on his knowledge of the documents that relevant EPA personnel had already provided in response to the October 4, 2012, request and the seven other October 22, 2012, FOIA requests, Mr. Brennan determined that Headquarters would not likely have documents responsive to EPA-HQ-2013-000723 because any such involvement with peer reviewers would have been through Region 1. Nagle Decl. ¶ 22.

23. Based on Headquarters' and the Region's review of Plaintiff's multiple FOIA requests, EPA determined that seven of the October 22 FOIA requests to Headquarters, EPA-HQ-2013-000711 through EPA-HQ-2013-000717, did not reasonably or properly describe the records being sought. *Id.* ¶ 23.

24. Rather than directly describing and identifying records to be collected by Headquarters, seven of the requests Plaintiff submitted on October 22, 2012, posed complex and subjectively crafted assertions that Plaintiff was asking Headquarters to show to be "incorrect" through the production of Agency records, and would necessarily have required that EPA staff conduct research and review a vast array of Agency materials in order to respond. *Id.*

25. On November 30, 2012, EPA Headquarters provided its final response to all of Plaintiff's FOIA requests, producing five documents in full in response to the October 4 request and no documents in response to the eight October 22 requests. *Id.* ¶ 25; Compl. Ex. 21.

26. With respect to the Plaintiff's October 22, 2012, requests, EPA objected to the requests "as they do not reasonably describe the records being sought, as required by 40 CFR 2.102(c), and improperly request that the Agency conduct analysis and research and formulate opinions." Nagle Decl. ¶ 25; Compl. Ex. 21.

Case 1:13-cv-00823-RLW Document 8 Filed 08/07/13 Page 9 of 29

27. The EPA determined that Plaintiff should be classified as a "commercial requester" under 40 C.F.R. § 2.107(c)(i). Nagle Decl. ¶ 26.

28. Initially, fees for the Plaintiff's nine FOIA requests were calculated under 40 C.F.R. § 2.107(c)(i)-(ii) as follows: (1) three hours of searches by six manager-level employees, at the rate of \$41.00 per hour; (2) six hours of review time by Mr. Brennan, at the rate of \$41.00 per hour; and (3) six hours of review time by attorneys in the Office of General Counsel at the rate of \$41.00 per hour. *Id.* ¶ 27.

29. The six hours of review time performed by Mr. Brennan was based upon his review of the collected documents to determine their responsiveness to the Plaintiff's October 4 FOIA request, consultation with the relevant custodians and agency counsel, and coordination of the Headquarters' response with EPA Region 1's response to the 18 FOIA requests that it had received. *Id*.

30. EPA Headquarters consolidated the billing for its responses, and assessed Plaintiff a total charge of \$615.00 (based upon \$123.00 for search time and \$492.00 for review time). *Id.*

31. On December 2012, Plaintiff appealed Headquarters' response to its FOIA requests, challenging the \$615.00 in fees and asserting that its October 22 FOIA requests were sufficiently clear. *Id.* ¶ 28; Compl. Ex. 22.

32. By letter dated February 15, 2013, the EPA's Office of General Counsel informed Plaintiff that its administrative appeals of the nine FOIA request determinations at issue were granted in part as to the fees charged, and that the invoice was remanded to the Office of Water for recalculation of fees, but denied Plaintiff's challenge to the determination that seven of the October 22 FOIA requests, EPA-HQ-2013-000711 through EPA-HQ-2013-000717, were not proper FOIA requests. Nagle Decl. ¶ 30; Compl. Ex. 26.

Case 1:13-cv-00823-RLW Document 8 Filed 08/07/13 Page 10 of 29

33. EPA invited Plaintiff to clarify or modify its seven requests "in a non-question form by providing specific information, such as a subject matter as to the records" being sought. Nagle Decl. ¶ 30; Compl. Ex. 26.

34. With respect to the eighth request submitted on October 22, EPA-HQ-2013-000723, EPA advised that responsive documents may be located in Region 1, and referred that request to Region 1 for direct response. Nagle Decl. ¶ 30; Compl. Ex. 26.

35. Following the remand of the fee invoice to the Office of Water for recalculation, the Office of Water recalculated the invoice to reflect only those costs incurred for portions of the review with which Mr. Brennan was personally involved. Nagle Decl. ¶ 31 & Ex. D.

36. The Office of Water recalculated Plaintiff's invoice, which reflected a total of six hours of review time at a rate of \$41.00 per hour, for a total of \$246.00, and billed Plaintiff this amount on August 6, 2013. *Id.*

Date: August 7, 2013

Respectfully submitted,

RONALD C. MACHEN JR., D.C. Bar #447889 United States Attorney for the District of Columbia

DANIEL F. VAN HORN, D.C. Bar #924092 Chief, Civil Division

By: <u>/s/ Michelle Lo</u> MICHELLE LO Assistant United States Attorney 555 4th Street, N.W. Washington, D.C. 20530 Tel: (202) 514-5134 Fax: (202) 514-8780 Michelle.Lo2@usdoj.gov

Of counsel: Scott Albright, Esq. Office of General Counsel U.S. Environmental Protection Agency

S. Exh. 24 Case 1:13-cv-00823-RLW Document 8 Filed 08/07/13 Page 11 of 29

UNITED STATES DISTRICT COURT FOR THE DISTRICT OF COLUMBIA

HALL & ASSOCIATES,)
Plaintiff,)
v.)
U.S. ENVIRONMENTAL PROTECTION AGENCY,	
Defendant.))

Civil Action No. 13-823 (RLW)

MEMORANDUM OF POINTS AND AUTHORITIES IN SUPPORT OF DEFENDANT'S MOTION FOR SUMMARY JUDGMENT

Plaintiff, Hall & Associates, has brought this action to challenge the response by the Defendant, the United States Environmental Protection Agency ("EPA" or "Agency"), to a series of nine Freedom of Information Act ("FOIA"), 5 U.S.C. § 552, as amended, requests that Plaintiff submitted in October 2012. As of this filing, the EPA has satisfied all of its obligations with respect to the nine requests seeking records in the possession of Agency Headquarters. Specifically, the EPA conducted a search reasonably designed to uncover records responsive to one request submitted on October 4, 2012, and produced to Plaintiff all of the responsive, non-exempt Agency records subject to the FOIA to which it is entitled. The EPA also fully responded to one of the requests submitted on October 22, 2012, advising the Plaintiff that any responsive records would reside with EPA Region 1. Moreover, the EPA properly determined that the remaining seven requests submitted on October 22, 2012, did not reasonably describe the records sought, and declined to process the requests absent any further clarification from the Plaintiff. Finally, the \$246.00 in fees that the EPA assessed in connection with its response to Plaintiff's nine FOIA requests were reasonable and consistent with EPA regulations and the

FOIA in light of the technical nature of Plaintiff's requests and the need for coordination with an EPA regional office that had also received similar FOIA requests from the Plaintiff. As there are no material facts in dispute, EPA is entitled to summary judgment with respect to all claims that have been asserted in this action.

BACKGROUND

I. PLAINTIFF'S SUBMISSION OF NINE FOIA REQUESTS TO HEADQUARTERS

This case arises out of a series of nine FOIA requests that Plaintiff, a "regulatory consultant and/or special counsel to municipal and private entities regarding environmental matters," submitted to EPA Headquarters on behalf of the Great Bay Municipal Coalition ("the Coalition"), an association of five New Hampshire cities, Dover, Exeter, Newmarket, Portsmouth, and Rochester, that discharge directly into the Great Bay Estuary or into its tributaries. Compl. ¶¶ 2, 9 & Ex. 1.

A. Background of Plaintiff's Nine FOIA Requests

Plaintiff's FOIA requests sought records associated with EPA's proposed National Pollutant Discharge Elimination System ("NPDES") permits for Dover, Exeter, and Newmarket, New Hampshire. Declaration of Deborah Nagle ("Nagle Decl.") ¶¶ 5-6. The Clean Water Act, 33 U.S.C. § 1251, *et seq.*, is the primary federal statute focused on protecting the Nation's surface waters from pollution, and the NPDES permit program created under Section 402 of the Clean Water Act, 33 U.S.C. § 1342, is a centerpiece of this effort. *Id.* ¶ 5. Unless authorized by an NPDES permit, point source discharges of pollutants to the surface waters of the United States are generally prohibited.¹ *Id.* The Clean Water Act's various requirements for limiting

¹ Section 502(14) of the Clean Water Act defines "point source" as "any discernible, confined and discrete conveyance, including but not limited to any pipe, ditch, channel, tunnel, conduit, well, discrete fissure, container, rolling stock, concentrated animal feeding operation, or vessel or other floating craft, from which pollutants are or may be discharged. This term does not include

S. Exh. 24 Case 1:13-cv-00823-RLW Document 8 Filed 08/07/13 Page 13 of 29

pollution are implemented on a facility-specific basis by incorporating appropriate discharge limits and other requirements into an NPDES permit issued to the facility by the EPA or by an EPA-approved state program. *Id.* EPA Region 1 administers the NPDES program and issues NPDES permits in New Hampshire. *Id.* The subject matter of Plaintiff's FOIA requests generally related to the determination by Region 1 under the Clean Water Act to impose an effluent limitation for total nitrogen on publicly owned treatment works operated by Dover, Exeter, and Newmarket to improve transparency and allow eelgrass recovery in the tidal rivers and Great Bay. *Id.* ¶ 6; Compl. ¶ 2. Plaintiff alleges the EPA's nutrient limitations were based on the New Hampshire Department of Environmental Services draft 2009 Numeric Nutrient Criteria document ("2009 Criteria document") and "[t]he Coalition's particular interest in the requested documents is that the Coalition's communities have received final NPDES permits or have been told by EPA that they will be receiving NPDES permits from EPA Region 1, based upon the 2009 Criteria document." Compl. ¶ 2.

Prior to the submission of its nine FOIA requests, the Coalition, through Plaintiff, sent a 15-page letter dated May 4, 2012, to the EPA Administrator and the EPA Inspector General alleging "scientific misconduct" on the part of EPA Region 1 over the development of nutrient effluent limitations for sewage treatment plants discharging into the Great Bay Estuary. *Id.* ¶ 11 & Ex. 1; Nagle Decl. ¶ 8. The Coalition demanded that the review of the Great Bay water quality criteria compliance and permitting be withdrawn from EPA Region 1 and transferred to an independent panel of experts and that the Region's actions be investigated by the Office of Inspector General. Compl. ¶ 11 & Ex. 1. By letter dated September 27, 2012, Nancy Stoner, then Acting Assistant Administrator for the Office of Water, responded that there was no agricultural storm water discharges and return flows from irrigated agriculture." 33 U.S.C. \$1362.

Case 1:13-cv-00823-RLW Document 8 Filed 08/07/13 Page 14 of 29

evidence that Region 1 had engaged in any scientific misconduct. Compl. ¶ 12 & Ex. 2; Nagle Decl. ¶ 8.

Thereafter, on October 4, 2012, Plaintiff, on behalf of the Coalition, submitted a FOIA request, EPA-HQ-2013-000197, to EPA Headquarters seeking records relied upon by EPA's Office of Water and the Interim Science Integrity Official to determine that scientific misconduct, as alleged in the Coalition's May 4, 2012, letter, had not occurred. Compl. ¶¶ 13-14; Nagle Decl. ¶ 7. Specifically, Plaintiff sought the following records:

- 1. Emails or correspondence between EPA Headquarters and any outside party including, but not limited to, EPA Region 1, New Hampshire Department of Environmental Services, Conservation Law Foundation, or Dr. Fred Short regarding the Coalition's allegations.
- 2. The administrative record, excluding emails from the Coalition or the Coalition's counsel, relied upon by EPA Headquarters in rendering the decision that no scientific misconduct has occurred in this case.
- 3. Any documents, developed by EPA Headquarters or its contractors, including fact sheets, internal assessments, briefing memorandums, meeting minutes, which evaluated and/or discussed whether or not EPA Region 1 engaged in scientific misconduct.

Compl. ¶ 13 & Ex. 3; Nagle Decl. ¶ 7. Several weeks later, on October 22, 2012, Plaintiff submitted a series of eight additional FOIA requests to EPA Headquarters seeking correspondence associated with the Coalition's May 4, 2012, letter and EPA's September 27, 2012, response, as well as correspondence between EPA and the New Hampshire Department of Environmental Services. Compl. ¶¶ 15, 17 & Exs. 5-11, 19; Nagle Decl. ¶ 9. The October 22, 2012, requests were designated EPA-HQ-2013-000711 through EPA-HQ-2013-000717 and EPA-HQ-2013-000723. Nagle Decl. ¶ 4. Specifically, in seven of the eight requests submitted on October 22, EPA-HQ-2013-000711 through EPA-HQ-2013-000717, Plaintiff asked that the EPA produce records to rebut various statements taken directly from the Coalition's May 4,

Case 1:13-cv-00823-RLW Document 8 Filed 08/07/13 Page 15 of 29

2012, letter concerning the relationship between nutrient loadings and impairments in the Great Bay Estuary and the decision-making and peer review process. Compl. ¶ 15 & Exs. 5-11; Nagle Decl. ¶ 9.

On November 16, 2012, Ross Brennan, Associate Chief of the State and Regional Branch, Water Permits Division, requested that the deadline for EPA Headquarters to respond to Plaintiff's FOIA requests be extended to November 30, 2012, to allow sufficient coordination with Region 1, to which Plaintiff consented. Nagle Decl. ¶ 10 & Ex. A. On November 17 and November 19, 2012, Plaintiff followed up with Mr. Brennan to clarify its view that the FOIA requests to Headquarters were limited to documents in EPA Headquarters' possession and therefore distinct from the FOIA requests received by Region 1, and that it did not believe that coordination with Region 1 was necessary. *Id.* ¶ 11 & Ex. B. Mr. Brennan replied that he understood the distinction between the FOIA requests sent to Headquarters and Region 1, but that the Agency would nonetheless be coordinating with Region 1 to ensure consistency in its response given that "the two sets of FOIA requests both seek information about aspects of the same issue." *Id.* ¶ 11 & Ex. C.

B. EPA's Processing of and Responses to Plaintiff's Nine FOIA Requests

Shortly after receiving Plaintiff's October 4, 2012, FOIA request, EPA-HQ-2013-000197, Mr. Brennan identified all of the EPA employees who had been involved in the Agency's response to the May 4, 2012, letter from the Plaintiff, since the EPA's response was the focus of that FOIA request, provided each staff member with a copy of the October 4, 2012, FOIA request, and asked each to provide "copies of documents and e-mail messages that are potentially responsive." Nagle Decl. ¶¶ 14-17. Mr. Brennan first identified the four staff members of the Water Permits Division who had involvement with the Agency's response to

Case 1:13-cv-00823-RLW Document 8 Filed 08/07/13 Page 16 of 29

Plaintiff's May 4, 2012, allegations, and followed up with additional potentially relevant custodians in other offices who had also been involved with the Agency's response. *See id.* The custodians included Peter Grevatt, who was the interim EPA Science Integrity Official at the time of the Agency's response to Plaintiff's allegations, and who was referred to in the October 4, 2012, request. Nagle ¶ 17; Compl. Ex. 3. All relevant custodians searched their files and produced records potentially responsive to Plaintiff's October 4, 2012, FOIA request, or affirmed that they did not have any responsive records. *See* Nagle Decl. ¶¶ 19-20.

On November 1, 2012, following his receipt of seven October 22, 2012, FOIA requests (EPA-HQ-2013-000711 through EPA-HQ-2013-000717), Mr. Brennan forwarded these seven requests to the same set of EPA personnel from whom he had sought documents responsive to the October 4, 2012, FOIA request, although he did not at that time have an opportunity to conduct a full review of the seven requests. *Id.* ¶ 18. Subsequent to Mr. Brennan's requests for documents that were potentially responsive to the seven October 22, 2012, requests, Mr. Perkins advised Mr. Brennan that Region 1 had received FOIA requests from the Plaintiff similar to the seven October 22 FOIA requests and considered such requests to be an inappropriate use of FOIA. *Id.* ¶ 21.

On November 16, 2012, Mr. Brennan requested from Plaintiff additional time for EPA Headquarters to respond to the October 4 FOIA request and the seven October 22 FOIA requests, at which time Plaintiff observed that it had submitted an eighth FOIA request on October 22, 2012, that had apparently not yet come to Mr. Brennan's attention. *Id.* ¶ 22. That afternoon, Plaintiff confirmed the extension of the deadline to November 30, 2012, and attached a copy of the eighth FOIA request that it submitted on October 22, 2012, EPA-HQ-2013-000723, which sought: "(1) a copy of all materials (other than the 2009 Criteria document) provided to the peer

S. Exh. 24 Case 1:13-cv-00823-RLW Document 8 Filed 08/07/13 Page 17 of 29

reviewers and (2) any records indicating whether the peer reviewers were allowed to review comments developed by the Coalition, or its representatives, after the 'public comment period' for the 2009 Criteria document, when it was learned that a peer review was ongoing." *Id.*; Compl. ¶ 17 & Ex. 19. Based on his knowledge of the documents that relevant EPA personnel had already provided in response to the October 4, 2012, request and the seven other October 22, 2012, requests, Mr. Brennan determined that Headquarters would not likely have documents responsive to EPA-HQ-2013-000723 because such any involvement with peer reviewers would have been through Region 1. Nagle Decl. ¶ 22.

Following this, Mr. Brennan participated in conference calls with attorneys in EPA's Office of General Counsel and Region 1's Office of Regional Counsel to discuss the October 22 FOIA requests, including the eighth request, EPA-HQ-2013-000723, and to coordinate Headquarters' responses with Region 1's response to the 18 FOIA requests that it had received from Plaintiff. *Id.* ¶ 23. Based on Headquarters' and the Region's review of Plaintiff's multiple FOIA requests, EPA determined that seven of the October 22 FOIA requests to Headquarters, EPA-HQ-2013-000711 through EPA-HQ-2013-000717, did not reasonably or properly describe the records being sought. *Id.* Rather than directly describing and identifying records to be collected by Headquarters, Plaintiff's requests posed complex and subjectively crafted assertions that Plaintiff was asking Headquarters to show to be "incorrect" through the production of Agency records, and would necessarily have required that EPA staff conduct research and review a vast array of Agency materials in order to respond. *Id.*

On November 30, 2012, EPA Headquarters provided its final response to all of Plaintiff's FOIA requests, producing five documents in full in response to the October 4 request and no documents in response to the eight October 22 requests. *Id.* ¶ 25; Compl. Ex. 21. With respect

S. Exh. 24 Case 1:13-cv-00823-RLW Document 8 Filed 08/07/13 Page 18 of 29

to the Plaintiff's October 22, 2012, requests, EPA Headquarters objected to the requests "as they do not reasonably describe the records being sought, as required by 40 CFR 2.102(c), and improperly request that the Agency conduct analysis and research and formulate opinions." Nagle Decl. ¶ 25; Compl. Ex. 21.

The EPA determined that Plaintiff should be classified as a "commercial requester" under 40 C.F.R. § 2.107(c)(i). Nagle Decl. ¶ 26. Pursuant to 40 C.F.R. § 2.107(c)(i), the Agency is required to charge "for the time spent searching for records, reviewing the records for possible disclosure, and for the cost of each page of duplication" even if no responsive records are found or if responsive records are deemed to be exempt from disclosure. Initially, fees for the Plaintiff's nine FOIA requests were calculated under 40 C.F.R. § 2.107(c)(i)-(ii) as follows: (1) three hours of searches by six manager-level employees, at the rate of \$41.00 per hour; (2) six hours of review time by Mr. Brennan, at the rate of \$41.00 per hour; and (3) six hours of review time by attorneys in the Office of General Counsel at the rate of \$41.00 per hour. Id. ¶ 27. The six hours of review time performed by Mr. Brennan was based upon his review of the collected documents to determine their responsiveness to the Plaintiff's October 4 FOIA request, consultation with the relevant custodians and agency counsel, and coordination of the Headquarters' response with EPA Region 1's response to the 18 FOIA requests that it had received. Id. Because all nine FOIA requests involved the same group of individuals reviewing related issues and documents, and because EPA Headquarters provided one consolidated response to the nine requests, EPA Headquarters consolidated the billing for its responses, and assessed Plaintiff a total charge of \$615.00 (based upon \$123.00 for search time and \$492.00 for review time).

Case 1:13-cv-00823-RLW Document 8 Filed 08/07/13 Page 19 of 29

II. PLAINTIFF APPEALS EPA'S FOIA DETERMINATIONS

On December 2012, Plaintiff appealed Headquarters' response to its FOIA requests, challenging the \$615.00 in fees and asserting that its October 22 FOIA requests were sufficiently clear. *Id.* ¶ 28; Compl. Ex. 22. By letter dated February 15, 2013, the EPA's Office of General Counsel informed Plaintiff that its administrative appeals of the nine FOIA request determinations at issue were granted in part as to the fees charged, and that the invoice was remanded to the Office of Water for recalculation of fees, but denied Plaintiff's challenge to the determination that seven of the eight October 22 FOIA requests, EPA-HQ-2013-000711 through EPA-HQ-2013-000717, were not proper FOIA requests. Nagle Decl. ¶ 30; Compl. Ex. 26. EPA invited Plaintiff to clarify or modify its seven requests "in a non-question form by providing specific information, such as a subject matter as to the records" being sought. Nagle Decl. ¶ 30; Compl. Ex. 26. With respect to the eighth request submitted on October 22, EPA-HQ-2013-000723, EPA advised that responsive documents may be located in Region 1, and referred that request to Region 1 for direct response. Nagle Decl. ¶ 30; Compl. Ex. 26.

Following the remand of the fee invoice to the Office of Water for recalculation, the Office of Water recalculated the invoice to reflect only those costs incurred for portions of the review with which Mr. Brennan was personally involved. Nagle Decl. ¶ 31 & Ex. D. The Office of Water recalculated Plaintiff's invoice, which reflected a total of six hours of review time at a rate of \$41.00 per hour, for a total of \$246.00, and billed Plaintiff this amount. *Id.*

LEGAL STANDARD

Summary judgment is appropriate when the pleadings and evidence "show that there is no genuine issue as to any material fact and that the moving party is entitled to judgment as a matter of law." Fed. R. Civ. P. 56(c); *Anderson v. Liberty Lobby, Inc.*, 477 U.S. 242, 247 (1986);

S. Exh. 24 Case 1:13-cv-00823-RLW Document 8 Filed 08/07/13 Page 20 of 29

Celotex Corp. v. Catrett, 477 U.S. 317, 322 (1986); *Tao v. Freeh*, 27 F.3d 635, 638 (D.C. Cir. 1994). The party seeking summary judgment must demonstrate the absence of a genuine issue of material fact. *See Celotex*, 477 U.S. at 248. A genuine issue of material fact is one that "might affect the outcome of the suit under the governing law." *Anderson*, 477 U.S. at 248. Once the moving party has met its burden, the nonmoving party "may not rest upon the mere allegations or denials of his pleading, but . . . must set forth specific facts showing that there is a genuine issue for trial." *Id.*

The "vast majority" of FOIA cases are decided on motions for summary judgment. See Brayton v. Office of U.S. Trade Rep., 641 F.3d 521, 527 (D.C. Cir. 2011); Media Research Ctr. v. U.S. Dep't of Justice, 818 F. Supp. 2d 131, 136 (D.D.C. 2011) ("FOIA cases typically and appropriately are decided on motions for summary judgment."); Citizens for Responsibility & Ethics in Washington v. U.S. Dep't of Labor, 478 F. Supp. 2d 77, 80 (D.D.C. 2007) ("CREW"). An agency may be entitled to summary judgment in a FOIA case if it demonstrates that no material facts are in dispute, it has conducted an adequate search for responsive records and each responsive record that it has located either has been produced to the plaintiff or is exempt from disclosure. See Weisberg v. Dep't of Justice, 627 F.2d 365, 368 (D.C. Cir. 1980). To meet its burden, a defendant may rely on reasonably detailed and non-conclusory declarations. See McGehee v. C.I.A., 697 F.2d 1095, 1102 (D.C. Cir. 1983); Vaughn v. Rosen, 484 F.2d 820 (D.C. Cir. 1973), cert. denied, 415 U.S. 977 (1974); Media Research Ctr., 818 F. Supp. 2d at 137. "[T]he Court may award summary judgment solely on the basis of information provided by the department or agency in declarations when the declarations describe 'the documents and the justifications for nondisclosure with reasonably specific detail, demonstrate that the information withheld logically falls within the claimed exemption, and are not controverted by either contrary

Case 1:13-cv-00823-RLW Document 8 Filed 08/07/13 Page 21 of 29

evidence in the record nor by evidence of agency bad faith."" *CREW*, 478 F. Supp. 2d at 80 (quoting *Military Audit Project v. Casey*, 656 F.2d 724, 738 (D.C. Cir. 1981)). "[A]n agency's justification for invoking a FOIA exemption is sufficient if it appears 'logical' or 'plausible."" *Media Research Ctr.*, 818 F. Supp. 2d at 137 (quoting *Larson v. Dep't of State*, 565 F.3d 857, 862 (D.C. Cir. 2009)).

In support of this motion, the EPA has submitted the detailed Declaration of Deborah Nagle, Director of the Water Permits Division, Office of Wastewater Management, Office of Water, at EPA Headquarters to explain and justify its response to Plaintiff's nine FOIA requests.

ARGUMENT

I. EPA IS ENTITLED TO SUMMARY JUDGMENT BECAUSE IT CONDUCTED A SEARCH REASONABLY CALCULATED TO UNCOVER RECORDS RESPONSIVE TO REQUEST NOS. EPA-HQ-2013-000197 & EPA-HQ-2013-000723

Under the FOIA, an agency must undertake a search that is "reasonably calculated to uncover all relevant documents." *Weisberg v. Dep't of Justice*, 705 F.2d 1344, 1351 (D.C. Cir. 1983). If it conducts such a search, an agency's search for records is adequate. *See Valencia-Lucena v. U.S. Coast Guard*, 180 F.3d 321, 325 (D.C. Cir. 1999); *Oglesby v. Dep't of the Army*, 920 F.2d 57, 68 (D.C. Cir. 1990) ("[T]he agency must show that it made a good faith effort to conduct a search for the requested records, using methods which can be reasonably expected to produce the information requested."). A search is not inadequate merely because it failed to "uncover[] every document extant." *SafeCard Servs., Inc. v. S.E.C.*, 926 F.2d 1197, 1201 (D.C. Cir. 1991); *see Judicial Watch v. Rossotti*, 285 F. Supp. 2d 17, 26 (D.D.C. 2003) (explaining that "[p]erfection is not the standard by which the reasonableness of a FOIA search is measured"). Rather, a search is inadequate only if the agency fails to "show, with reasonable detail, that the search method . . . was reasonably calculated to uncover all relevant documents." *Oglesby*, 920

Case 1:13-cv-00823-RLW Document 8 Filed 08/07/13 Page 22 of 29

F.2d at 68. An adequate search is determined on a case-by-case basis. *Davis v. Dep't of Justice*, 460 F.3d 92, 103 (D.C. Cir. 2006) ("[T]he adequacy of an agency's search is measured by a standard of reasonableness, and is dependent upon the circumstances of the case." (internal quotation marks and citation omitted)). "Once the agency has shown that its search was reasonable, the burden shifts to [plaintiff] to rebut [defendant's] evidence by a showing that the search was not conducted in good faith." *Moore v. F.B.I.*, 883 F. Supp. 2d 155, 162 (D.D.C. 2012). Hypothetical assertions are insufficient to raise a material question of fact with respect to the adequacy of an agency's search. *Oglesby*, 920 F.2d at 67 n.13. "Agency affidavits enjoy a presumption of good faith that withstands purely speculative claims about the existence and discoverability of other documents." *Chamberlain v. U.S. Dep't of Justice*, 957 F. Supp. 292, 294 (D.D.C. 1997), *aff'd*, 124 F.3d 1309 (D.C. Cir. 1997).

Here, as Ms. Nagle's declaration establishes, the EPA's search was reasonably calculated to uncover all Headquarters records responsive to Plaintiff's October 4 FOIA request, EPA-HQ-2013-000197. Specifically, upon receipt of Plaintiff's October 4, 2012, FOIA request, Mr. Brennan noted that it focused on the EPA's response to Plaintiff's May 4, 2012, allegations of scientific misconduct, and accordingly identified all of the Water Permits Division staff members who had been involved in the Agency's response. Nagle Decl. ¶¶ 14-15. Given the Water Permits Division's oversight for authorized State and Territorial NPDES programs and its role in providing technical assistance and support to EPA regional water programs, it was reasonable for Mr. Brennan to determine that the relevant staff members in this office would possess responsive records and/or be able to identify individuals in other offices likely to possess responsive records. Mr. Brennan instructed each recipient to provide copies of documents and e-mail messages that are potentially responsive, given that the request sought a specific set of records,

S. Exh. 24 Case 1:13-cv-00823-RLW Document 8 Filed 08/07/13 Page 23 of 29

that is, emails or correspondence between EPA Headquarters and "any outside party" regarding the Coalition's allegations, the administrative record relied upon by EPA Headquarters, and any documents "developed by EPA Headquarters or its contractors . . . which evaluated and/or discussed whether or not EPA Region 1 engaged in scientific misconduct." Compl. ¶ 13 & Ex. 3; Nagle Decl. ¶ 7. Mr. Brennan also followed up with additional potentially relevant custodians in other offices who had also been involved with the Agency's response, including the interim Science Integrity Official specifically referred to in the request, and confirmed that all identified custodians had completed their searches and provided any documents that were potentially responsive. Nagle Decl. ¶¶ 15-17, 19-20. *See Citizens for Responsibility & Ethics in Washington v. U.S. Dep't of Justice*, 822 F. Supp. 2d 12, 19 (D.D.C. 2011) (finding that agency took steps reasonably calculated to uncover all relevant documents where "the search was directed at the people and offices most likely to have responsive information").

Given these diligent steps to identify the people and offices most likely to possess records responsive to Plaintiff's October 4, 2012, FOIA request, the Court should find that the EPA conducted a thorough search reasonably designed to uncover all relevant documents. *See Roman v. Dep't of Air Force*, No. 12-1381 (EGS), 2013 WL 3388393, at *7 (D.D.C. July 9, 2013) (concluding that it was reasonable for an agency to take a general approach to its search where agency tasked staff member who was familiar with all aspects of a government research program to search for records in response to plaintiff's claim that more than one research facility existed); *Anderson v. U.S. Dep't of State*, 661 F. Supp. 2d 6, 11 (D.D.C. 2009) (finding that "[m]anually searching the retired records without using specific search terms could reasonably be expected to produce the requested information given the limited scope of the request and the fact that those

Case 1:13-cv-00823-RLW Document 8 Filed 08/07/13 Page 24 of 29

conducting the search were familiar with the request" and holding that agency's description of its search was therefore sufficient).

In addition, with regard to the last of the eight requests that Plaintiff submitted on October 22, EPA-HQ-2013-000723, the EPA properly determined that Headquarters likely did not have any records responsive to this request, particularly in light of Plaintiff's insistence that the FOIA requests submitted to Headquarters were limited to documents in the possession of EPA Headquarters. *See* Nagle Decl. ¶ 11. As Ms. Nagle explained, based on Mr. Brennan's knowledge of the documents that relevant EPA personnel had already provided in response to the October 4, 2012, FOIA request, Mr. Brennan determined that Headquarters would not likely have documents responsive to EPA-HQ-2013-000723 because any such involvement with peer reviewers would have been through Region 1. *Id.* ¶ 22. As a result, the Court should find that the EPA responded to request EPA-HQ-2013-000723 in advising Plaintiff that any responsive records would likely reside with Region 1.

II. EPA CORRECTLY DENIED SEVEN OF PLAINTIFF'S OCTOBER 22, 2012, FOIA REQUESTS AS IMPROPER BECAUSE THE REQUESTS DID NOT REASONABLY DESCRIBE THE RECORDS SOUGHT

The FOIA requires that "each agency, upon any request for records which (i) reasonably describes such records and (ii) is made in accordance with published rules stating the time, place, fees (if any), and procedures to be followed, shall make the records promptly available to any person." *See* 5 U.S.C. § 552(a)(3)(A). An agency's obligation to produce responsive records, however, is not triggered until its receipt of a request that reasonably describes the records being sought. *See id.* The congressional rationale behind the particularity requirement was to ensure that "a professional employee of the agency, familiar with the general subject area, could reasonably be expected to find the desired documents." *Nurse v. Sec'y of Air Force*, 231 F.

Case 1:13-cv-00823-RLW Document 8 Filed 08/07/13 Page 25 of 29

Supp. 2d 323, 328 (D.D.C. 2002). An agency is not, however, required to exercise "clairvoyant capabilities" to determine the nature of a FOIA request. *Id.* (granting defendant summary judgment based upon plaintiff's failure to adequately particularize his FOIA request where the agency chief stated that the agency was unable to determine what form the plaintiff was looking for, or where it would be located). Even where a request might identify the documents requested with sufficient precision to enable the agency to identify them, courts have found that it is improper to require an agency to search for a broadly described request as it would "impose an unreasonable burden upon the agency" to locate a document that may or may not exist. *Am. Fed'n of Gov't Employees, Local 2782 v. Dep't of Commerce*, 907 F.2d 203, 209 (D.C. Cir. 1990) (citing *Goland v. CIA*, 607 F.2d 339, 353 (D.C. Cir. 1978)).

Consistent with the case law, the EPA correctly determined that seven of the eight requests that Plaintiff submitted on October 22, EPA-HQ-2013-000711 through EPA-HQ-2013-000717, seeking records to rebut various statements taken from the Coalition's May 4, 2012, letter alleging scientific misconduct on the part of Region 1 were improperly formulated FOIA requests, as the requests did not reasonably describe the records sought. *See* Compl. ¶ 15 & Exs. 5-11; Nagle Decl. ¶ 9. Rather, these seven FOIA requests, similar to 18 FOIA requests that Plaintiff had separately submitted to Region 1,² were crafted in the nature of interrogatories, and would have the EPA perform research in order to produce "records or factual analyses" to *disprove* certain statements taken directly from the Coalition's scientific misconduct letter, including, for example, statements such as:

² Plaintiff has opted to challenge EPA's response to the 18 FOIA requests submitted to Region 1 in a separate lawsuit. *See Hall & Assocs. v. U.S. Environmental Protection Agency*, No. 13-830-JEB (D.D.C. filed June 4, 2013).

- "[a]lthough available data in 2008 did not show the Great Bay Estuary was nutrient impaired, EPA asked [New Hampshire Department of Environmental Services] to change the impairment listing to 'nitrogen impaired' to avoid a potential lawsuit with Conservation Law Foundation," Compl. Ex. 6;
- "EPA first informed the state it must formally adopt the new numeric criteria and then, after Conservation Law Foundation threatened to sue EPA if Great Bay wasn't listed as nutrient impaired, EPA told the state criteria adoption wasn't needed," Compl. Ex. 7;
- "[t]he numeric criteria document development developed by [New Hampshire Department of Environmental Services], with EPA's assistance, did not include the prior information and findings of studies confirming that [total nitrogen] criteria for eelgrass and DO were not based on a demonstrated 'cause and effect' relationship therefore, both the State of New Hampshire and EPA knew that these numeric criteria were based on confounded correlations that did not show [total nitrogen] caused the claimed changes in either transparency or DO," Compl. Ex. 10.

In effect, Plaintiff sought to have EPA "conduct legal research and/or to provide answers to questions disguised as a FOIA request," which runs contrary to the purpose of a FOIA request. *See Satterlee v. I.R.S.*, No. 05-3181-CV-S-FJG, 2006 WL 3160963, at *3 (W.D. Mo. Oct. 30, 2006); *Morris v. Cmm'r, I.R.S.*, No. CV-F-97-5031-GEB-DLB, 1997 WL 842413, at *1 (E.D. Cal. Nov. 25, 1997) (explaining that "it is clear that nothing in the [FOIA] requires 'answers to interrogatories' but rather and only disclosure of documentary matters which are not exempt") (quoting *DiViaio v. Kelley*, 571 F.2d 538, 542-43 (10th Cir. 1978)). On appeal, the EPA denied Plaintiff's challenge to the determination these seven October 22 FOIA requests, EPA-HQ-2013-000711 through EPA-HQ-2013-000717, were not proper FOIA requests, and invited Plaintiff to clarify or modify its seven requests "in a non-question form by providing specific information, such as a subject matter as to the records" being sought. Nagle Decl. ¶ 30. Although Plaintiff had clarified the scope of the documents sought in 18 similar FOIA requests submitted to Region 1, it failed to provide any such clarification here. *See Hall & Assocs. v. U.S. Environmental Protection Agency*, No. 13-830-JEB (D.D.C. filed June 4, 2013), Compl. (ECF No. 1) ¶ 15.

Case 1:13-cv-00823-RLW Document 8 Filed 08/07/13 Page 27 of 29

Accordingly, the Court should grant summary judgment in favor of the EPA because the Agency's determination as to these seven FOIA requests, which required further clarification that Plaintiff failed to supply, was proper. *See Perez-Rodriguez v. U.S. Dep't of Justice*, 888 F. Supp. 2d 175, 181 (D.D.C. 2012) (holding that it was reasonable for the agency to seek clarification of FOIA request where request left agency staff to divine the requester's intentions and agency would have had to guess which offices to search and engage in unduly burdensome exercise of searching more than 100 offices to locate responsive records).

III. EPA'S ASSESSMENT OF MODEST REVIEW FEES WAS REASONABLE

Finally, the Plaintiff objects to the requested fees on the grounds that the initial requested amount is unreasonable, complaining that "EPA's assessment of \$615.00 for processing the Coalition's FOIA requests is inconsistent with the work performed and excessive in light of the four documents provided." *See* Compl. ¶ 30. The EPA initially assessed \$615.00 in fees for search and review time applicable to commercial requesters, but revised its fee assessment to \$246.00 based upon six hours of review time following the administrative appeal. *See* Nagle Decl. ¶¶ 26, 31. The EPA's remanded calculation was based solely on six hours of review time performed by Mr. Brennan, charged at \$41 per hour for commercial requesters, and did not include any fees for any of the searches that had been performed. *See id.* ¶ 31. Plaintiff does not contest its designation as a commercial requester or dispute that the hourly rates are consistent with EPA regulations. *See* 40 C.F.R. § 2.107(c)(i)-(ii).

To the extent Plaintiff continues to challenge the revised invoice of \$246.00, the record establishes the reasonableness of this modest fee amount. The six hours of review time performed by Mr. Brennan involved his identification of relevant custodians, his review of compiled documents to determine their responsiveness to the Plaintiff's FOIA requests, his

Case 1:13-cv-00823-RLW Document 8 Filed 08/07/13 Page 28 of 29

consultations with relevant custodians and agency attorneys to understand the scope of the Plaintiff's requests and ensure a reasonable search, and his coordination with EPA Region 1 to ensure consistency between Headquarters' and the Region's responses to the multiple FOIA requests submitted by the Plaintiff. *See* Nagle Decl. ¶ 26. In view of the multiple requests and levels of review and coordination required, the EPA's assessment of \$246.00 based upon six hours of review time in response to nine FOIA requests was entirely reasonable.

Consequently, the Plaintiff's "bare allegations" that the EPA's fee assessment is unreasonable is insufficient to create a genuine issue of material fact sufficient to avoid summary judgment on this issue. *See Rosenberg v. U.S. Dep't of Immigration & Customs Enforcement*, No. 12-452 (CKK), 2013 WL 3803899, at *9-*10 (D.D.C. July 23, 2013) (citing *Nat'l Treas. Employees Union v. Griffin*, 811 F.2d 644, 650 (D.C. Cir. 1987)).

CONCLUSION

For the reasons set forth above, the EPA respectfully requests that this Court grant summary judgment in its favor as to all claims in this case.

Date: August 7, 2013

Respectfully submitted,

RONALD C. MACHEN JR., D.C. Bar #447889 United States Attorney for the District of Columbia

DANIEL F. VAN HORN, D.C. Bar #924092 Chief, Civil Division

By: /s/ Michelle Lo MICHELLE LO Assistant United States Attorney 555 4th Street, N.W. Washington, D.C. 20530 Tel: (202) 514-5134 Fax: (202) 514-8780 Michelle.Lo2@usdoj.gov

Case 1:13-cv-00823-RLW Document 8 Filed 08/07/13 Page 29 of 29

Of counsel: Scott Albright, Esq. Office of General Counsel U.S. Environmental Protection Agency

Supplemental Exhibit 25

S. Exh. 25 Case 1:13-cv-00830-JEB Document 9 Filed 08/07/13 Page 1 of 27

UNITED STATES DISTRICT COURT FOR THE DISTRICT OF COLUMBIA

)
HALL & ASSOCIATES,)
)
Plaintiff,)
)
V.)
)
U.S. ENVIRONMENTAL PROTECTION)
AGENCY,)
)
Defendant.)
)

Civil Action No. 13-830 (JEB)

DEFENDANT'S MOTION FOR SUMMARY JUDGMENT

Plaintiff, Hall & Associates, has brought this action against Defendant, United States Environmental Protection Agency ("EPA"), under the Freedom of Information Act ("FOIA"), 5 U.S.C. § 552, as amended, challenging EPA's response to 18 FOIA requests that Plaintiff submitted on September 26, 2012. As of this filing, EPA has satisfied all of its obligations with respect to Plaintiff's 18 FOIA requests. EPA has conducted an adequate search for responsive records, produced to Plaintiff all of the non-exempt, responsive records subject to the FOIA to which it is entitled, properly withheld portions of one draft letter under FOIA Exemption 5, and assessed reasonable fees. As there are no material facts in dispute, Defendant respectfully moves this Court pursuant to Federal Rule of Civil Procedure 56 for summary judgment as to all claims asserted in this action. Defendant respectfully submits that the attached memorandum of points and authorities, supporting declarations and exhibits thereto establish that the EPA is entitled to the relief it is seeking.

Date: August 7, 2013

Respectfully submitted,

RONALD C. MACHEN JR., D.C. Bar #447889 United States Attorney

Case 1:13-cv-00830-JEB Document 9 Filed 08/07/13 Page 2 of 27

for the District of Columbia

DANIEL F. VAN HORN, D.C. Bar #924092 Chief, Civil Division

By: /s/ Michelle Lo MICHELLE LO Assistant United States Attorney 555 4th Street, N.W. Washington, D.C. 20530 Tel: (202) 514-5134 Fax: (202) 514-8780 Michelle.Lo2@usdoj.gov

Of counsel: Scott Albright, Esq. Office of General Counsel U.S. Environmental Protection Agency

S. Exh. 25 Case 1:13-cv-00830-JEB Document 9 Filed 08/07/13 Page 3 of 27

UNITED STATES DISTRICT COURT FOR THE DISTRICT OF COLUMBIA

HALL & ASSOCIATES,))
Plaintiff,))
v.)
U.S. ENVIRONMENTAL PROTECTION AGENCY,))
Defendant.))

Civil Action No. 13-830 (JEB)

DEFENDANT'S STATEMENT OF MATERIAL FACTS NOT IN GENUINE DISPUTE

Pursuant to Local Civil Rule 7(h), Defendant, the United States Environmental Protection Agency ("EPA" or "Agency"), respectfully submits this Statement of Material Facts Not in Genuine Dispute in support of Defendant's Motion for Summary Judgment.

1. By letters dated September 26, 2012, Plaintiff, a "regulatory consultant and/or special counsel to municipal and private entities regarding environmental matters," submitted 18 FOIA requests to EPA's Region 1, the Agency's regional office for the New England States. Compl. ¶¶ 9, 11 & Exs. 1-18; Declaration of Stephen Perkins ("Perkins Decl.") ¶ 2.

2. Plaintiff alleges that it made the 18 FOIA requests on behalf of the Great Bay Municipal Coalition ("the Coalition"), an association of five New Hampshire cities, Dover, Exeter, Newmarket, Portsmouth, and Rochester, that discharge directly into the Great Bay Estuary or into its tributaries. Compl. ¶ 2, 11; Perkins Decl. Ex. A.

3. The 18 FOIA requests sought records associated with EPA's proposed National Pollutant Discharge Elimination System ("NPDES") permits for Dover, Exeter, and Newmarket, New Hampshire. Perkins Decl. ¶ 5.

Case 1:13-cv-00830-JEB Document 9 Filed 08/07/13 Page 4 of 27

4. The various requirements for limiting pollution in the Clean Water Act, 33 U.S.C. § 1251, *et seq.*, are implemented on a facility-specific basis by incorporating appropriate discharge limits and other requirements into an NPDES permit issued to the facility by the EPA. Perkins Decl. ¶ 5.

5. The subject matter of Plaintiff's FOIA requests generally related to the determination by EPA Region 1 under the Clean Water Act to impose an effluent limitation for total nitrogen on publicly owned treatment works operated by Dover, Exeter, and Newmarket. *Id.* \P 6; Compl. \P 11.

6. Prior to the submission of its 18 FOIA requests, the Coalition, through Plaintiff, had sent a 15-page letter dated May 4, 2012, to the EPA Administrator and the EPA Inspector General alleging "science misconduct" on the part of EPA Region 1 over the development of nutrient effluent limitations for sewage treatment plants discharging into the Great Bay Estuary. Compl. ¶ 2, 12.

7. The Coalition demanded that a review of the Great Bay water quality criteria compliance and permitting be withdrawn from EPA Region 1 and transferred to an independent panel of experts and that the Region's actions be investigated by the Office of Inspector General. *Id.* ¶ 12; Perkins Decl. ¶ 6 & Ex. A.

8. By letter dated September 27, 2012, Nancy Stoner, then Acting Assistant Administrator for the Office of Water, responded that there was no evidence that Region 1 had engaged in any scientific misconduct. Compl. ¶ 12; Perkins Decl. ¶ 6 & Ex. B.

9. In each of its 18 FOIA requests, Plaintiff set forth a statement and asked that the Region provide "all analyses of information from the Great Bay Estuary that shows this statement is incorrect." *See* Compl. ¶ 11 & Exs. 1-18.

Case 1:13-cv-00830-JEB Document 9 Filed 08/07/13 Page 5 of 27

10. The statements that Plaintiff asked the Region to produce records to disprove were drawn from several contexts, including (1) statements made in a letter dated July 13, 2012, from Plaintiff to Ellen Gilinsky, Senior Policy Advisor in EPA's Office of Water, entitled "Confirmation of Major Scientific Errors/Uncertainties Regarding Proposed TN reduction for Great Bay Estuary in Depositions of Mr. Philip Trowbridge and Dr. Fred Short"; (2) statements attributed to Mr. Trowbridge and Dr. Short in depositions in connection with a civil action then pending in New Hampshire state court; and (3) statements from EPA's fact sheets for the proposed permits. *See* Perkins Decl. ¶7; Compl. Ex. 37.

11. On October 22, 2012, the Region informed Plaintiff that all 18 FOIA requests were improper because they did not reasonably describe the records being sought as required by 40 C.F.R. 2.102(c). *See* Perkins Decl. ¶ 9; Compl. Ex. 37.

12. The Region advised that the requests would require it to "examine thousands of pages of records within the agency to ascertain whether any information in them can be construed as relevant to the statements in the request" and "further determine whether such materials amount to 'analyses of information from the Great Bay Estuary," and offered Plaintiff the opportunity to modify its requests. *See* Perkins Decl. ¶ 9; Compl. Ex. 37.

13. By letter dated November 6, 2012, Plaintiff referred to the issues raised in its May 4, 2012, letter to EPA Headquarters alleging science misconduct on the part of the Region and its supplemental correspondence to Ms. Gilinsky, and clarified the scope of its 18 requests as follows:

During EPA Headquarters' investigation into the science misconduct allegations submitted by the Coalition, the Region would have had to submit records showing that the specific allegations made by the Coalition were incorrect. Under this FOIA, we are looking for the documents that Region 1 would have had to have sent EPA Headquarters refuting the Coalitions specific scientific allegations. ... We are simply asking for the specific documents that Region 1 may have already

Case 1:13-cv-00830-JEB Document 9 Filed 08/07/13 Page 6 of 27

gathered and sent to EPA Headquarters during EPA Headquarters' investigation into the Coalition's allegations of science misconduct on specific issues identified in each of the individual FOIA requests.

Perkins Decl. ¶ 10; Compl. Ex. 38.

14. Following its receipt of Plaintiff's revised FOIA request, the Region notified Plaintiff that its subsequent clarification was sufficient to permit processing of Plaintiff's requests. Perkins Decl. ¶ 11; Compl. Ex. 38

15. Prior to Plaintiff's clarification, the Region 1 FOIA Officer initially forwarded the 18 FOIA requests to Dan Arsenault of the Office of Ecosystem Protection, the NPDES permit writer responsible for drafting the permits for Dover, Newmarket, and Exeter. Perkins Decl. ¶ 8.

16. Following Plaintiff's clarification of its 18 FOIA requests, the Region also provided a copy of Plaintiff's November 6, 2012, revised FOIA request to the Office of Ecosystem Protection. *Id.* ¶ 12.

17. As the program office within Region 1 responsible for NPDES permit issuance, the Office of Ecosystem Protection was the only office that interacted with Agency Headquarters and transmitted written information to Headquarters in order to respond substantively to Plaintiff's allegations of scientific misconduct. *Id.*

18. This exchange of information between Region 1 and Headquarters was limited to program management and, as such, the Region determined that the universe of custodians who potentially possessed responsive records was limited to managers within the Office of Ecosystem Protection. *Id.*

19. These managers included Stephen Perkins, then-Director of the Office of Ecosystem Protection, Carl Deloi, Chief, Wetlands and Information Branch, and Brian Pitt, Chief, Municipal Permits Section. *Id.*

Case 1:13-cv-00830-JEB Document 9 Filed 08/07/13 Page 7 of 27

20. Region 1 counsel instructed the relevant custodians to review their files and retrieve any documents that had been transmitted by Region 1 to Headquarters to respond to the Coalition's scientific misconduct allegations. *Id.*

21. In addition, two program staff members, Mr. Arsenault and David Pincumbe, both permit writers who were involved with the Agency's response to the Coalition's allegations, were also asked whether they had transmitted any documents to Headquarters in connection with the response. *Id.*

22. No other office or staff member would likely have possessed any responsive records. *Id.*

23. The relevant custodians searched for records in their email, electronic files, and paper files, and forwarded the results of their search to Mr. Bukhari, who then reviewed the records to determine their responsiveness to Plaintiff's revised FOIA request. *Id.* ¶¶ 13-14.

24. The Region also coordinated its response with EPA Headquarters, which had separately received numerous additional FOIA requests from Plaintiff relating to the same general subject matter. *Id.* ¶ 15.

25. In total, the Region located four records totaling 26 pages that were responsive to the Plaintiff's revised FOIA request. *Id.* \P 16.

26. The Region exercised its discretion to release portions of three records that contained deliberative material after it determined that there was no foreseeable harm in disclosing the material, but continued to withhold portions of one draft letter pursuant to Exemption 5. *Id.* ¶¶ 16, 18.

Case 1:13-cv-00830-JEB Document 9 Filed 08/07/13 Page 8 of 27

27. On November 30, 2012, EPA responded to Plaintiff's FOIA request by releasing four documents totaling 26 pages, which included three responsive records released in full and one draft letter withheld in part under Exemption 5. *Id.* ¶¶ 17-18.

28. The draft letter was prepared by Mr. Perkins and had been reviewed by other program managers and staff, including Mr. Pitt, Mr. Deloi, Mr. Pincumbe, and Mr. Bukhari, before transmission to EPA Headquarters. *Id.* ¶ 18 & Ex. C.

29. The draft letter contained recommended positions and language for consideration by EPA Headquarters in responding to Plaintiff's allegations of scientific error, and was intended by Region 1 staff as a starting point for Headquarters' deliberations prior to the completion of the EPA's September 27, 2012, final response letter. *Id.* ¶ 19 & Ex. C.

30. The withheld portions of the draft letter contain candid opinions and potential counterarguments for possible inclusion in the Agency's response to Plaintiff's allegations, the release of which would have a chilling effect on staff members' ability to engage in open and frank discussions in developing an Agency response. *Id.* ¶ 19 & Ex. C.

31. Where non-exempt information could be segregated from exempt information, EPA took care to segregate and disclose the non-exempt factual portions of the draft letter and portions that also appear with little substantive change in the Agency's final September 27, 2012, letter addressing the Coalition's scientific misconduct allegations. *Id.* ¶¶ 18, 20.

32. Based on Plaintiff's classification as a "commercial requester" under 40 C.F.R. 2.107(c)(i), EPA assessed Plaintiff 413.90 "for the time spent searching for records, reviewing the records for possible disclosure, and for the cost of each page of duplication." Declaration of Cristeen Schena ("Schena Decl.") ¶ 5.

Case 1:13-cv-00830-JEB Document 9 Filed 08/07/13 Page 9 of 27

33. In addition to 1.5 hours of total search time, the processing of Plaintiff's FOIA requests required a Region 1 attorney to expend 8.5 hours on reviewing the collected documents to determine their responsiveness to the FOIA requests (which necessarily entailed consultation with the program staff given the technical nature of the requests), determining whether relevant FOIA exemptions applied and discussing with program staff whether materials deemed deliberative should nonetheless be disclosed on a discretionary basis, summarizing his analysis in a memorandum, and coordinating the Region's response with EPA Headquarters. *Id.* ¶¶ 7-8.

Date: August 7, 2013

Respectfully submitted,

RONALD C. MACHEN JR., D.C. Bar #447889 United States Attorney for the District of Columbia

DANIEL F. VAN HORN, D.C. Bar #924092 Chief, Civil Division

By: <u>/s/ Michelle Lo</u> MICHELLE LO Assistant United States Attorney 555 4th Street, N.W. Washington, D.C. 20530 Tel: (202) 514-5134 Fax: (202) 514-8780 Michelle.Lo2@usdoj.gov

Of counsel: Scott Albright, Esq. Office of General Counsel U.S. Environmental Protection Agency

S. Exh. 25 Case 1:13-cv-00830-JEB Document 9 Filed 08/07/13 Page 10 of 27

UNITED STATES DISTRICT COURT FOR THE DISTRICT OF COLUMBIA

)
HALL & ASSOCIATES,)
)
Plaintiff,)
)
v.)
)
U.S. ENVIRONMENTAL PROTECTION)
AGENCY,)
)
Defendant.)
)

Civil Action No. 13-830 (JEB)

MEMORANDUM OF POINTS AND AUTHORITIES IN SUPPORT OF DEFENDANT'S MOTION FOR SUMMARY JUDGMENT

Plaintiff, Hall & Associates, has brought this action to challenge the response by the Defendant, the United States Environmental Protection Agency ("EPA" or "Agency"), to a multitude of requests under the Freedom of Information Act ("FOIA"), 5 U.S.C. § 552, as amended, that Plaintiff submitted on September 26, 2012. As of this filing, the EPA has satisfied all of its obligations with respect to the 18 FOIA requests that Plaintiff submitted to EPA's Region 1. In response to Plaintiff's wide-ranging requests, the scope of which Plaintiff clarified on November 6, 2012, EPA conducted a search reasonably designed to uncover responsive records, produced to Plaintiff all of the responsive, non-exempt Agency records subject to the FOIA to which it is entitled, and properly invoked FOIA Exemption 5 to withhold portions of a single draft letter to protect pre-decisional, deliberative communications. In addition, the fees that the EPA assessed in connection with its response to Plaintiff's 18 FOIA requests were reasonable and consistent with EPA regulations and the FOIA. As there are no material facts in dispute, EPA is entitled to summary judgment with respect to all claims that have been asserted in this action.

Case 1:13-cv-00830-JEB Document 9 Filed 08/07/13 Page 11 of 27

BACKGROUND

I. PLAINTIFF'S SUBMISSION OF 18 FOIA REQUESTS TO EPA REGION 1

By letters dated September 26, 2012, Plaintiff, a "regulatory consultant and/or special counsel to municipal and private entities regarding environmental matters," submitted 18 FOIA requests to EPA's Region 1, the Agency's regional office for the New England States. Compl. ¶¶ 9, 11 & Exs. 1-18; Declaration of Stephen Perkins ("Perkins Decl.") ¶ 2. Plaintiff alleges that it made the 18 FOIA requests on behalf of the Great Bay Municipal Coalition ("the Coalition"), an association of five New Hampshire cities, Dover, Exeter, Newmarket, Portsmouth, and Rochester, that discharge directly into the Great Bay Estuary or into its tributaries. Compl. ¶¶ 2, 11; Perkins Decl. Ex. A.

A. Background of the EPA's National Pollutant Discharge Elimination System Permit Program

The 18 FOIA requests sought records associated with EPA's proposed National Pollutant Discharge Elimination System ("NPDES") permits for Dover, Exeter, and Newmarket, New Hampshire. Perkins Decl. ¶ 5. The Clean Water Act, 33 U.S.C. § 1251, *et seq.*, is the primary federal statute focused on protecting the Nation's surface waters from pollution, and the NPDES permit program created under Section 402 of the Clean Water Act, 33 U.S.C. § 1342, is a centerpiece of this effort. Perkins Decl. ¶ 5. Unless authorized by an NPDES permit, point source discharges of pollutants to the surface waters of the United States are generally prohibited.¹ *Id.* The Clean Water Act's various requirements for limiting pollution are

¹ Section 502(14) of the Clean Water Act defines "point source" as "any discernible, confined and discrete conveyance, including but not limited to any pipe, ditch, channel, tunnel, conduit, well, discrete fissure, container, rolling stock, concentrated animal feeding operation, or vessel or other floating craft, from which pollutants are or may be discharged. This term does not include agricultural storm water discharges and return flows from irrigated agriculture." 33 U.S.C. § 1362.

Case 1:13-cv-00830-JEB Document 9 Filed 08/07/13 Page 12 of 27

implemented on a facility-specific basis by incorporating appropriate discharge limits and other requirements into an NPDES permit issued to the facility by the EPA. *Id.* EPA Region 1 administers the NPDES program and issues NPDES permits in New Hampshire. *Id.* The subject matter of Plaintiff's FOIA requests generally related to the Region's determination under the Clean Water Act to impose an effluent limitation for total nitrogen on publicly owned treatment works operated by Dover, Exeter, and Newmarket. *Id.* ¶ 6; Compl. ¶ 11. Plaintiff alleges that the municipalities that make up the Coalition are "adversely impacted by EPA's determination that they must achieve a transparency-based 0.3 mg/l total nitrogen instream requirement to allow eelgrass populations to recover." Compl. ¶ 2.

Prior to the submission of its 18 FOIA requests, the Coalition, through Plaintiff, had sent a 15-page letter dated May 4, 2012, to the EPA Administrator and the EPA Inspector General alleging "scientific misconduct" on the part of EPA Region 1 over the development of nutrient effluent limitations for sewage treatment plants discharging into the Great Bay Estuary. *Id.* ¶¶ 2, 12. The Coalition demanded that a review of the Great Bay water quality criteria compliance and permitting be withdrawn from EPA Region 1 and transferred to an independent panel of experts and that the Region's actions be investigated by the Office of Inspector General. *Id.* ¶ 12; Perkins Decl. ¶ 6 & Ex. A. By letter dated September 27, 2012, Nancy Stoner, then Acting Assistant Administrator for the Office of Water, responded that there was no evidence that Region 1 had engaged in any scientific misconduct. Compl. ¶ 12; Perkins Decl. ¶ 6 & Ex. B.

B. Plaintiff Clarifies the Scope of Its 18 FOIA Requests

In each of its 18 FOIA requests, Plaintiff set forth a statement and asked that the Region provide "all analyses of information from the Great Bay Estuary that shows this statement is incorrect." *See* Compl. ¶ 11 & Exs. 1-18. The statements that Plaintiff asked the Region to

Case 1:13-cv-00830-JEB Document 9 Filed 08/07/13 Page 13 of 27

produce records to disprove were drawn from several contexts, including (1) statements made in a letter dated July 13, 2012, from Plaintiff to Ellen Gilinsky, Senior Policy Advisor in EPA's Office of Water, entitled "Confirmation of Major Scientific Errors/Uncertainties Regarding Proposed TN reduction for Great Bay Estuary in Depositions of Mr. Philip Trowbridge and Dr. Fred Short"; (2) statements attributed to Mr. Trowbridge and Dr. Short in depositions in connection with a civil action then pending in New Hampshire state court; and (3) statements from EPA's fact sheets for the proposed permits. *See* Perkins Decl. ¶ 7; Compl. Ex. 37.

The Region consolidated Plaintiff's 18 FOIA requests given their shared link to the Coalition's allegations of scientific misconduct. *See* Perkins Decl. ¶ 8. On October 22, 2012, the Region informed Plaintiff that all 18 FOIA requests were improper because they did not reasonably describe the records being sought as required by 40 C.F.R. § 2.102(c). *See id.* ¶ 9; Compl. Ex. 37. The Region advised that the requests would require it to "examine thousands of pages of records within the agency to ascertain whether any information in them can be construed as relevant to the statements in the request" and "further determine whether such materials amount to 'analyses of information from the Great Bay Estuary," and offered Plaintiff the opportunity to modify its requests. *See* Perkins Decl. ¶ 9; Compl. Ex. 37. By letter dated November 6, 2012, Plaintiff referred to the issues raised in its May 4, 2012, letter to EPA Headquarters alleging science misconduct on the part of the Region and its supplemental correspondence to Ms. Gilinsky, and clarified the scope of its 18 requests as follows:

During EPA Headquarters' investigation into the science misconduct allegations submitted by the Coalition, the Region would have had to submit records showing that the specific allegations made by the Coalition were incorrect. Under this FOIA, we are looking for the documents that Region 1 would have had to have sent EPA Headquarters refuting the Coalitions specific scientific allegations. ... We are simply asking for the specific documents that Region 1 may have already gathered and sent to EPA Headquarters during EPA Headquarters' investigation

Case 1:13-cv-00830-JEB Document 9 Filed 08/07/13 Page 14 of 27

into the Coalition's allegations of science misconduct on specific issues identified in each of the individual FOIA requests.

Perkins Decl. ¶ 10; Compl. Ex. 38. Following its receipt of Plaintiff's revised FOIA request, the Region notified Plaintiff that its subsequent clarification was sufficient to permit processing of Plaintiff's requests. Perkins Decl. ¶ 11; Compl. Ex. 39.

II. EPA'S SEARCH FOR AND DISCLOSURE OF NON-EXEMPT RECORDS IN RESPONSE TO PLAINTIFF'S 18 FOIA REQUESTS, AS REVISED

A. Search of Office of Ecosystem Protection for Responsive Records and Partial Withholding of Draft Letter Under Exemption 5

Initially, the Region 1 FOIA Officer forwarded the 18 FOIA requests to Dan Arsenault of the Office of Ecosystem Protection, the NPDES permit writer responsible for drafting the permits for Dover, Newmarket, and Exeter. Perkins Decl. ¶ 8. Upon his review of the 18 FOIA requests, Mr. Arsenault forwarded them to Samir Bukhari, Region 1 counsel, for further review. *Id.* Following Plaintiff's clarification of its 18 FOIA requests, the Region also provided a copy of Plaintiff's November 6, 2012, revised FOIA request to the Office of Ecosystem Protection. Id. ¶ 12. As the program office within Region 1 responsible for NPDES permit issuance, the Office of Ecosystem Protection was the only office that interacted with Agency Headquarters and transmitted written information to Headquarters in order to respond substantively to Plaintiff's allegations of scientific misconduct. Id. This exchange of information between Region 1 and Headquarters was limited to program management and, as such, the Region determined that the universe of custodians who potentially possessed responsive records was limited to managers within the Office of Ecosystem Protection. Id. These managers included Stephen Perkins, then-Director of the Office of Ecosystem Protection, Carl Deloi, Chief, Wetlands and Information Branch, and Brian Pitt, Chief, Municipal Permits Section. Id.

Case 1:13-cv-00830-JEB Document 9 Filed 08/07/13 Page 15 of 27

Region 1 counsel instructed the relevant custodians to review their files and retrieve any documents that had been transmitted by Region 1 to Headquarters to respond to the Coalition's scientific misconduct allegations. *Id.* In addition, two program staff members, Mr. Arsenault and David Pincumbe, both permit writers who were involved with the Agency's response to the Coalition's allegations, were also asked whether they had transmitted any documents to Headquarters in connection with the response. *Id.* The Region determined that no other office or staff member would likely have possessed any responsive records. *Id.*

The relevant custodians searched for records in their email, electronic files, and paper files, and forwarded the results of their search to Mr. Bukhari, who then reviewed the records to determine their responsiveness to Plaintiff's revised FOIA request. *Id.* ¶¶ 13-14. The Region also coordinated its response with EPA Headquarters, which had separately received numerous additional FOIA requests from Plaintiff relating to the same general subject matter. *Id.* ¶ 15; *see also Hall & Assocs. v. U.S. Environmental Protection Agency*, No. 13-823-RLW (D.D.C. filed June 3, 2012).

B. Release of Responsive Records and Assessment of Fees

In total, the Region located four records totaling 26 pages that were responsive to the Plaintiff's revised FOIA request. Perkins Decl. ¶ 16. Although the Region exercised its discretion to release portions of three records that contained deliberative material after it determined that there was no foreseeable harm in disclosing the material, it continued to withhold portions of one draft letter. *Id.* ¶¶ 16, 18 & Ex. C. On November 30, 2012, EPA responded to Plaintiff's FOIA request by releasing in full three responsive records and withholding in part one draft letter under Exemption 5. *Id.* ¶¶ 17-18. Based on Plaintiff's classification as a "commercial requester" under 40 C.F.R. § 2.107(c)(i), EPA assessed Plaintiff

Case 1:13-cv-00830-JEB Document 9 Filed 08/07/13 Page 16 of 27

\$413.90 "for the time spent searching for records, reviewing the records for possible disclosure, and for the cost of each page of duplication." Declaration of Cristeen Schena ("Schena Decl.") ¶ 5. Specifically, in addition to 1.5 hours of total search time, the processing of Plaintiff's FOIA requests required a Region 1 attorney to expend 8.5 hours on reviewing the collected documents to determine their responsiveness to the FOIA requests (which necessarily entailed consultation with the program staff given the technical nature of the requests), determining whether relevant FOIA exemptions applied and discussing with program staff whether materials deemed deliberative should nonetheless be disclosed on a discretionary basis, summarizing his analysis in a memorandum, and coordinating the Region's response with EPA Headquarters. Id. ¶¶ 7-8.

Thereafter, Plaintiff appealed the EPA's response and challenged the amount of fees assessed as unreasonable, but was unsuccessful. Plaintiff subsequently filed this action.

LEGAL STANDARD

Summary judgment is appropriate when the pleadings and evidence "show that there is no genuine issue as to any material fact and that the moving party is entitled to judgment as a matter of law." Fed. R. Civ. P. 56(c); *Anderson v. Liberty Lobby, Inc.*, 477 U.S. 242, 247 (1986); *Celotex Corp. v. Catrett*, 477 U.S. 317, 322 (1986); *Tao v. Freeh*, 27 F.3d 635, 638 (D.C. Cir. 1994). The party seeking summary judgment must demonstrate the absence of a genuine issue of material fact. *See Celotex*, 477 U.S. at 248. A genuine issue of material fact is one that "might affect the outcome of the suit under the governing law." *Anderson*, 477 U.S. at 248. Once the moving party has met its burden, the nonmoving party "may not rest upon the mere allegations or denials of his pleading, but . . . must set forth specific facts showing that there is a genuine issue for trial." *Id.*

Case 1:13-cv-00830-JEB Document 9 Filed 08/07/13 Page 17 of 27

The "vast majority" of FOIA cases are decided on motions for summary judgment. See Brayton v. Office of U.S. Trade Rep., 641 F.3d 521, 527 (D.C. Cir. 2011); Media Research Ctr. v. U.S. Dep't of Justice, 818 F. Supp. 2d 131, 136 (D.D.C. 2011) ("FOIA cases typically and appropriately are decided on motions for summary judgment."); Citizens for Responsibility & Ethics in Washington v. U.S. Dep't of Labor, 478 F. Supp. 2d 77, 80 (D.D.C. 2007) ("CREW"). An agency may be entitled to summary judgment in a FOIA case if it demonstrates that no material facts are in dispute, it has conducted an adequate search for responsive records and each responsive record that it has located either has been produced to the plaintiff or is exempt from disclosure. See Weisberg v. Dep't of Justice, 627 F.2d 365, 368 (D.C. Cir. 1980). To meet its burden, a defendant may rely on reasonably detailed and non-conclusory declarations. See McGehee v. C.I.A., 697 F.2d 1095, 1102 (D.C. Cir. 1983); Vaughn v. Rosen, 484 F.2d 820 (D.C. Cir. 1973), cert. denied, 415 U.S. 977 (1974); Media Research Ctr., 818 F. Supp. 2d at 137. "[T]he Court may award summary judgment solely on the basis of information provided by the department or agency in declarations when the declarations describe 'the documents and the justifications for nondisclosure with reasonably specific detail, demonstrate that the information withheld logically falls within the claimed exemption, and are not controverted by either contrary evidence in the record nor by evidence of agency bad faith." CREW, 478 F. Supp. 2d at 80 (quoting Military Audit Project v. Casey, 656 F.2d 724, 738 (D.C. Cir. 1981)). "[A]n agency's justification for invoking a FOIA exemption is sufficient if it appears 'logical' or 'plausible.'" Media Research Ctr., 818 F. Supp. 2d at 137 (quoting Larson v. Dep't of State, 565 F.3d 857, 862 (D.C. Cir. 2009)).

In support of this motion, the EPA has submitted the Declaration of Stephen Perkins, then Director of the Office of Ecosystem Protection, and the Declaration of Cristeen Schena, Regional

Case 1:13-cv-00830-JEB Document 9 Filed 08/07/13 Page 18 of 27

Freedom of Information Act Office for Region 1, to explain and justify the Agency's response to Plaintiff's 18 FOIA requests.

ARGUMENT

I. EPA IS ENTITLED TO SUMMARY JUDGMENT BECAUSE ITS SEARCH WAS REASONABLY CALCULATED TO UNCOVER RESPONSIVE RECORDS AND IT PROPERLY APPLIED EXEMPTION 5 TO REDACT A DRAFT LETTER

The FOIA requires that a federal agency release all agency records responsive to a properly submitted request unless such records are protected from disclosure by one or more of the Act's nine exemptions. 5 U.S.C. § 552(b); *U.S. Dep't of Justice v. Tax Analysts*, 492 U.S. 136, 150-51 (1989). Once the court determines that an agency has released all non-exempt material, it has no further judicial function to perform under the FOIA and the FOIA claim is moot. *Perry v. Block*, 684 F.2d 121, 125 (D.C. Cir. 1982); *Muhammad v. U.S. Customs & Border Prot.*, 559 F. Supp. 2d 5, 7-8 (D.D.C. 2008). As demonstrated below, the EPA conducted a comprehensive search for Agency records responsive to Plaintiff's 18 FOIA requests, as revised on November 6, 2012, and properly invoked FOIA Exemption 5 to withhold in part one draft letter.

A. The EPA's Search Was Reasonably Calculated to Uncover Records Responsive to Plaintiff's FOIA Request

Under the FOIA, an agency must undertake a search that is "reasonably calculated to uncover all relevant documents." *Weisberg v. Dep't of Justice*, 705 F.2d 1344, 1351 (D.C. Cir. 1983). If it conducts such a search, an agency's search for records is adequate. *See Valencia-Lucena v. U.S. Coast Guard*, 180 F.3d 321, 325 (D.C. Cir. 1999); *Oglesby v. Dep't of the Army*, 920 F.2d 57, 68 (D.C. Cir. 1990) ("[T]he agency must show that it made a good faith effort to conduct a search for the requested records, using methods which can be reasonably expected to produce the information requested."). A search is not inadequate merely because it failed to

Case 1:13-cv-00830-JEB Document 9 Filed 08/07/13 Page 19 of 27

"uncover[] every document extant." SafeCard Servs., Inc. v. S.E.C., 926 F.2d 1197, 1201 (D.C. Cir. 1991); see Judicial Watch v. Rossotti, 285 F. Supp. 2d 17, 26 (D.D.C. 2003) (explaining that "[p]erfection is not the standard by which the reasonableness of a FOIA search is measured"). Rather, a search is inadequate only if the agency fails to "show, with reasonable detail, that the search method . . . was reasonably calculated to uncover all relevant documents." Oglesby, 920 F.2d at 68. An adequate search is determined on a case-by-case basis. Davis v. Dep't of Justice, 460 F.3d 92, 103 (D.C. Cir. 2006) ("[T]he adequacy of an agency's search is measured by a standard of reasonableness, and is dependent upon the circumstances of the case." (internal quotation marks and citation omitted)). "Once the agency has shown that its search was reasonable, the burden shifts to [plaintiff] to rebut [defendant's] evidence by a showing that the search was not conducted in good faith." Moore v. F.B.I., 883 F. Supp. 2d 155, 162 (D.D.C. 2012). Hypothetical assertions are insufficient to raise a material question of fact with respect to the adequacy of an agency's search. Oglesby, 920 F.2d at 67 n.13. "Agency affidavits enjoy a presumption of good faith that withstands purely speculative claims about the existence and discoverability of other documents." Chamberlain v. U.S. Dep't of Justice, 957 F. Supp. 292, 294 (D.D.C. 1997), aff'd, 124 F.3d 1309 (D.C. Cir. 1997).

Here, as Mr. Perkins's declaration establishes, the EPA's search was reasonably calculated to uncover all Agency records responsive to Plaintiff's 18 requests. As Plaintiff clarified through its November 6, 2012, revised FOIA request, Plaintiff was seeking a very specific set of records, specifically "the documents that Region 1 would have had to have sent EPA Headquarters refuting the Coalitions specific scientific allegations" and "the specific documents that Region 1 may have already gathered and sent to EPA Headquarters during EPA Headquarters' investigation into the Coalition's allegations of science misconduct on specific

Case 1:13-cv-00830-JEB Document 9 Filed 08/07/13 Page 20 of 27

issues identified in each of the individual FOIA requests." Perkins Decl. ¶ 10; Compl. Ex. 38. In light of this clarification, it was entirely logical for Region 1 to task the Office of Ecosystem Protection to search for responsive records because not only was the Office of Ecosystem Protection responsible for NPDES permit issuance, but it was also the only office that interacted with Agency Headquarters and transmitted written information to Headquarters in order to respond substantively to Plaintiff's allegations of scientific misconduct. Perkins Decl. ¶ 12. Furthermore, the Region identified all of the program staff who had involvement with the Agency's response to Plaintiff's allegations, including three managers, Mr. Perkins, Mr. Deloi, and Mr. Pitt, and two permit writers, Mr. Arsenault and Mr. Pincumbe, and directed them to conduct a search of their paper and electronic files for any documents that had been transmitted to Headquarters for purposes of responding to the Coalition's scientific misconduct allegations, or affirm that they had no such files. Id. ¶ 12-13. See Citizens for Responsibility & Ethics in Washington v. U.S. Dep't of Justice, 822 F. Supp. 2d 12, 19 (D.D.C. 2011) (finding that agency took steps reasonably calculated to uncover all relevant documents where "the search was directed at the people and offices most likely to have responsive information").

As Mr. Perkins attested, the program management "was still intimately familiar with what the universe of transmitted documents comprised and was able to directly retrieve these documents" given the importance of this matter, the sensitive nature of the Coalition's allegations of scientific misconduct, and proximity in time between the submission of the 18 FOIA requests on September 26, 2012, and the transmission of documents from the Office of Ecosystem Protection to EPA Headquarters between May 4, 2012, and September 27, 2012. Perkins Decl. ¶ 12. *See Roman v. Dep't of Air Force*, No. 12-1381 (EGS), 2013 WL 3388393, at *7 (D.D.C. July 9, 2013) (concluding that it was reasonable for an agency to take a general

Case 1:13-cv-00830-JEB Document 9 Filed 08/07/13 Page 21 of 27

approach to its search where agency tasked staff member who was familiar with all aspects of a government research program to search for records in response to plaintiff's claim that more than one research facility existed); *Anderson v. U.S. Dep't of State*, 661 F. Supp. 2d 6, 11 (D.D.C. 2009) (finding that "[m]anually searching the retired records without using specific search terms could reasonably be expected to produce the requested information given the limited scope of the request and the fact that those conducting the search were familiar with the request" and holding that agency's description of its search was therefore sufficient).

The foregoing establishes that the Agency's search was designed to capture the specific set of records -- that is, documents transmitted from Region 1 to EPA Headquarters in order to respond to the Coalition's allegations -- sought by the Plaintiff. Accordingly, because the Agency searched for and produced the very records that were expressly requested in Plaintiff's revised FOIA request, the Court should find that the EPA conducted a thorough search reasonably calculated to uncover records responsive to Plaintiff's 18 FOIA requests.

B. EPA Properly Invoked Exemption 5 to Withhold Predecisional Deliberations in A Single Draft Letter

FOIA Exemption 5 protects from disclosure "inter-agency or intra-agency memorandums or letters which would not be available by law to a party . . . in litigation with the agency." 5 U.S.C. § 552(b)(5). The exemption protects records that ordinarily would be privileged in the civil discovery context, and thus encompasses the deliberative process privilege, the attorney-client privilege, and the attorney work product doctrine. *See Nat'l Labor Relations Bd. v. Sears, Roebuck & Co.*, 421 U.S. 132, 148-49 (1975); *Martin v. Office of Special Counsel, Merit Sys. Prot. Bd.*, 819 F.2d 1181, 1184-87 (D.C. Cir. 1987). As explained below, the EPA withheld one record in part pursuant to the deliberative process privilege.

Case 1:13-cv-00830-JEB Document 9 Filed 08/07/13 Page 22 of 27

To qualify for protection under the deliberative process privilege, a record must be "both predecisional and deliberative." Mapother v. Dep't of Justice, 3 F.3d 1533, 1537 (D.C. Cir. 1993). A document is pre-decisional if "it was generated before the adoption of an agency policy," and deliberative if "it reflects the give-and-take of the consultative process." Coastal States Gas Corp. v. Dep't of Energy, 617 F.2d 854, 866 (D.C. Cir. 1980). The purpose of the deliberative process privilege is to "prevent injury to the quality of agency decisions." Sears, The privilege applies to documents "reflecting advisory opinions, 421 U.S. at 151. recommendations and deliberations comprising part of a process by which governmental decisions and policies are formulated." Id. at 150; Coastal States, 617 F.2d at 866 (deliberative process privilege protects documents "which would inaccurately reflect or prematurely disclose the views of the agency"). The privilege "ensur[es] that persons in an advisory role would be able to express their opinions freely to agency decision-makers without fear of publicity. ... Such consultations are an integral part of its deliberative process; to conduct this process in public view would inhibit frank discussion of policy matters and likely impair the quality of decisions." McKinley v. Bd. of Governors of Fed. Reserve Sys., 647 F.3d 331, 339-40 (D.C. Cir. 2011) (quoting Ryan v. Dep't of Justice, 617 F.2d 781, 789-90 (D.C. Cir. 1980)); Tax Analysts v. IRS, 117 F.3d 607, 617 (D.C. Cir. 1997) (noting that the privilege "reflect[s] the legislative judgment that the quality of administrative decision-making would be seriously undermined if agencies were forced to 'operate in a fishbowl' because the full and frank exchange of ideas on legal or policy matters would be impossible").

The deliberative process privilege also protects factual materials that are closely intertwined with opinions, recommendations, and deliberations. *Ancient Coin Collectors Guild v. U.S. Dep't of State*, 641 F.3d 504, 513 (D.C. Cir. 2011) ("[T]he legitimacy of withholding

S. Exh. 25 Case 1:13-cv-00830-JEB Document 9 Filed 08/07/13 Page 23 of 27

does not turn on whether the material is purely factual in nature or whether it is already in the public domain, but rather on whether the selection or organization of facts is part of an agency's deliberative process."); *Mapother*, 3 F.3d at 1538-39. Whether a document is pre-decisional does not depend on the agency's ability to identify a specific decision for which the document was prepared. *Sears*, 421 U.S. at 151 n.18. Rather, the deliberative process privilege applies as long as the document is generated as part of a continuing process of agency decision-making.

Here, Region 1 applied the Exemption 5 deliberative process privilege to redact portions of a draft letter prepared by Mr. Perkins that had also been reviewed by other program managers and staff, including Mr. Pitt, Mr. Deloi, Mr. Pincumbe, and Mr. Bukhari, before transmission to EPA Headquarters. Perkins Decl. ¶ 18 & Ex. C. As Mr. Perkins described, the draft letter contained recommended positions and language for consideration by EPA Headquarters in responding to Plaintiff's allegations of scientific error, and was intended by Region 1 staff as a starting point for Headquarters' deliberations prior to the completion of the EPA's September 27, 2012, final response letter. Id. ¶ 19 & Ex. C. The withheld portions of the draft letter contain candid opinions and potential counterarguments for possible inclusion in the Agency's response to Plaintiff's allegations, the release of which would have a chilling effect on staff members' ability to engage in open and frank discussions in developing an Agency response. Id. Because the withheld information did not represent an official Agency decision and instead reflected issues that were still in development, the EPA's partial withholding of the draft letter was proper. See Elec. Privacy Info. Ctr. v. U.S. Dep't of Homeland Sec., No. 10-1992 (RCL), 2013 WL 829483, at *12 (D.D.C. Mar. 7, 2013) (holding that a document containing draft language regarding a suggested response letter to plaintiff, as well as other draft letters, were properly withheld pursuant to the deliberative process privilege); Gold Anti-Trust Action Comm., Inc. v.

S. Exh. 25 Case 1:13-cv-00830-JEB Document 9 Filed 08/07/13 Page 24 of 27

Bd. of Governors of Fed. Reserve Sys., 762 F. Supp. 2d 123, 138 (D.D.C. 2011) ("With respect to the final letters, which have already been provided to plaintiff, the Court agrees that disclosure of the draft letters would reveal the predecisional, deliberative process of the agency in formulating the content of the final letters."); *Sierra Club v. U.S. Dep't of Interior*, 384 F. Supp. 2d 1, 19-20 (D.D.C. 2004) ("The Court agrees that these draft letters are privileged under Exemption 5 because they constitute recommendations from staff as to how agency officials might handle congressional inquiries. They clearly were subject to review and revision by the final sender."). Thus, the Court should find that the EPA properly invoked Exemption 5 to withhold in part the draft letter prepared by Region 1 staff.

C. EPA Complied With FOIA's Segregability Requirement

Under the FOIA, if a record contains information exempt from disclosure, any "reasonably segregable," non-exempt information must be disclosed after redaction of the exempt information. 5 U.S.C. § 552(b). Non-exempt portions of records need not be disclosed if they are "inextricably intertwined with exempt portions." *Mead Data Cent., Inc. v. Dep't of the Air Force*, 566 F.2d 242, 260 (D.C. Cir. 1977). To establish that all reasonably segregable, non-exempt information has been disclosed, an agency need only show "with 'reasonable specificity'" that the information it has withheld cannot be further segregated. *Armstrong v. Executive Office of the President*, 97 F.3d 575, 578-79 (D.C. Cir. 1996); *Canning v. Dep't of Justice*, 567 F. Supp. 2d 104, 110 (D.D.C. 2008). To begin with, although certain portions of three responsive documents were exempt from disclosure pursuant to Exemption 5, the Region nonetheless determined that it would make discretionary releases where the disclosure would not result in any foreseeable harm. Perkins Decl. ¶ 16. With respect to the one draft letter for which the Region continued to assert Exemption 5, where non-exempt information could be segregated

Case 1:13-cv-00830-JEB Document 9 Filed 08/07/13 Page 25 of 27

from exempt information, EPA took care to segregate and disclose the non-exempt factual portions of the draft letter and portions that also appear with little substantive change in the Agency's final September 27, 2012, letter addressing the Coalition's scientific misconduct allegations. *Id.* ¶¶ 18, 20. EPA has established, with reasonable specificity, that this responsive draft letter was redacted in part after a determination that there were no further segregable portions of the draft letter that could be released without revealing facts that would expose Agency deliberations. *Id.*

Therefore, the Court should find that EPA has properly complied with its duty to segregate exempt from non-exempt information in the draft letter.

II. EPA'S ASSESSMENT OF SEARCH, REVIEW, AND DUPLICATION FEES WAS REASONABLE

Finally, the Plaintiff objects to the requested fees on the grounds the requested amount is unreasonable. The EPA's request for \$413.90 in payment of search, review, and duplication fees was based on the following rates applicable to commercial requesters: (1) \$61.50, for search time for two manager level employees (1.5 hours at \$41 per hour); (2) \$348.50, for review time for one manager level employee (8.5 hours at \$41 per hour); and (3) \$3.90 for duplication (26 pages of hardcopies charged at \$0.15 per page). Schena Decl. ¶ 5. Plaintiff does not contest its designation as a commercial requester or dispute that the hourly rates are consistent with EPA regulations. *See* 40 C.F.R. § 2.107(c)(i)-(ii). Plaintiff also does not challenge the 1.5 hours of search time or the duplication charges, but alleges that "[t]he fact the Region is claiming that reviewing eighteen pages took 8.5 hours is inappropriate."² See Compl. ¶ 30.

² Although Plaintiff is apparently under the impression that the Region needed to review only 18 of the 26 pages that were produced because "one document was from a third-party document which required no review by the Region for deliberative, pre-decisional material," *see* Compl. Ex. 42, all 26 pages of responsive records were reviewed to determine whether any relevant FOIA exemption applied, not just Exemption 5. *See* Schena Decl. ¶ 7.

Case 1:13-cv-00830-JEB Document 9 Filed 08/07/13 Page 26 of 27

As Ms. Schena explained, however, the processing of Plaintiff's FOIA requests required a Region 1 attorney to expend 8.5 hours on reviewing the collected documents to determine their responsiveness to the FOIA requests (which necessarily entailed consultation with the program staff given the technical nature of the requests), determining whether relevant FOIA exemptions applied to the 26 pages of responsive records and conferring with program staff, through multiple rounds of discussion, as to whether materials deemed deliberative should nonetheless be disclosed on a discretionary basis, summarizing his analysis in a memorandum, and coordinating the Region's response with EPA headquarters. Schena Decl. ¶ 7. Accordingly, the Plaintiff's "bare allegations" that the EPA's fee assessment is unreasonable is insufficient to create a genuine issue of material fact sufficient to avoid summary judgment on this issue. *See Rosenberg v. U.S. Dep't of Immigration & Customs Enforcement*, No. 12-452 (CKK), 2013 WL 3803899, at *9-*10 (D.D.C. July 23, 2013) (citing *Nat'l Treas. Employees Union v. Griffin*, 811 F.2d 644, 650 (D.C. Cir. 1987)).

CONCLUSION

For the reasons set forth above, the EPA respectfully requests that the Court grant summary judgment in its favor as to all claims in this case.

Date: August 7, 2013

Respectfully submitted,

RONALD C. MACHEN JR., D.C. Bar #447889 United States Attorney for the District of Columbia

DANIEL F. VAN HORN, D.C. Bar #924092 Chief, Civil Division

By: <u>/s/ Michelle Lo</u> MICHELLE LO Assistant United States Attorney 555 4th Street, N.W. Washington, D.C. 20530

Case 1:13-cv-00830-JEB Document 9 Filed 08/07/13 Page 27 of 27

Tel: (202) 514-5134 Fax: (202) 514-8780 Michelle.Lo2@usdoj.gov

Of counsel: Scott Albright, Esq. Office of General Counsel U.S. Environmental Protection Agency

Supplemental Exhibit 26



UNITED STATES ENVIRONMENTAL PROTECTION AGENCY Region I – New England 5 Post Office Square, Suite 100 Boston, MA 02109-3912

VIA U.S. MAIL AND FOIA ONLINE

September 11, 2013

Mr. John C. Hall Hall & Associates 1620 I Street, NW, Suite 701 Washington, DC 20006-4033

RE: Freedom of Information Act Request No. EPA-HQ-2013-000723

Dear Mr. Hall:

This is in response to your Freedom of Information Act ("FOIA") request of October 22, 2012, originally submitted to EPA Headquarters. On December 2012, you administratively appealed EPA Headquarters' response to this request. On February 15, 2013, EPA's Office of General Counsel advised as part of its appeal determination that responsive documents may be located in EPA Region 1 offices, and referred the request to Region 1 for a direct response.

As background, on May 4, 2012, Hall & Associates sent a letter to EPA Administrator Lisa Jackson and EPA Inspector General Arthur Elkins alleging scientific misconduct by Region 1 over the development of nutrient effluent limitations for sewage treatment plants discharging into the Great Bay Estuary. On September 27, 2012, EPA Headquarters sent Hall & Associates a response to this letter stating that there was no evidence Region 1 had engaged in any such scientific misconduct. In your FOIA request, you state:

"The following statements were made by Nancy Stoner in the September 27, 2012 letter:

The [peer] reviewers had access to all comments provided to NH DES during the public comment period described above, including those of the affected municipalities.

Please provide us with (1) a copy of all materials (other than the 2009 Criteria document) provided to the peer reviewers and (2) any records indicating whether the peer reviewers were allowed to review comments developed by the Coalition, or its representatives, after the 'public comments period' for the 2009 Criteria document, when it was learned that a peer review was ongoing."

New Hampshire Department of Environmental Services ("NHDES") conducted a water quality analysis for the Great Bay Estuary to support development of numeric nutrient criteria and published it in 2009 as the "*Numeric Nutrient Criteria for the Great Bay Estuary*." The 2009 Criteria document was subject to a public comment period, which closed on March 20, 2009. Later that year, on December 15, 2009, NHDES requested peer review of the 2009 Criteria document through EPA's Nutrient Scientific Technical Exchange Partnership and Support ("N-STEPS") program. In April 2010, two experts in the discipline of estuarine science, Drs. Walter Boynton and Robert W. Howarth, initiated their peer review process. The reviewers received for their consideration the 2009 Criteria document as well as all comments received during the public comment period on the 2009 Criteria document, including comments from the Coalition, and NHDES's response to comments, among other information. Drs. Boynton and Howarth issued their final peer review reports on May 29, 2010 and June 2, 2010, respectively. EPA Region 1 transmitted the final peer review reports to NHDES on June 29, 2010.

The Coalition, or its representatives, developed several sets of additional comments on the 2009 Criteria document after the March 20, 2009 close of the public comment period (referred to as "the subsequent Coalition comments"). On May 12, 2010, the Coalition transmitted comments to NHDES and EPA, entitled "Assessment of Appropriate Peer Review Charge Questions Numeric Nutrient Criteria for the Great Bay Estuary, New Hampshire." On June 7, 2010, the Coalition submitted their May 12, 2010, comments as well as a final report from EPA's Scientific Advisory Board directly to Drs. Boynton and Howarth.¹ EPA shortly thereafter decided that these and any further comments would not be allowed within the authorized scope of Drs. Boynton and Howarth's peer review.

In response to the above-mentioned FOIA request, the FOIA administrative appeal and the subsequent referral from EPA's Office of General Counsel, EPA Region 1 has searched for: (1) materials provided by NHDES and N-STEPS to Drs. Boynton and Howarth as a part of their peer review; and (2) documents indicating whether Drs. Boynton and Howarth "were allowed" by EPA to review any subsequent Coalition comments as part of their peer review.

Following a new search, the Region is releasing, in full, all documents collected as a result of the search that are responsive to both parts of your request, as detailed above. This letter and release of documents represents EPA's final response to the above-mentioned FOIA request.

You may appeal EPA's decision to the National Freedom of Information Officer, U.S. EPA, FOIA and Privacy Branch, 1200 Pennsylvania Avenue, N.W. (2822T), Washington, DC 20460 (U.S. Postal Service Only), FAX: (202) 566-2147, E-mail: hq.foia@epa.gov. Only items mailed through the United States Postal Service may be delivered to 1200 Pennsylvania Avenue, NW. If you are submitting your appeal via hand delivery, courier service, or overnight delivery, you must address your correspondence to 1301 Constitution Avenue, N.W., Room 6416J, Washington, DC 20001. Your appeal must be made in writing, and it must be submitted no later than 30 calendar days from the date of this letter. The Agency will not consider appeals received after the 30 calendar day limit. The appeal

¹ Hall & Associates and HydroQual Inc., on behalf of the Coalition, subsequently developed comments on the 2009 Criteria document, dated June 30, 2010.

letter should include the tracking number listed above. For quickest possible handling, the appeal letter and its envelope should be marked "Freedom of Information Act Appeal."

1

Please contact Samir Bukhari at (617) 918-1095, if you have any questions.

Sincerely,

an hine 1. Ken Moraff, Acting Director for Office of Ecosystem Protection

cc:

Cristeen L. Schena, R1 FOIA Officer

Supplemental Exhibit 27



RE: Follow up Paul, Michael to:

Toby Stover 01/22/2013 01:50 PM Hide Details From: "Paul, Michael" <Michael.Paul@tetratech.com>

To: Toby Stover/R1/USEPA/US@EPA

1 Attachment

image001.gif

No problem. Let me know if you need/want anything else.

MP

From: Stover.Toby@epamail.epa.gov [mailto:Stover.Toby@epamail.epa.gov] Sent: Tuesday, January 22, 2013 1:48 PM To: Paul, Michael Subject: Re: Follow up

Thanks again

Toby Stover Water Quality Branch US EPA Region 1 5 Post Office Square, Suite 100 (OEP06-2) Boston, MA 02109-3912 Tel: 617-918-1604 Fax: 617-918-0604 Email: stover.toby@epa.gov

"Paul, Michael" ---01/22/2013 01:42:26 PM---Toby - Attached are two email threads re: lawyers request of the reviewers and EPA responses on how

file://C:\Users\tstover\AppData\Local\Temp\notes8F14D0\~web2524.htm

8/13/2013

From: "Paul, Michael" <<u>Michael.Paul@tetratech.com</u>> To: Toby Stover/R1/USEPA/US@EPA Date: 01/22/2013 01:42 PM Subject: Follow up

Toby -

Attached are two email threads re: lawyers request of the reviewers and EPA responses on how to address them.

Thanks

MP

Michael J. Paul, Ph.D. | Senior Scientist - Center for Ecological Sciences Direct: 919.485.2073 | Main: 919.485.8278 | Fax: 919.485.8280 Michael.paul@tetratech.com

Tetra Tech | Complex World, Clear Solutions P.O. Box 14409 | 1 Park Drive, Suite 200, Research Triangle Park, NC 27709 | www.ttwater.com

PLEASE NOTE: This message, including any attachments, may include privileged, confidential and/or inside information. Any distribution or use of this communication by anyone other than the intended recipient is strictly prohibited and may be unlawful. If you are not the intended recipient, please notify the sender by replying to this message and then delete it from your system.

----- 0000+ on Thu, 10 Jun 2010 13:10:28 <<u>howarth@cornell.edu</u>> Message from Robert Warren Howarth -----> Walter Boynton ,<<u>Michael.Paul@tetratech.com</u>> "Paul, Michael" <<u>boynton@umces.edu</u>:To

RE: Great Bay Peer Review Subject

It's a little sad to see it coming from the City of Portsmouth. I worked for the City back in 1971, as their head swimming instructor and coach. Back then, it was a fairly run down and poor city. Now, it is a haven for very wealthy people who enjoy the NH seacoast and lack of income tax, while commuting to Boston for work. They can probably afford to pay to clean up their discharge

Bob

From: Paul, Michael [Michael.Paul@tetratech.com] Sent: Thursday, June 10, 2010 08:45 To: Robert Warren Howarth; Walter Boynton Subject: RE: Great Bay Peer Review

A11 -

By the way, thanks for doing such a sound review. You know you are doing something meaningful when you get emails from people at firms with lots of last names in it. Clearly there are dischargers in NH that are concerned with what nutrient criteria mean for their operations. John Hall is a national attorney (Hall and Associates) who has been challenging limits on nutrients on behalf of dischargers nationwide. I am not surprised he has surfaced in one of the first estuarine battlefields. Again, you know its important work when the lawyers get involved. I am sure both of you are familiar with that ... sadly.

file://C:\Users\tstover\AppData\Local\Temp\notes8F14D0\~web2524.htm

Thanks again for your time and effort.

Mike

----Original Message-----From: Robert Warren Howarth [mailto:howarth@cornell.edu] Sent: Thursday, June 10, 2010 8:12 AM To: Paul, Michael; Walter Boynton Subject: RE: Great Bay Peer Review

OK, thanks,

Bob

Robert W. Howarth, Ph.D. David R. Atkinson Professor of Ecology and Environmental Biology, Cornell University

Telephone: 1-607-255-6175 E.mail: <u>howarth@cornell.edu</u> web: <u>http://www.eeb.cornell.edu/howarth/</u>

From: Paul, Michael [Michael.Paul@tetratech.com] Sent: Wednesday, June 09, 2010 22:20 To: Walter Boynton; Robert Warren Howarth Subject: RE: Great Bay Peer Review

Bob and Walt -

This from the branch chief at EPA/OST:

"We had N-Steps experts review the information that was provided to us by the State and will not be opening the review up for any more information. If the State wants to take into account the new information, that is their prerogative. The State could potentially ask us to have N-Steps do another expert review with this new information, but we would have to determine if we have the resources to conduct this additional review for the State at this time."

Mike

-----Original Message-----From: Walter Boynton [mailto:boynton@umces.edu] Sent: Wednesday, June 09, 2010 6:17 PM To: Robert Warren Howarth Cc: Paul, Michael; <u>boynton@umces.edu</u> Subject: Re: Great Bay Peer Review

Mike,

OK Saw the e-mails and will do as requested.

Walt Boynton

Robert Warren Howarth wrote: > OK, will do.

> Bob

file://C:\Users\tstover\AppData\Local\Temp\notes8F14D0\~web2524.htm

8/13/2013

> > From: Paul, Michael [Michael.Paul@tetratech.com] > Sent: Wednesday, June 09, 2010 16:36 > To: Robert Warren Howarth; boynton@umces.edu > Subject: RE: Great Bay Peer Review > For now, don't do anything. In my opinion, the lawyers cannot direct you to do anything relative to the criteria document you reviewed for EPA. That needs to come from EPA via me only. > But, I have sent a request to EPA on how to react. But for now, I would not respond to them. If they send any further requests, let me know. > > MP > -----Original Message-----> From: Robert Warren Howarth [mailto:howarth@cornell.edu] > Sent: Wednesday, June 09, 2010 4:06 PM > To: boynton@umces.edu; Paul, Michael > Subject: RE: Great Bay Peer Review > Importance: High > > Hi Mike --> I am forwarding this to you for your information. Please advise on how you think Walt and I should react (if at all). > Thanks, > > Bob > > > Robert W. Howarth, Ph.D. > David R. Atkinson Professor of Ecology and > Environmental Biology, Cornell University > Telephone: 1-607-255-6175 > E.mail: howarth@cornell.edu > web: http://www.eeb.cornell.edu/howarth/ > > From: E Tupper Kinder [ekinder@nkms.com] > Sent: Wednesday, June 09, 2010 15:32 > To: Stewart, Harry; silva.stephen@epa.gov; boynton@umces.edu; Robert Warren Howarth > Cc: Suzanne M. Woodland; Peter H. Rice; Thomas Gallagher; John Hall; dierker.carl@epa.gov > Subject: FW: Great Bay Peer Review > Harry and Steve. This e-mail follows telephone discussions which I recently had with each of you. Since you both have indicated your support for having Dr. Boynton and Dr. Howarth review additional information which we provided to you last week (email 6/2/10) and provided earlier on May 12, 2009 to DES, we have taken the liberty to forward those documents to them by this e-mail. While you have advised us on

Monday that the peer review is "complete", we still hope that EPA will hold the final report for a short period of time and ask Dr. Boynton and Dr. Howarth to

review and consider this information and other relevant input before issuing a final report. This is consistent with our previous requests for an opportunity to participate. Please contact me if you have any questions or wish to discuss how we can work cooperatively to make this document a better product. > > [cid:image001.jpg@01CB07E8.EE4A1270] > <blocked::http://www.nkms.com/> > E. Tupper Kinder, Esquire > Nelson, Kinder, Mosseau & Saturley, PC > 99 Middle Street > Manchester, NH 03101 > Direct Dial: 603-606-5002 > Fax 603-647-1900 > Email: ekinder@nkms.com<mailto:ekinder@nkms.com> > www.nkms.com<;http://www.nkms.com/> > > > > > 2 Oliver Street > Boston, MA 02109 > Phone: (617) 778-7500 > Fax: (617) 778-7501 5 > > > > > > > > This information contained in this electronic message is legally privileged and confidential under applicable law, and is intended only for the use of the individual or entity named above. If the recipient of this message is not the abovenamed intended recipient, you are hereby notified that any dissemination, copy or disclosure of this communication is strictly prohibited. If you have received communication in error, please notify Nelson, Kinder, Mosseau & Saturley, P.C. at (603) 647-1800 and purge the communication immediately without making any copy or distribution. > > > > > ----- 0000+ on Wed, 16 Jun 2010 12:55:18 < boynton@umces.edu > Message from Walter Boynton -----> "Paul, Michael":To <Michael.Paul@tetratech.com Subject Re: NH Follow-up Mike OK

Walt Boynton

Paul, Michael wrote: > Hey All -> Just a short follow-up. Any and all requests of you for further input from City of Portsmouth (or their lawyers) or anyone with regards to the NH review should be forwarded to us (me or John Hochheimer - cc'd here). Don't respond to them. As subcontractors to us, you are covered under our contract to EPA. These lawyers know that they need to go through EPA - but they may try to get you to reply ... > > MP > > Michael J. Paul, PhD Senior Scientist, Center for Ecological Sciences > Voice: 410-356-8993 | Fax: 410-356-9005 > michael.paul@tetratech.com<mailto:michael.paul@tetratech.com> > Tetra Tech | Complex World, Clear Solutions > 400 Red Brook Blvd., Suite 200 | Owings Mills, MD, 21117 USA| www.ttwater.com<; http://www.ttwater.com/> > PLEASE NOTE: This message, including any attachments, may include privileged, confidential and/or inside information. Any distribution or use of this communication by anyone other than the intended recipient is strictly prohibited and may be unlawful. If you are not the intended recipient, please notify the sender by replying to this message and then delete it from your system. > >

TASK DIRECTIVE

CONTRACTOR: Tetra Tech

CONTRACT NO: EP-C-08-004

TASK ORDER NUMBER: 52

TASK NO: 6

DATE OF DIRECTIVE: 3/9/10

TASK TITLE: Assess New Hampshire Great Bay Nutrient Criteria Proposal.

DESCRIPTION OF TASK:

The contractor shall conduct a peer review of New Hampshire's Great Bay Nutrient Criteria Proposal.

The peer review shall be based on the following questions:

Transparency

• Is the process for the devlopment of the criteria well described and documented?

Defensibility

- Were accepted sampling and analysis methods used?
- Was a QA/QC process used and documented?
- Are the designated uses of the Great Bay clearly articluated?
 - Is there a clear discussion of the logic of how the criteria protect those designated uses?

Reproducibility

Does analysis of the available data reproduce the results included in the report?

Directions for Accessing the FTP Site:

The contractor shall conduct a peer review of the Great Bay, New Hampshire nutrient criteria proposal.

The final report and all the supporting data and reports have been compiled on a publicly accessible FTP site. Directions for downloading files from this site are provided at the end of this email. On the FTP site you will find the following files and directories:

Filename	Explanation
"20090610 Nutrient Criteria for the Great Bay	This file contains the DES proposal for nutrient
Estuary FINAL.pdf"	criteria for the Great Bay Estuary

"Comments_Received" (Directory)	This directory contains the 12/30/08 draft of the report and the comment letters received during the comment period.
"Documents" (Directory)	This directory contains the final reports from Morrison et al. and Pe'eri et al. summarizing the research completed under the EPA 104(b)(3) grant. The directory also includes the 2003 DES policy memo regarding interim chlorophyll-a criteria for primary contact recreation for estuaries.
"Raw_Data" (Directory)	This directory contains the complete water quality database for grab samples from the Great Bay Estuary from 2000-2008.
"Regressions_Graphs" (Directory)	This directory contains spreadsheets with regressions and graphs from the report.
"Summary_Statistics" (Directory)	This directory contains spreadsheets used to calculate summary statistics for each parameter in each assessment zone of the estuary.

If you have any questions, please contact Philip Trowbridge at (603) 271-8872 or via email at Philip.Trowbridge@des.nh.gov.

1) Go to this address using a web browser:

ftp://199.192.6.23/DES/wmb/Water%20Quality/Estuary_Nutrient_Criteria/. Please note that some may have to copy and paste this address into a browser for the link to work.

2) A the login window, click on the box in the lower left hand corner labeled "Login Anonymously".

3) The User name will then be automatically filled in with the word "Anonymous".

4) Type in your email address in the Email Address block.

5) Then click on the Log On button.

Note: If the site cannot be accessed, it could be due to security settings on your PC. Please check with your computer personnel to correct this issue.

Peer Review Candidates and Non Candidates.

Regarding Peer Reviewers, here is a list of individuals the contractor may consider, as they are widely recognized in the field of estuarine nutrient dynamics, and are known to have a background suitable for reviewing, in depth, the Numeric Nutrient Criteria for the Great Bay Estuary

Robert Howarth Cornell University (607) 255-6175 rwh2@cornell.edu

Walter Boynton University of Maryland (410) 326-7275

Name	Last Name	Organization						
Kathy	Mills	Great Bay National Estuarine Research Reserve						
Phil	Trowbridge	NH Department of Environmental Services						
Bruce	Smith	NH Fish and Game Department						
Steve	Jones	University of New Hampshire						
Fay	Rubin	Jniversity of New Hampshire						
Robert	Roseen	The UNH Stormwater Center						
Ru	Morrison	University of New Hampshire						
Kevin	Lucey	NH Department of Environmental Services						
Jennifer	Hunter	University of New Hampshire						
Gregg	Comstock	NH Department of Environmental Services						
Tom	Ballestero	University of New Hampshire						
Ray	Konisky	The Nature Conservancy						
Bill	McDowell	University of New Hampshire						
Mitch	Kalter	GB Trout Unlimited & Coastal Conservation Association of New Hampshire						
Michele	Dionne	Wells National Estuarine Research Reserve						
Al	Basile	USEPA Region 1						
Andrew	Fisk	Maine Department of Environmental Protection						
Andy	Rosenberg	University of New Hampshire						
Art	Mathieson	University of New Hampshire						
Bill	McDowell	University of New Hampshire						
Bob	Stratton	Maine Department of Environmental Protection						
Carl	Paulsen	NH Rivers Council						
Dave	Courtemanch	Maine Department of Environmental Protection						
Dave	Funk	Great Bay Stewards						
Dean	Peschel	City of Dover, NH						
Diane	Gould	USEPA Region 1						
Ed	Dettmann	USEPA ORD						
Eileen	Miller	NH Association of Conservation Districts						
Hal	Walker	USEPA ORD						
Jim	Fitch	Woodard and Curran Consultants						
Jim	Latimer	USEPA ORD						
Linda	Kalnejais	University of New Hampshire						
Mark	Allenwood	Brown and Caldwell Consultants						
Matt	Liebman	USEPA Region 1						
Mel	Cote	USEPA Region 1						
Mike	Kappler	NH State Legislature						
Peter	Atherton	Wright-Pierce Consultants						
Peter	Goodwin	Weston and Sampson Engineers						
Peter	Rice	City of Portsmouth, NH						
Phil	Colarusso	USEPA Region 1						
Ray	Konisky	The Nature Conservancy						

+

Name	Last Name	Organization					
Shachak	Peeri	University of New Hampshire					
Susan	Davies	aine Department of Environmental Protection					
Tom	Irwin	Conservation Law Foundation					
William	Brown	Wright-Pierce Consultants					
William	Clifton	Underwood Engineers					

DATE

DEADLINE: Depending on schedule of peer reviewers, but as soon as they can complete the reviews.

ADDITIONAL SCOPE ATTACHED: None

COMMENTS: None

AUTHORIZING:

Steve Potts WORK ASSIGNMT MGR: 3/9/10

(202) 566-1121

PHONE NO

cc: Chris Zabawa Task Order Project Officer Camille Davis Contract Officer

CHARGE QUESTIONS FOR BOYNTON AND HOWARTH REVIEW OF GREAT BAY, NEW HAMPSHIRE ESTUARINE CRITERIA

Please use the following questions to guide your review of the New Hampshire Department of Environmental Services document: "Numeric Nutrient Criteria for the Great Bay Estuary". These should be considered points of departure and are not designed to constrain your review. Please feel free to answer these and comment on any aspect of the report you deem fit. A major goal of USEPA NSTEPS expert reviews is to evaluate the scientific defensibility behind the proposed criteria and criteria packages. To the extent that various elements may be policy oriented, please also feel free to comment as well, but focus principally on the scientific pros and cons of those elements.

Thank you again for your time and effort on this important review.

Questions:

Transparency

• Is the process for the development of the criteria well described and documented?

Defensibility

- · Were accepted sampling and analysis methods used?
- Was a QA/QC process used and documented?
- Are the designated uses of the Great Bay clearly articulated?
- o Is there a clear discussion of the logic of how the criteria protect those designated uses?

Reproducibility

• Does analysis of the available data reproduce the results included in the report?

Protective

• Will the resultant nutrient criteria protect the uses of estuaries in New Hampshire?

Your review should focus on the technical document mentioned above. However, New Hampshire has graciously provided much of the underlying data, preliminary reports and comments, and other supporting information on their FTP site. Should you be interested or need to reference these materials, please see the directions below for accessing them.

Directions for Accessing the FTP Site:

The final report and all the supporting data and reports have been compiled on a publicly accessible FTP site. Directions for downloading files from this site are provided at the end of this email. On the FTP site you will find the following files and directories:

Filename	Explanation
"20090610 Nutrient Criteria for the Great Bay Estuary FINAL.pdf"	This file contains the DES proposal for nutrient criteria for the Great Bay Estuary
"Comments_Received" (Directory)	This directory contains the 12/30/08 draft of the

	report and the comment letters received during the comment period.
"Documents" (Directory)	This directory contains the final reports from Morrison et al. and Pe'eri et al. summarizing the research completed under the EPA 104(b)(3) grant. The directory also includes the 2003 DES policy memo regarding interim chlorophyll-a criteria for primary contact recreation for estuaries.
"Raw_Data" (Directory)	This directory contains the complete water quality database for grab samples from the Great Bay Estuary from 2000-2008.
"Regressions_Graphs" (Directory)	This directory contains spreadsheets with regressions and graphs from the report.
"Summary_Statistics" (Directory)	This directory contains spreadsheets used to calculate summary statistics for each parameter in each assessment zone of the estuary.

If you have any questions, please contact Philip Trowbridge at (603) 271-8872 or via email at <u>Philip.Trowbridge@des.nh.gov</u>, please cc Michael Paul (<u>Michael.Paul@tetratech.com</u>) and Steve Potts (<u>Potts.Steve@epa.gov</u>) on all direct correspondence with the state.

1) Go to this address using a web browser:

ftp://199.192.6.23/DES/wmb/Water%20Quality/Estuary_Nutrient_Criteria/. Please note that some may have to copy and paste this address into a browser for the link to work.

2) A the login window, click on the box in the lower left hand corner labeled "Login Anonymously".

3) The User name will then be automatically filled in with the word "Anonymous".

4) Type in your email address in the Email Address block.

5) Then click on the Log On button.

Note: If the site cannot be accessed, it could be due to security settings on your PC. Please check with your computer personnel to correct this issue.

Supplemental Exhibit 28

HALL & ASSOCIATES

Suite 701 1620 I Street, NW Washington, DC 20006-4033 Web: <u>http://www.hall-associates.com</u>

Fax: (202) 463-4207

Reply to E-mail: *jhall@hall-associates.com*

February 19, 2013

VIA ELECTRONIC FILING SYSTEM

Telephone: (202) 463-1166

National Freedom of Information Officer U.S. Environmental Protection Agency 1200 Pennsylvania Ave., NW (2822T) Washington, D.C. 20460 E-mail: hq.foia@epa.gov

RE: Freedom of Information Act Request for Records Associated with the Interpretation of 40 C.F.R. § 122.44(d)

To Whom This May Concern:

This is a request for public records pursuant to the Freedom of Information Act ("FOIA"), 5 U.S.C. § 552, as implemented by the Environmental Protection Agency ("EPA") at 40 C.F.R. Part 2. For purposes of this request, the definition of "records" includes, but is not limited to, documents, letters, memoranda, notes, reports, e-mail messages, policy statements, data, technical evaluations or analysis, and studies.

Request

In general, this request seeks all EPA guidance explaining when and how 40 C.F.R. § 122.44(d) should be used to formulate nutrient effluent limitations in a National Pollutant Discharge Elimination System ("NPDES") permit. More specifically, this request seeks any records from EPA Headquarters, developed between 1989-2005, directing states to impose nutrient limits under § 122.44(d), for waters that are not nutrient impaired.

Please contact the undersigned if the associated search and duplication costs are anticipated to exceed \$250.00. Please duplicate the records that are responsible to this request and send them to the undersigned at the above address. If any requested records are withheld based upon any asserted privilege, please identify the basis for the non-disclosure. If the Agency lacks records

responsible to a particular item, please note that in the response. If you have any questions regarding this request, please do not hesitate to contact this office so as to ensure that agency resources are conserved and only the necessary documents are reproduced.

Sincerely,

/s/ John C. Hall JOHN C. HALL

Supplemental Exhibit 29

HALL & ASSOCIATES

Suite 701 1620 I Street, NW Washington, DC 20006-4033 Web: <u>http://www.hall-associates.com</u>

Fax: (202) 463-4207

Reply to E-mail: *jhall@hall-associates.com*

February 19, 2013

VIA ELECTRONIC FILING SYSTEM

Telephone: (202) 463-1166

National Freedom of Information Officer U.S. Environmental Protection Agency 1200 Pennsylvania Ave., NW (2822T) Washington, D.C. 20460 E-mail: hq.foia@epa.gov

RE: Freedom of Information Act Request for Records Associated with Requirements of 40 C.F.R. § 122.44(d)

To Whom This May Concern:

This is a request for public records pursuant to the Freedom of Information Act ("FOIA"), 5 U.S.C. § 552, as implemented by the Environmental Protection Agency ("EPA") at 40 C.F.R. Part 2. For purposes of this request, the definition of "records" includes, but is not limited to, documents, letters, memoranda, notes, reports, e-mail messages, policy statements, data, technical evaluations or analysis, and studies.

Request

In general, this request seeks all EPA guidance explaining when and how 40 C.F.R. § 122.44(d) should be used to formulate nutrient effluent limitations in a National Pollutant Discharge Elimination System ("NPDES") permit. More specifically, this request seeks any records informing the public that with the adoption of § 122.44(d) and any subsequent amendments, EPA has the authority to impose stringent limitations even where state waters are not listed as impaired or exhibiting signs of impairment (e.g., imbalance in aquatic fauna or flora) due to nutrients.

Please contact the undersigned if the associated search and duplication costs are anticipated to exceed \$250.00. Please duplicate the records that are responsible to this request and send them

to the undersigned at the above address. If any requested records are withheld based upon any asserted privilege, please identify the basis for the non-disclosure. If the Agency lacks records responsible to a particular item, please note that in the response. If you have any questions regarding this request, please do not hesitate to contact this office so as to ensure that agency resources are conserved and only the necessary documents are reproduced.

Sincerely,

/s/ John C. Hall JOHN C. HALL

Supplemental Exhibit 30

HALL & ASSOCIATES

Suite 701 1620 I Street, NW Washington, DC 20006-4033 Web: <u>http://www.hall-associates.com</u>

Fax: (202) 463-4207

Reply to E-mail: *jhall@hall-associates.com*

February 19, 2013

VIA ELECTRONIC FILING SYSTEM

Telephone: (202) 463-1166

National Freedom of Information Officer U.S. Environmental Protection Agency 1200 Pennsylvania Ave., NW (2822T) Washington, D.C. 20460 E-mail: hq.foia@epa.gov

RE: Freedom of Information Act Request for Records Associated with Requirements of 40 C.F.R. § 122.44(d)

To Whom This May Concern:

This is a request for public records pursuant to the Freedom of Information Act ("FOIA"), 5 U.S.C. § 552, as implemented by the Environmental Protection Agency ("EPA") at 40 C.F.R. Part 2. For purposes of this request, the definition of "records" includes, but is not limited to, documents, letters, memoranda, notes, reports, e-mail messages, policy statements, data, technical evaluations or analysis, and studies.

Request

In general, this request seeks all EPA guidance explaining when and how 40 C.F.R. § 122.44(d) should be used to formulate nutrient effluent limitations in a National Pollutant Discharge Elimination System ("NPDES") permit. More specifically, this request seeks any records containing guidance, post-2005, for NPDES permit writers, on how to implement a state narrative criteria under § 122.44(d) with respect to nutrients.

Please contact the undersigned if the associated search and duplication costs are anticipated to exceed \$250.00. Please duplicate the records that are responsible to this request and send them to the undersigned at the above address. If any requested records are withheld based upon any asserted privilege, please identify the basis for the non-disclosure. If the Agency lacks records

responsible to a particular item, please note that in the response. If you have any questions regarding this request, please do not hesitate to contact this office so as to ensure that agency resources are conserved and only the necessary documents are reproduced.

Sincerely,

/s/ John C. Hall JOHN C. HALL

Supplemental Exhibit 31



UNITED STATES ENVIRONMENTAL PROTECTION AGENCY

WASHINGTON, D.C. 20460

April 19, 2013

Mr. John C. Hall Hall & Associates 1620 I Street, NW, Suite 701 Washington, DC 20006-4033

Subject: Freedom of Information Act Requests – EPA-HQ-2013-003781 EPA-HQ-2013-003782 EPA-HQ-2013-003783

Dear Mr. Hall:

This letter is in response to the three Freedom of Information Act requests listed above, regarding records that provide guidance on EPA's interpretation of 40 CFR 122.44(d) in developing NPDES permit limits for nutrients. Our response to each of the three requests is as follows:

FOIA #781: "... any records from EPA Headquarters, developed between 1989-2005, directing states to impose nutrient limits under § 122.44(d), for waters that are not nutrient impaired."

Based on our inquiry of EPA Regions and other EPA offices, we have not located any documents that are responsive to this portion of your request.

FOIA #782: "... any records informing the public that with the adoption of § 122.44(d) and any subsequent amendments, EPA has the authority to impose stringent limitations even where state waters are not listed as impaired or exhibiting signs of impairment (e.g., imbalance in aquatic fauna or flora) due to nutrients."

EPA is providing documents that are responsive to this request. They are also responsive to FOIA #783; see below.

FOIA #783: "... any records containing guidance, post-2005, for NPDES permit writers, on how to implement a state narrative criteria under § 122.44(d) with respect to nutrients."

Information responsive to this request is reflected in Frequently Asked Questions that are available in two locations on EPA's website: <u>http://www2.epa.gov/nutrient-policy-data/frequent-questions-nutrient-criteria-implementation</u> and <u>http://cfpub.epa.gov/npdes/faqs.cfm#426</u>. The responsive FAQs are also included in a printed compilation - *Nutrient Criteria Implementation: Frequent Questions* - which is attached here.

This is an initial response. We are continuing to review other potentially responsive documents and will respond to you within three to six weeks regarding those potentially responsive records. Your FOIA appeal rights will accrue once a final response is issued.

Please contact Ross Brennan at Brennan.ross@epa.gov if you have any questions.

Sincerely,

Deborah Nagle, Director Water Permits Division



Nutrient Criteria Implementation: Frequent Questions

For the most recent version of these Frequest Questions, please visit EPA's nutrients website at <u>http://www.epa.gov/waterscience/criteria/nutrient/</u>

Table of Contents

	ndards	1
1.	How do nutrient criteria relate to antidegradation procedures?	1
2.	How will trans-boundary impacts be best addressed (e.g., nutrient loading to a river in state A	
	causes no local problems but contributes to algal blooms in a downstream estuary in state B)?	1
	Can the designated use be removed if the naturally occurring conditions exceed the criterion?	I
	When making water quality standard attainment decisions, are there exceptions for natural causes of violating a water quality standard?	2
5.	Does the adoption of nutrient standards that have different numeric criteria for different	
		2
6.	Are the procedures and necessary supporting documentation for site-specific nutrient criteria	
	development based upon "natural causes" different from the procedures and supporting	
	documentation needed to support a use attainability analysis (UAA) and subsequent nutrient	\mathbf{r}
	criteria to support the lower use?	∠
	rmits	3
1.	What design flow is appropriate for calculating limits for nutrients?	3
	What monitoring requirements for nutrients are necessary in permits?	3
3.	Should WQBELs apply only if a water is determined to be impaired by nutrients?	3
4.	When determining reasonable potential for nutrient NPDES permits, are dynamic models	2
5.	appropriate, and if so, which models?	3 2
<i>5</i> . 6.	What options are available when treatment technology does not exist to enable dischargers to	
0.	meet the WQBEL?	Δ
7.	How can watershed-based permitting strategies, trading, or other novel permitting strategies	
	be utilized to "meet" water quality standards?	4
8.	be utilized to "meet" water quality standards? How do technology-based effluent limits affect the need for water-quality based effluent limits (WOPELs) in parmits?	
	IIIIIIIS (WODELS) III DEIIIIIIS (4
9.	Can a permit require chemical and biological sampling at points other than the discharge	_
10	outfall?	5
	Are seasonal water quality-based permit limits for nutrients appropriate?	
Mo	Can a new source or a new discharger be authorized in water bodies that are currently listed	6
1.	Can a new source or a new discharger be authorized in water bodies that are currently listed	
	as impaired for nutrients?	6
Мо	nitoring, Impairment, Assessment, and TMDLs	6
1.	How should sources of pollutant loadings be determined?	6
	When is source identification conducted as part of assessment and listing decisions?	6
3.	Is there a minimum data requirement needed to assess whether a water body is not attaining	
	applicable water quality standards? For example, would one exceedence of one variable of	
	the criteria lead to the determination that the water body is not attaining applicable water	7
1	quality standards? How should loads be allocated for multiple sources and source types to the same reach or	/
4.	segment?	7
5.	In the TMDL process, how do you allow for future growth and associated increases in	
	nutrient loadings that will reach a lake? How is reserve capacity awarded and what happens	
	when it is "used up"?	7
6.	In the absence of a TMDL, do permitting authorities have the flexibility to use a watershed	
	approach similar to a TMDL analysis? Does EPA have guidance on an appropriate margin of	
	safety for nutrient TMDLs associated with the wasteload allocation/load allocation	
	(WLA/LA) to ensure that water quality standards are met when implemented into permit limits?	8
~		
Cri		8
1.	Are the criteria expressed as an index (like a TSI) that depends upon a combination of	0
	factors?	
Rej	ferences	9

S. Exh. 31

Standards

1. How do nutrient criteria relate to antidegradation procedures?

This question is not entirely specific to nutrients, and therefore, is answered the same as for any other water quality criteria. States have existing antidegradation policies and procedures, which must be followed for nutrient criteria. States may modify their procedures at their discretion to address new/increased loadings of nutrients. For more information on antidegradation, please refer to 40 CFR 131.12 and Ephraim S. King memo, Tier 2 Antidegradation Reviews and Significance Thresholds (USEPA, 2005).

2. How will trans-boundary impacts be best addressed (e.g., nutrient loading to a river in state A causes no local problems but contributes to algal blooms in a downstream estuary in state B)?

This question is not entirely specific to nutrients, and therefore, is answered the same as for any other water quality criteria. EPA's regulations provide that "[i]n designating uses of a water body and the appropriate criteria for those uses, the state shall take into consideration the water quality standards of downstream waters and shall ensure that its water quality standards provide for the attainment and maintenance of the water quality standards of downstream waters." 40 CFR 131.10. See also 40 CFR 122.4(d) and 122.44(d)(4) for information on permitting requirements related to the water quality of downstream states.

3. Can the designated use be removed if the naturally occurring conditions exceed the criterion?

This question is not entirely specific to nutrients, and therefore, is answered the same as for any other water quality criteria. States may take one of two approaches to address natural conditions that exceed the criteria in a water body: 1) changing or removing the designated use, or 2) adjusting the criteria. When naturally occurring pollutant concentrations prevent the attainment of designated use, states may remove a designated use which is not an existing use, as defined in 40 CFR 131.3(e) provided the state demonstrate the designated use is not attainable. States can also change the designated use by establishing subcategories of a use. A use attainability analysis must be performed to change or remove a designated use that is a 101(a) use (40 CFR 131.10 (g)). Also, refer to the WQS Handbook (USEPA, 1994) for more information on use attainability analyses. Alternatively to changing designated uses, States may establish site-specific numeric aquatic life water quality criteria by setting the criteria value equal to natural background. For more information on site specific criteria and natural background, please refer to 40 CFR 131.11(b) and Tudor T. Davies memo, Establishing Site Specific Aquatic Life Criteria Equal to Natural Background (USEPA, 1997).

4. When making water quality standard attainment decisions, are there exceptions for natural causes of violating a water quality standard?

This question is not entirely specific to nutrients, and therefore, is answered the same as for any other water quality criteria. Assessments of water quality are dependent on how the criteria are written into the water quality standards regulations. If a state does not have a provision for setting criteria based on natural background or natural conditions in its water quality standards regulations, or does not have site specific criteria based on natural background, then the criteria in place for the designated use for that water body would be the basis for determining whether the water body is impaired. If the state has a provision allowing for adjustment of the criteria based on natural conditions, the water body may be found to attain water quality standards. For more information on site-specific criteria and natural background, please see 40 CFR 131.11(b) and Tudor T. Davies memo, Establishing Site Specific Aquatic Life Criteria Equal to Natural Background (USEPA, 1997).

5. Does the adoption of nutrient standards that have different numeric criteria for different water body types constitute a subcategorization of uses, as described in 40 CFR 131.10(c)?

This question is not entirely specific to nutrients, and therefore, is answered the same as for any other water quality criteria. States are required to adopt water quality criteria that protect the designated use (see 40 CFR 131.11 (a)). If a state believes that the designated use can be attained with different water quality criteria, it may adopt site-specific (or eco-specific) criteria without changing the designated use. If, however, the state believes that the highest attainable aquatic life uses may be different from the currently designated uses for different types of water bodies (such as streams, lakes and reservoirs, rivers, or coastal waters), the state may subcategorize its aquatic life uses to reflect the highest attainable use. A use attainability analysis (UAA) must be conducted when a state or tribe changes or removes a designated use, or adopts subcategories for uses that protect CWA 101(a)(2) uses if the new use or subcategory will require less stringent criteria than those associated with the previously designated use. Please refer to 40 CFR 131.10(c), (j), and (k) for the regulatory requirements for establishing subcategories of designated uses and 40 CFR 131.11 for the regulatory requirements for establishing criteria.

6. Are the procedures and necessary supporting documentation for site-specific nutrient criteria development based upon "natural causes" different from the procedures and supporting documentation needed to support a use attainability analysis (UAA) and subsequent nutrient criteria to support the lower use?

This question is not entirely specific to nutrients, and therefore, is answered the same as for any other water quality criteria. The processes for establishing site-specific criteria and conducting a use attainability analysis have similar steps for data collection and analysis. For more information on site-specific criteria see Chapter 3 of the WQS Handbook (USEPA, 1994). Regulations governing use attainability analyses can be found at 40 CFR 131.10(g). For questions about establishing water quality criteria for aquatic life equal to natural background levels, please see EPA's memorandum, "Establishing Site Specific Aquatic Life Criteria Equal to

Natural Background" (USEPA, 1997). More information may also be found in The Lake and Reservoir Restoration Guidance Manual (USEPA, 1990b).

Permits

1. What design flow is appropriate for calculating limits for nutrients?

This question is not entirely specific to nutrients, and therefore, is answered the same as for any other water quality criteria. Design flows for effluent limit calculations are based on treatment design flows at individual facilities. Please refer to 40 CFR 122.45(b) and Chapter 6 of the NPDES Permit Writers' Manual (<u>http://cfpub.epa.gov/npdes/writermanual.cfm?program_id=45</u>) for more information on determining appropriate effluent design flow.

2. What monitoring requirements for nutrients are necessary in permits?

This question is not entirely specific to nutrients, and therefore, is answered the same as for any other water quality criteria. In general, monitoring requirements in permits must effectively ascertain compliance with effluent limits. Please refer to 40 CFR 122.44(i) and Chapter 8 of the NPDES Permit Writers Manual (<u>http://cfpub.epa.gov/npdes/writermanual.cfm?program_id=45</u>) for more information.

3. Should WQBELs apply only if a water is determined to be impaired by nutrients?

This question is not entirely specific to nutrients, and therefore, is answered the same as for any other water quality criteria. The permitting authority must include a WQBEL in a permit if nutrients or any pollutant cause, contribute to, or have the reasonable potential to cause or contribute to an excursion of a water quality standard. In other words, even if a water body is not currently impaired for nutrients, a permit writer must include a WQBEL if a discharge has the reasonable potential to cause or contribute to an excursion of the nutrient criteria. For more information on WQBELs, please refer to 40 CFR 122.44(d).

4. When determining reasonable potential for nutrient NPDES permits, are dynamic models appropriate, and if so, which models?

This question is not entirely specific to nutrients, and therefore, is answered the same as for any other water quality criteria. The decision to use dynamic models (time variable models) depends on the water body system to be modeled. The factors one considers to determine when to use a time variable model are found in a suite of technical guidances related to modeling the fate and transport of contaminants for the purposes of developing wasteload allocations that OW published between 1983 and 1990 (USEPA, 1983a; USEPA 1983b; USEPA, 1990a).

5. How can new nutrient criteria be implemented in existing NPDES permits?

This question is not entirely specific to nutrients, and therefore, is answered the same as for any other water quality criteria. The permitting authority may be able to modify an existing permit (a

new nutrient standard may be an allowable cause for modification) during the existing permit term, wait until the end of the permit term, or use an overlay permit that captures multiple facilities and provides additional flexibility. Permitting authorities are encouraged to consider a watershed-based permitting approach, which allows for the coordinated reissuance of permits with applicable limits throughout a watershed and may expedite implementation of new criteria while lowering administrative burden. The Virginia Chesapeake Bay and the Connecticut Long Island Sound Permits are examples where states have utilized the overlay permit to implement new nutrient criteria. Refer to 40 CFR 122.62 and Chapter 11 of the NPDES Permit Writers' Manual (http://cfpub.epa.gov/npdes/writermanual.cfm?program_id=45) for regulatory requirements and information on reopening a permit. For more information on examples of overlay permits, refer to "Case Study 1 - General Permit for Nitrogen Discharges" and "Case Study 13 - Chesapeake Bay Watershed, Virginia: Watershed-based General Permit for Nutrient Discharges and Nutrient Trading" located on EPA's watershed-based permitting website at http://www.epa.gov/npdes/watersheds.

6. What options are available when treatment technology does not exist to enable dischargers to meet the WQBEL?

This question is not entirely specific to nutrients, and therefore, is answered the same as for any other water quality criteria. If dischargers cannot meet the WQBEL based on existing water quality standards, states have the option of changing the water quality standards through variances or changes to designated uses, which would result in a different WQBEL that could be met. In other instances, dischargers may be able to meet the WQBELs based on existing water quality standards through options such as offsets from point and nonpoint sources (e.g., land based BMPs) and water quality trading, and watershed analysis. For information on variances, refer to EPA's Water Quality Standards Handbook (USEPA, 1994). For information on changing designated uses, please refer to 40 CFR 131.10 (g). For information on offsets, trading, and watershed analysis, refer to the watershed-based permitting website at http://www.epa.gov/npdes/watersheds and the water quality trading website at http://www.epa.gov/owow/watershed/trading.

7. How can watershed-based permitting strategies, trading, or other novel permitting strategies be utilized to "meet" water quality standards?

The answer to this question is not specific to nutrients. EPA promotes using a NPDES watershed approach and water quality trading as innovative tools that may provide low cost implementation solutions for meeting water quality standards. For more information on these tools, please refer to the watershed-based permitting website at http://www.epa.gov/npdes/watersheds and the water quality trading website at http://www.epa.gov/npdes/watersheds and the water quality trading website at http://www.epa.gov/npdes/watersheds and the water quality trading website at http://www.epa.gov/npdes/watersheds and the water quality trading website at http://www.epa.gov/npdes/watersheds and the water quality trading website at http://www.epa.gov/npdes/watersheds and the water quality trading website at http://www.epa.gov/npdes/watershed/trading.

8. How do technology-based effluent limits affect the need for water-quality based effluent limits (WQBELs) in permits?

This question is not entirely specific to nutrients, and therefore, is answered the same as for any other water quality criteria. Water quality-based effluent limitations are needed where

technology-based effluent limitations are not stringent enough to meet applicable water quality standards. Refer to 40 CFR 122.44(d) and Chapter 6 of the NPDES Permit Writers' Manual (<u>http://cfpub.epa.gov/npdes/writermanual.cfm?program_id=45</u>) for more information on WQBELs.

9. Can a permit require chemical and biological sampling at points other than the discharge outfall?

This question is not entirely specific to nutrients, and therefore, is answered the same as for any other water quality criteria. Biological sampling may be appropriate to effectively monitor the discharge status and ensure compliance. One practice for collecting ambient monitoring is described in EPA's Interim Guidance for Performance-based Reductions of NPDES Permit Monitoring Frequencies (www.epa.gov/npdes/pubs/perf-red.pdf), which states that the permit authority can grant reductions in effluent monitoring for a permittee with a history of good compliance and permitting performance in exchange for ambient monitoring. In an attempt to test some of the ideas in the 1996 Interim Guidance, performance track facilities have been piloting programs to strike a balance between ambient monitoring and end-of-pipe monitoring. Specifically, Kodak Colorado Division and other dischargers near Kodak on the Cache la Poudre River have formed an ambient water quality monitoring group. This group was formed in cooperation with the Colorado Department of Public Health & Environment (CDPHE) to monitor the ambient water quality of the receiving water body. Refer to: https://vosemite.epa.gov/opei/ptrack.nsf/vRenewalViewPrintView/70067EB5DC425383852572 F8007E8405 for more information about this ambient monitoring group. Refer to Chapter 8 of the NPDES Permit Writers' Manual

(<u>http://cfpub.epa.gov/npdes/writermanual.cfm?program_id=45</u>) for information on including special studies and additional monitoring in NPDES permits.

10. Are seasonal water quality-based permit limits for nutrients appropriate?

The answer to this question is specific to nutrients. Seasonal water quality-based permit limits are not explicitly specified in the NPDES regulations under 40 CFR 122. However, seasonal permit limits may be acceptable if they are consistent with applicable water quality standards, and with the assumptions and requirements of the wasteload allocation of any approved TMDL (40 CFR 130.7(c)). For example, if the water quality standards for nutrients provide for seasonal limits, permits can include seasonal limits. See the memorandum Annual Permit Limits for Nitrogen and Phosphorus for Permits Designed to Protect Chesapeake Bay and its tidal tributaries from Excess Nutrient Loading under the National Pollutant Discharge Elimination System at http://www.epa.gov/reg3wapd/npdes/pdf/ches_bay_nutrients_hanlon.pdf .

Monitoring, Impairment, Assessment, and TMDLs; Permits

1. Can a new source or a new discharger be authorized in water bodies that are currently listed as impaired for nutrients?

This question is not entirely specific to nutrients, and therefore, is answered the same as for any other water quality criteria. New sources and new dischargers can be authorized in water bodies currently listed as impaired. If a TMDL has been developed, the permit writer must demonstrate that there are remaining pollutant load allocations to allow for the additional loads and compliance schedules designed to bring the impaired water body into compliance with applicable water quality standards. When a TMDL has yet to be developed, the new source or new discharger can obtain a permit when certain conditions are met such as when the dischargers do not contain the pollutant causing the impairment, or other pollutant source reductions will offset the new discharge. For more information, refer to 40 CFR 122.4(i) and page 38 of EPA's decision on the Chesapeake Bay Foundation petition at http://www.epa.gov/water/cbfpetition/petition.pdf.

Monitoring, Impairment, Assessment, and TMDLs

1. How should sources of pollutant loadings be determined?

This question is not entirely specific to nutrients, and therefore, is answered the same as for any other water quality criteria. To identify sources of pollutant loadings in a water body segment, states should identify point and nonpoint sources of the pollutant of concern. Where it is possible to separate natural background from nonpoint sources, the TMDL should include a description of natural background. For more information, please refer to EPA's TMDL guidance (USEPA, 1991a) or the Source Assessment section of the Protocol for Developing Nutrient TMDLs (USEPA, 1999). More information may also be found in The Lake and Reservoir Restoration Guidance Manual (USEPA, 1990b).

2. When is source identification conducted as part of assessment and listing decisions?

This question is not entirely specific to nutrients, and therefore, is answered the same as for any other water quality criteria. Impairment decisions are based on the state's assessment of the water quality attainment status of the water body. Source identification can be performed during this assessment and included as additional optional information along with the impairment decision. Source identification does not affect the impairment decision except where natural conditions are demonstrated to be the sources of the impairment. Under some conditions, the state may adjust its criteria to reflect natural conditions, thus removing the impairment. For more information, please refer to EPA's Integrated Report Guidance (USEPA, 2006b).

3. Is there a minimum data requirement needed to assess whether a water body is not attaining applicable water quality standards? For example, would one exceedence of one variable of the criteria lead to the determination that the water body is not attaining applicable water quality standards?

This question is not entirely specific to nutrients, and therefore, is answered the same as for any other water quality criteria. How the nutrient criteria were developed and written into the water quality standards should inform decisions about how the criteria are used in assessment decisions. While it is possible that a state may have minimum data requirements, EPA regulations require states to assemble and evaluate all existing and readily available water quality-related data for assessment decisions. Thus, depending on the expressed water quality standard, one exceedance of one variable may or may not lead to a determination that the water body is attaining its use. For more information, see 40 CFR 130.7(b)(5) and EPA's Integrated Report Guidance (USEPA, 2006b).

4. How should loads be allocated for multiple sources and source types to the same reach or segment?

This question is not entirely specific to nutrients, and therefore, is answered the same as for any other water quality criteria. Each state has the discretion to decide how to allocate loads in such a manner that water quality standards will be achieved. For more information, please refer to EPA's TMDL guidance (USEPA, 1991a) or the Allocations section of the Protocol for Developing Nutrient TMDLs (USEPA, 1999).

5. In the TMDL process, how do you allow for future growth and associated increases in nutrient loadings that will reach a lake? How is reserve capacity awarded and what happens when it is "used up"?

This question is not entirely specific to nutrients, and therefore, is answered the same as for any other water quality criteria. TMDLs can account for future growth by choosing to allocate a certain percentage to new sources. However, a future growth allocation or reserve capacity allocation is not a required component of a TMDL and reduces allocations for existing sources. In some areas, such as urbanizing watersheds, allocating for future growth can accommodate new point sources, such as a wastewater treatment plants. Each state has the discretion to decide how to allocate loads in such a manner that water quality standards will be achieved. Under an adaptive management approach, a state can revisit existing TMDLs, revise them and resubmit them for EPA approval, as needed. For more information, please refer to EPA's TMDL guidance (USEPA, 1991a).

6. In the absence of a TMDL, do permitting authorities have the flexibility to use a watershed approach similar to a TMDL analysis? Does EPA have guidance on an appropriate margin of safety for nutrient TMDLs associated with the wasteload allocation/load allocation (WLA/LA) to ensure that water quality standards are met when implemented into permit limits?

This question is not entirely specific to nutrients, and therefore, is answered the same as for any other water quality criteria. (a) Yes, in the absence of a TMDL, permitting authorities have the flexibility to use a watershed approach similar to a TMDL analysis. One such approach is watershed-based permitting, which may be valuable where a TMDL is not available or as a tool to implement a TMDL. However, unless the watershed-based permitting effort includes all of the required elements of a TMDL or a TMDL alternative, a water body impaired by nutrients should remain on the 303(d) list until it meets standards or has an actual TMDL established or approved by EPA. The Chesapeake Bay implemented a watershed-based permitting approach for controlling nutrient discharges, which can be found at

<u>http://www.epa.gov/reg3wapd/npdes/pdf/ches_bay_nutrients.pdf</u>. For more information on watershed-based permitting, see www.epa.gov/npdes/watersheds. (b) For information on determining the margin of safety for nutrient TMDLs, refer to Chapter 9 of EPA's Protocol for Developing Nutrient TMDLs (USEPA, 1999).

Criteria

1. Are the criteria expressed as an index (like a TSI) that depends upon a combination of factors?

The answer to this question is specific to nutrients. This question has a technical response on NSTEPS at: <u>http://n-steps.tetratech-ffx.com/Q&A-Implementation.cfm</u>. A good summary description of the trophic state index (TSI) can be found at: <u>http://dipin.kent.edu/tsi.htm</u>. In summary, the trophic state can be defined as the weight of living biological material (biomass) in a water body at a specific location and time. A good indicator of trophic state is the level of cloudiness in the water. The criteria language should be specific on which variables should be considered, if that is deemed critical to ensuring the criteria are protective.

References

USEPA (U.S. Environmental Protection Agency). 1983a. Technical Guidance Manual for Developing Total Maximum Daily Loads: Book 2, Rivers and Streams, Chapter 2: Nutrient/Eutrophication Impacts. EPA 440/4-84-021. U.S. Environmental Protection Agency, Office of Water, Washington, DC.

USEPA. 1983b. Technical Guidance Manual for Performing Waste Load Allocations: Book 4, Lakes and Impoundments, Chapter 2: Nutrient/Eutrophication Impacts. EPA 440/4-84-019. U.S. Environmental Protection Agency, Office of Water, Washington, DC.

USEPA. 1990a. Technical Guidance Manual for Performing Waste Load Allocations: Book 3, Estuaries, Part 2: Application of Estuarine Waste Load Allocation Models. EPA 823/R-92-003.

U.S. Environmental Protection Agency, Office of Water, Washington, DC. http://www.epa.gov/waterscience/library/modeling/wlabook3part2.pdf.

USEPA. 1990b. The Lake and Reservoir Restoration Guidance Manual. EPA 440/4-90-006. U.S. Environmental Protection Agency, Office of Water, Washington, DC.

USEPA (U.S Environmental Protection Agency). 1991a. Guidance for Water Quality-Based Decisions: The TMDL Process. EPA 440/4-91-001. U.S. Environmental Protection Agency, Office of Water, Washington, DC. http://www.epa.gov/OWOW/tmdl/decisions/.

USEPA. 1991b. Technical Support Document for Water Quality-Based Toxics Control. EPA 505-2-90-001. U.S. Environmental Protection Agency, Office of Water, Washington, DC. http://www.epa.gov/waterscience/methods/det/faca/mtg20051208/excerpt-detectionlimits.html.

USEPA. 1994. Water Quality Standards Handbook: Second Edition. EPA 823-B-94-005. U.S. Environmental Protection Agency, Office of Water, Washington, DC. http://www.epa.gov/waterscience/standards/handbook/.

USEPA. 1996. NPDES (National Pollutant Discharge elimination System) Permit Writers' Manual. EPA 833-B-96-003. U.S. Environmental Protection Agency, Office of Water, Washington, DC. http://www.epa.gov/npdes/pubs/owm0243.pdf.

USEPA. 1997. Establishing Site Specific Aquatic Life Criteria Equal to Natural Background. U.S. Environmental Protection Agency, Office of Water, Washington, DC. http://www.epa.gov/waterscience/library/wqcriteria/naturalback.pdf.

USEPA. 1999. Protocol for Developing Nutrient TMDLs. EPA 841-B-99-007. U.S. Environmental Protection Agency, Office of Water, Washington, DC. http://www.epa.gov/owow/tmdl/nutrient/pdf/nutrient.pdf.

USEPA. 2000. Nutrient Criteria Technical Guidance Manual: Rivers and Streams. EPA 822-B-00-002. U.S. Environmental Protection Agency, Office of Water, Office of Science and Technology, Washington, DC.

http://www.epa.gov/waterscience/criteria/nutrient/guidance/rivers/.

USEPA. 2005. Tier 2 Antidegradation Reviews and Significance Thresholds. U.S. Environmental Protection Agency, Office of Water, Office of Science and Technology, Washington, DC. <u>http://www.dnr.mo.gov/env/wpp/cwforum/documents/8-05-epa-tier2-memo4.pdf.</u>

USEPA. 2006a. Nutrient Criteria Technical Guidance Manuals. U.S. Environmental Protection Agency, Office of Water, Washington, DC. <u>http://www.epa.gov/waterscience/criteria/nutrient/guidance/</u>.

USEPA. 2006b. 2006 Integrated Report Guidance. U.S. Environmental Protection Agency, Office of Water, Washington, DC. <u>http://www.epa.gov/owow/tmdl/2006IRG/</u>.

Supplemental Exhibit 32

AUTHORIZATION TO DISCHARGE UNDER THE NATIONAL POLLUTANT DISCHARGE ELIMINATION SYSTEM

In compliance with the provisions of the Federal Clean Water Act, as amended, (33 U.S.C. §§1251 <u>et</u> seq.; the "CWA"), and the Massachusetts Clean Waters Act, as amended, (M.G.L. Chap. 21, §§ 26-53), **The City of Taunton**

Department of Public Works

is authorized to discharge from the facility located at

Taunton Wastewater Treatment Plant 825 West Water Street Taunton, MA 02780 and one combined sewer overflow (CSO)

to receiving water named **Taunton River** (Taunton River Basin - MA62-02)

in accordance with effluent limitations, monitoring requirements and other conditions set forth herein.

The Towns of Raynham and Dighton are co-permittees for PART 1.B. UNAUTHORIZED DISCHARGES and PART 1.C. OPERATION AND MAINTENANCE OF THE SEWER SYSTEM, which include conditions regarding the operation and maintenance of the collection systems owned and operated by the Towns. The responsible Town authorities are:

Town of Raynham Sewer Dept	Town of Dighton Sewer Dept
416 Titicut Road	P.O. Box 229
Raynham, MA 02767	North Dighton, MA 02764

This permit will become effective on the first day of the calendar month immediately following sixty days after signature.*

This permit and the authorization to discharge expire at midnight, five (5) years from the effective date.

This permit supersedes the permit issued on March 27, 2001.

This permit consists of 22 pages in Part I including effluent limitations and monitoring requirements, Attachments A (USEPA Region 1 Freshwater Chronic Toxicity Test Procedure and Protocol (May, 2007)), B (Freshwater Acute Toxicity Test Procedure and Protocol, February 2011), C (Reassessment of Technically Based Industrial Discharge Limits) and C (NPDES Permit Requirement For Industrial Pretreatment Annual Report), and Part II General Conditions and Definitions.

Signed this day of

Ken Moraff, Acting Director Office of Ecosystem Protection Environmental Protection Agency Boston, MA David Ferris, Director Massachusetts Wastewater Management Program Department of Environmental Protection Commonwealth of Massachusetts Boston, MA

*Pursuant to 40 CFR 124.15(b)(3), if no comments requesting a change to the draft permit are received, the permit will become effective upon the date of signature

PART I

A.1. During the period beginning on the effective date and lasting through expiration, the permittee is authorized to discharge treated industrial and sanitary wastewater from outfall serial number 001 to the Taunton River. Such discharges shall be limited and monitored as specified below.								
EFFLUENT CHARACTERISTIC		EFFLUENT LIMITS					MONITORING REQUIREMENTS ³	
PARAMETER		AVERAGE <u>MONTHLY</u>	AVERAGE <u>WEEKLY</u>	AVERAGE MONTHLY	AVERAGE <u>WEEKLY</u>	MAXIMUM <u>DAILY</u>	MEASUREMENT <u>FREQUENCY</u>	SAMPLE <u>TYPE</u>
FLOW ²		****	*****	8.4 MGD	****	Report MGD	CONTINUOUS	RECORDER
FLOW ²		*****	*****	Report MGD	****	****	CONTINUOUS	RECORDER
CBOD ₅ ⁴ (April 1-Oct	tober 31)	1051 lbs/Day	1051 lbs/Day	15 mg/l	15 mg/l	Report mg/l	3/WEEK	24-HOUR COMPOSITE ⁵
BOD ₅ ⁴ (November 1	- March 31)	2102 lbs/Day	3153 lbs/Day	30 mg/l	45 mg/l	Report mg/l	3/WEEK	24-HOUR COMPOSITE ⁵
TSS ⁴ (April 1-Oc	tober 31)	1401 lbs/Day	1401 lbs/Day	20 mg/l	20 mg/l	Report mg/l	3/WEEK	24-HOUR COMPOSITE ⁵
TSS ⁴ (November	1 - March 31)	2102 lbs/Day	3153 lbs/Day	30 mg/l	45 mg/l	Report mg/l	3/WEEK	24-HOUR COMPOSITE ⁵
pH RANGE ¹		6.0 - 8.3 SU (SEE PERMIT PARAGRAPH I.A.1.b.)					1/DAY	GRAB
TOTAL RESIDUAL C	HLORINE ⁷	****	****	26 ug/l	****	44 ug/l	3/DAY	GRAB
FECAL COLIFORM ^{1,6}	5	****	*****	88 cfu/100 ml	****	260 cfu/100 ml	2/WEEK	GRAB
ENTEROCOCCI ^{1,6}		*****	*****	35 cfu/100 ml	****	276 cfu/100 ml	2/WEEK	GRAB
AMMONIA-NITROGE (June 1 - September 30)		Report lbs/Day	Report lbs/Day	1 mg/l	1 mg/l	2 mg/l	3/WEEK	24-HOUR COMPOSITE ⁵
AMMONIA-NITROGE (October 1 - May 31)	EN	Report lbs/Day	****	Report mg/l	****	Report mg/l	1/MONTH	24-HOUR COMPOSITE ⁵

Sampling Location: 24-hour composite sampling at head of aeration cascade; grab samples at foot of aeration cascade.

CONTINUED FROM PREVIOUS PAGE

A.1. During the period beginning the effective date and lasting through expiration, the permittee is authorized to discharge from treated effluent from outfall serial number **001** to Taunton River. Such discharges shall be limited and monitored as specified below.

EFFLUENT CHARACTERISTIC		EFFLUENT LIMITS				MONITORING REQUIREMENTS ³	
PARAMETER	AVERAGE MONTHLY	AVERAGE <u>WEEKLY</u>	AVERAGE <u>MONTHLY</u>	AVERAGE <u>WEEKLY</u>	MAXIMUM <u>DAILY</u>	MEASUREMENT <u>FREQUENCY</u>	SAMPLE <u>TYPE</u>
TOTAL NITROGEN ^{12, 13} (May 1 - October 31) TOTAL KJELDAHL NITROGEN TOTAL NITRATE TOTAL NITRITE	210 lbs/day Report lbs/day Report lbs/day Report lbs/day	****	3.0 mg/l Report mg/l Report mg/l Report mg/l	****	Report mg/l	3/WEEK	24-HOUR COMPOSITE
TOTAL NITROGEN ^{12, 13} (November 1 - April 30) TOTAL KJELDAHL NITROGEN TOTAL NITRATE TOTAL NITRITE	Report lbs/day Report lbs/day Report lbs/day Report lbs/day	****	Report mg/l Report mg/l Report mg/l Report mg/l	****	Report mg/l	1/WEEK	24-HOUR COMPOSITE
TOTAL PHOSPHORUS (April 1 - October 31)	Report lbs/day	****	Report mg/l	****	Report mg/l	1/WEEK	24-HOUR COMPOSITE ⁵
TOTAL RECOVERABLE COPPER ¹⁴	****	*****	0.008 mg/l	****	0.015 mg/l	1/MONTH	24-HOUR COMPOSITE ⁵
DISSOLVED OXYGEN (April 1 st -October 31 st)		NOT LE	ESS THAN 6.0 mg	g/l		1/DAY	GRAB
WHOLE EFFLUENT TOXICITY ^{8, 9, 10, 11}		Acute Chroni	$LC_{50} \ge 100\%$ c C-NOEC $\ge 29\%$			4/YEAR	24-HOUR COMPOSITE ⁵
Hardness ¹⁵	****	****	*****	*****	Report mg/l	4/YEAR	24-HR COMP
Ammonia Nitrogen as N ¹⁵	****	****	*****	*****	Report mg/l	4/YEAR	24-HR COMP
Total Recoverable Aluminum ¹⁵	*****	*****	*****	*****	Report mg/l	4/YEAR	24-HR COMP
Total Recoverable Cadmium ¹⁵	****	****	*****	*****	Report mg/l	4/YEAR	24-HR COMP
Total Recoverable Copper ¹⁵	****	****	*****	****	Report mg/l	4/YEAR	24-HR COMP
Total Recoverable Lead ¹⁵	*****	*****	*****	*****	Report mg/l	4/YEAR	24-HR COMP
Total Recoverable Nickel ¹⁵ Total Recoverable Zinc ¹⁵	*****	*****	*****	*****	Report mg/l Report mg/l	4/YEAR 4/YEAR	24-HR COMP 24-HR COMP

Footnotes:

- 1. Required for State Certification.
- 2. Report annual average, monthly average, and the maximum daily flow. The limit is an annual average, which shall be reported as a rolling average. The value will be calculated as the arithmetic mean of the monthly average flow for the reporting month and the monthly average flows of the previous eleven months.
- 3. Effluent sampling shall be of the discharge and shall be collected at the point specified on page 2. Any change in sampling location must be reviewed and approved in writing by EPA and MassDEP.

A routine sampling program shall be developed in which samples are taken at the same location, same time and same days of the week each month. Occasional deviations from the routine sampling program are allowed, but the reason for the deviation shall be documented in correspondence appended to the applicable discharge monitoring report.

All samples shall be tested using the analytical methods found in 40 CFR § 136, or alternative methods approved by EPA in accordance with the procedures in 40 CFR § 136.

- 4. Sampling required for influent and effluent.
- 5. 24-hour composite samples will consist of at least twenty-four (24) grab samples taken during one consecutive 24 hour period, either collected at equal intervals and combined proportional to flow or continuously collected proportionally to flow.
- 6. The monthly average limits for fecal coliform and enterococci are expressed as a geometric mean. Fecal coliform and enterococci monitoring shall be conducted concurrently with a total residual chlorine sample.
- 7. Total residual chlorine monitoring is required whenever chlorine is added to the treatment process (i.e. TRC sampling is not required if chlorine is not added for disinfection or other purpose). The limitations are in effect year-round.

The minimum level (ML) for total residual chlorine is defined as 20 ug/l. This value is the minimum level for chlorine using EPA approved methods found in the most currently approved version of <u>Standard Methods for the Examination of Water and Wastewater</u>, Method 4500 CL-E and G. One of these methods must be used to determine total residual chlorine. For effluent limitations less than 20 ug/l, compliance/non-compliance will be determined based on the ML. Sample results of 20 ug/l or less shall be reported as zero on the discharge monitoring report.

NPDES Permit No. MA0100897 Page 5 of 22

Chlorination and dechlorination systems shall include an alarm system for indicating system interruptions or malfunctions. Any interruption or malfunction of the chlorine dosing system that may have resulted in levels of chlorine that were inadequate for achieving effective disinfection, or interruptions or malfunctions of the dechlorination system that may have resulted in excessive levels of chlorine in the final effluent shall be reported with the monthly DMRs. The report shall include the date and time of the interruption or malfunction, the nature of the problem, and the estimated amount of time that the reduced levels of chlorine or dechlorination chemicals occurred.

8. The permittee shall conduct chronic and acute toxicity tests *four* times per year. The chronic test may be used to calculate the acute LC₅₀ at the 48 hour exposure interval. The permittee shall test the daphnid, <u>Ceriodaphnia dubia</u>, only. Toxicity test samples shall be collected during the months of February, May, August and November. The test results shall be submitted by the last day of the month following the completion of the test. The results are due March 31, June 30, September 30 and December 31, respectively. The chronic test must be performed in accordance with test procedures and protocols specified in **Attachment A** of this permit. The acute test must be performed in accordance with test procedures and protocols specified in **Attachment B** of this permit.

Test Dates Second Week in	Submit Results By:	Test Species	Acute Limit LC ₅₀	Chronic Limit C-NOEC
February May August November	March 31 June 30 September 30 December 31	<u>Ceriodaphnia</u> <u>dubia</u> (daphnid)	≥ 100%	≥29%

After submitting **one year** and a **minimum** of four consecutive sets of WET test results, all of which demonstrate compliance with the WET permit limits, the permittee may request a reduction in the WET testing requirements. The permittee is required to continue testing at the frequency specified in the permit until notice is received by certified mail from the EPA that the WET testing requirement has been changed.

- 9. The LC_{50} is the concentration of effluent which causes mortality to 50% of the test organisms. Therefore, a 100% limit means that a sample of 100% effluent (no dilution) shall cause no more than a 50% mortality rate.
- 10. C-NOEC (chronic-no observed effect concentration) is defined as the highest concentration of toxicant or effluent to which organisms are exposed in a life cycle or partial life cycle test which causes no adverse effect on growth, survival, or reproduction,

NPDES Permit No. MA0100897 Page 6 of 22

based on a statistically significant difference from dilution control, at a specific time of observation as determined from hypothesis testing. As described in the EPA *WET Method Manual EPA 821-R-02-013*, Section 10.2.6.2, all test results are to be reviewed and reported in accordance with EPA guidance on the evaluation of the concentration-response relationship. The "29% or greater" limit is defined as a sample which is composed of 29% (or greater) effluent, the remainder being dilution water.

- 11. If toxicity test(s) using receiving water as diluent show the receiving water to be toxic or unreliable, the permittee shall either follow procedures outlined in Attachment A (Toxicity Test Procedure and Protocol) Section IV., DILUTION WATER in order to obtain an individual approval for use of an alternate dilution water, or the permittee shall follow the <u>Self-Implementing Alternative Dilution Water Guidance</u>, which may be used to obtain automatic approval of an alternate dilution water, including the appropriate species for use with that water. This guidance is found in Attachment G of *NPDES Program Instructions for the Discharge Monitoring Report Forms (DMRs)*, which may be found on the EPA Region I web site at http://www.epa.gov/Region1/enforcementandassistance/dmr.html. If this guidance is revoked, the permittee shall revert to obtaining individual approval as outlined in Attachment A. Any modification or revocation to this guidance will be transmitted to the permittees. However, at any time, the permittee may choose to contact EPA-New England directly using the approach outlined in Attachment A.
- 12. The permittee shall operate the treatment facility to reduce the discharge of total nitrogen during the months of November to April to the maximum extent possible. All available treatment equipment in place at the facility shall be operated unless equal or better performance can be achieved in a reduced operational mode. The addition of a carbon source that may be necessary in order to meet the total nitrogen limit during the months of May to October is not required during the months of November to April.
- 13. The permittee shall comply with the 3.0 mg/l total nitrogen limit (and the optimization requirement of footnote 12) in accordance with the schedule contained in Section G below. Upon the effective date of the permit, and until the date specified in Section G below for compliance with the total nitrogen final limit of 3.0 mg/l, monitoring for total nitrogen shall be conducted once per week.
- 14. The minimum level (ML) for copper is defined as 3 ug/l. This value is the minimum level for copper using the Furnace Atomic Absorption analytical method (EPA Method 220.2). This method or other EPA-approved method with an equivalent or lower ML shall be used. Sampling results of 3 ug/l or less shall be reported as zero on the Discharge Monitoring Report.
- 15. For each whole effluent toxicity test the permittee shall report on the appropriate discharge monitoring report (DMR), the concentrations of the hardness, ammonia, aluminum, cadmium, copper, lead, nickel, and zinc found in the 100 percent effluent

NPDES Permit No. MA0100897 Page 7 of 22

sample. All these aforementioned chemical parameters shall be determined to at least the minimum quantification level shown in **Attachment A**. Also the permittee should note that all chemical parameter results must still be reported in the appropriate toxicity report.

Part I.A.1. (Continued)

- a. The discharge shall not cause a violation of the water quality standards of the receiving waters.
- b. The pH of the effluent shall not be less than 6.0 or greater than 8.3 at any time.
- c. The discharge shall not cause objectionable discoloration of the receiving waters.
- d. The effluent shall not contain a visible oil sheen, foam, or floating solids at any time.
- e. The permittee's treatment facility shall maintain a minimum of 85 percent removal of both total suspended solids and biochemical oxygen demand. The percent removal shall be based on monthly average values.
- f. The permittee shall minimize the use of chlorine while maintaining adequate bacterial control.
- g. The results of sampling for any parameter done in accordance with EPA approved methods above its required frequency must also be reported.
- h. If the average annual flow in any calendar year exceeds 80 percent of the facility's design flow, the permittee shall submit a report to MassDEP by March 31 of the following calendar year describing its plans for further flow increases and describing how it will maintain compliance with the flow limit and all other effluent limitations and conditions.
- 2. All POTWs must provide adequate notice to the Director of the following:
 - a. Any new introduction of pollutants into the POTW from an indirect discharger which would be subject to section 301 or 306 of the Clean Water Act if it were directly discharging those pollutants; and
 - b. Any substantial change in the volume or character of pollutants being introduced into that POTW by a source introducing pollutants into the POTW at the time of issuance of the permit.
 - c. For purposes of this paragraph, adequate notice shall include information on:

NPDES Permit No. MA0100897 Page 8 of 22

- (1) The quantity and quality of effluent introduced into the POTW; and
- (2) Any anticipated impact of the change on the quantity or quality of effluent to be discharged from the POTW.
- 3. Prohibitions Concerning Interference and Pass Through:
 - a. Pollutants introduced into POTW's by a non-domestic source (user) shall not pass through the POTW or interfere with the operation or performance of the works.
- 4. Toxics Control
 - a. The permittee shall not discharge any pollutant or combination of pollutants in toxic amounts.
 - b. Any toxic components of the effluent shall not result in any demonstrable harm to aquatic life or violate any state or federal water quality standard which has been or may be promulgated. Upon promulgation of any such standard, this permit may be revised or amended in accordance with such standards.
- 5. Numerical Effluent Limitations for Toxicants

EPA or MassDEP may use the results of the toxicity tests and chemical analyses conducted pursuant to this permit, as well as national water quality criteria developed pursuant to Section 304(a)(1) of the Clean Water Act (CWA), state water quality criteria, and any other appropriate information or data, to develop numerical effluent limitations for any pollutants, including but not limited to those pollutants listed in Appendix D of 40 CFR Part 122.

B. UNAUTHORIZED DISCHARGES

This permit authorizes discharges only from the outfall listed in Part I.A.1 and one CSO located on West Water Street, in accordance with the terms and conditions of this permit. Discharges of wastewater from any other point sources, including sanitary sewer overflows (SSOs), are not authorized by this permit and must be reported to EPA and MassDEP orally within 24 hours of the time the permittee becomes aware of the circumstances and a written submission shall also be provided within 5 days of the time the permittee becomes aware of the circumstances (Paragraph D.1.e of Part II of this permit).

Notification of SSOs to MassDEP shall be made on its SSO Reporting Form (which includes MassDEP Regional Office telephone numbers). The reporting form and instruction for its completion may be found on-line at <u>http://www.mass.gov/dep/water/approvals/surffms.htm#sso</u>.

C. OPERATION AND MAINTENANCE OF THE SEWER SYSTEM

NPDES Permit No. MA0100897 Page 9 of 22

Operation and maintenance of the sewer system shall be in compliance with the General Requirements of Part II and the following terms and conditions. The permittee is required to complete the following activities for the collection system which it owns:

1. Maintenance Staff

The permittee shall provide an adequate staff to carry out the operation, maintenance, repair, and testing functions required to ensure compliance with the terms and conditions of this permit. Provisions to meet this requirement shall be described in the Collection System O & M Plan required pursuant to Section C.5. below.

2. Preventive Maintenance Program

The permittee shall maintain an ongoing preventive maintenance program to prevent overflows and bypasses caused by malfunctions or failures of the sewer system infrastructure. The program shall include an inspection program designed to identify all potential and actual unauthorized discharges. Plans and programs to meet this requirement shall be described in the Collection System O & M Plan required pursuant to Section C.5. below.

3. Infiltration/Inflow

The permittee shall control infiltration and inflow (I/I) into the sewer system as necessary to prevent high flow related unauthorized discharges from their collection systems and high flow related violations of the wastewater treatment plant's effluent limitations. Plans and programs to control I/I shall be described in the Collection System O & M Plan required pursuant to Section C.5. below.

4. Collection System Mapping

Within 30 months of the effective date of this permit, the permittee shall prepare a map of the sewer collection system it owns (see page 1 of this permit for the effective date). The map shall be on a street map of the community, with sufficient detail and at a scale to allow easy interpretation. The collection system information shown on the map shall be based on current conditions and shall be kept up to date and available for review by federal, state, or local agencies. Such map(s) shall include, but not be limited to the following:

- a. All sanitary sewer lines and related manholes;
- b. All combined sewer lines, related manholes, and catch basins;
- c. All combined sewer regulators and any known or suspected connections between the sanitary sewer and storm drain systems (e.g. combination manholes);

NPDES Permit No. MA0100897 Page 10 of 22

- d. All outfalls, including the treatment plant outfall(s), CSOs, and any known or suspected SSOs, including stormwater outfalls that are connected to combination manholes;
- e. All pump stations and force mains;
- f. The wastewater treatment facility(ies);
- g. All surface waters (labeled);
- h. Other major appurtenances such as inverted siphons and air release valves;
- i. A numbering system which uniquely identifies manholes, catch basins, overflow points, regulators and outfalls;
- j. The scale and a north arrow; and
- k. The pipe diameter, date of installation, type of material, distance between manholes, and the direction of flow.
- 5. Collection System Operation and Maintenance Plan

The permittee shall develop and implement a Collection System Operation and Maintenance Plan.

- a. Within six (6) months of the effective date of the permit, the permittee shall submit to EPA and MassDEP:
 - (1) A description of the collection system management goals, staffing, information management, and legal authorities;
 - (2) A description of the collection system and the overall condition of the collection system including a list of all pump stations and a description of recent studies and construction activities; and
 - (3) A schedule for the development and implementation of the full Collection System O & M Plan including the elements in paragraphs b.1. through b.8. below.
- b. The full Collection System O & M Plan shall be completed, implemented and submitted to EPA and MassDEP within twenty-four (24) months from the effective date of this permit. The Plan shall include:
 - (1) The required submittal from paragraph 5.a. above, updated to reflect current information;
 - (2) A preventive maintenance and monitoring program for the collection system;
 - (3) Description of sufficient staffing necessary to properly operate and maintain the sanitary sewer collection system and how the operation and maintenance program is staffed;
 - (4) Description of funding, the source(s) of funding and provisions for funding sufficient for implementing the plan;

NPDES Permit No. MA0100897 Page 11 of 22

- (5) Identification of known and suspected overflows and back-ups, including manholes. A description of the cause of the identified overflows and back-ups, corrective actions taken, and a plan for addressing the overflows and back-ups consistent with the requirements of this permit;
- (6) A description of the permittee's programs for preventing I/I related effluent violations and all unauthorized discharges of wastewater, including overflows and by-passes and the ongoing program to identify and remove sources of I/I. The program shall include an inflow identification and control program that focuses on the disconnection and redirection of illegal sump pumps and roof down spouts;
- (7) An educational public outreach program for all aspects of I/I control, particularly private inflow; and
- (8) An <u>Overflow Emergency Response Plan</u> to protect public health from overflows and unanticipated bypasses or upsets that exceed any effluent limitation in the permit.
- 6. Annual Reporting Requirement

The permittee shall submit a summary report of activities related to the implementation of its Collection System O & M Plan during the previous calendar year. The report shall be submitted to EPA and MassDEP annually by March 31. The summary report shall, at a minimum, include:

- a. A description of the staffing levels maintained during the year;
- b. A map and a description of inspection and maintenance activities conducted and corrective actions taken during the previous year;
- c. Expenditures for any collection system maintenance activities and corrective actions taken during the previous year;
- d. A map with areas identified for investigation/action in the coming year;
- e. If treatment plant flow has reached 80% of its design flow (6.7 MGD) based on the annual average flow during the reporting year, or there have been capacity related overflows, submit a calculation of the maximum daily, weekly, and monthly infiltration and the maximum daily, weekly, and monthly inflow for the reporting year; and
- f. A summary of unauthorized discharges during the past year and their causes and a report of any corrective actions taken as a result of the unauthorized discharges reported pursuant to the Unauthorized Discharges section of this permit.
- 7. Alternate Power Source

In order to maintain compliance with the terms and conditions of this permit, the permittee shall provide an alternative power source(s) sufficient to operate the portion of

NPDES Permit No. MA0100897 Page 12 of 22

the publicly owned treatment works¹ it owns and operates.

D. SLUDGE CONDITIONS

- 1. The permittee shall comply with all existing federal and state laws and regulations that apply to sewage sludge use and disposal practices, including EPA regulations promulgated at 40 CFR Part 503, which prescribe "Standards for the Use or Disposal of Sewage Sludge" pursuant to Section 405(d) of the CWA, 33 U.S.C. § 1345(d).
- 2. If both state and federal requirements apply to the permittee's sludge use and/or disposal practices, the permittee shall comply with the more stringent of the applicable requirements.
- 3. The requirements and technical standards of 40 CFR Part 503 apply to the following sludge use or disposal practices.
 - a. Land application the use of sewage sludge to condition or fertilize the soil
 - b. Surface disposal the placement of sewage sludge in a sludge only landfill
 - c. Sewage sludge incineration in a sludge only incinerator
- 4. The requirements of 40 CFR Part 503 do not apply to facilities which dispose of sludge in a municipal solid waste landfill. 40 CFR § 503.4. These requirements also do not apply to facilities which do not use or dispose of sewage sludge during the life of the permit but rather treat the sludge (e.g. lagoons, reed beds), or are otherwise excluded under 40 CFR § 503.6.
- 5. The 40 CFR Part 503 requirements including the following elements:
 - General requirements
 - Pollutant limitations
 - Operational Standards (pathogen reduction requirements and vector attraction reduction requirements)
 - Management practices
 - Record keeping
 - Monitoring
 - Reporting

Which of the 40 CFR Part 503 requirements apply to the permittee will depend upon the use or disposal practice followed and upon the quality of material produced by a facility. The EPA Region 1 Guidance document, "EPA Region 1 - NPDES Permit Sludge

¹ As defined at 40 CFR §122.2, which references the definition at 40 CFR §403.3

Compliance Guidance" (November 4, 1999), may be used by the permittee to assist it in determining the applicable requirements.²

6. The sludge shall be monitored for pollutant concentrations (all Part 503 methods) and pathogen reduction and vector attraction reduction (land application and surface disposal) at the following frequency. This frequency is based upon the volume of sewage sludge generated at the facility in dry metric tons per year

less than 290	1/ year
290 to less than 1,500	1/quarter
1,500 to less than 15,000	6/year
15,000 +	1/month

Sampling of the sewage sludge shall use the procedures detailed in 40 CFR 503.8.

- 7. Under 40 CFR § 503.9(r), the permittee is a "person who prepares sewage sludge" because it "is … the person who generates sewage sludge during the treatment of domestic sewage in a treatment works …." If the permittee contracts with *another* "person who prepares sewage sludge" under 40 CFR § 503.9(r) i.e., with "a person who derives a material from sewage sludge" for use or disposal of the sludge, then compliance with Part 503 requirements is the responsibility of the contractor engaged for that purpose. If the permittee does not engage a "person who prepares sewage sludge," as defined in 40 CFR § 503.9(r), for use or disposal, then the permittee remains responsible to ensure that the applicable requirements in Part 503 are met. 40 CFR § 503.7. If the ultimate use or disposal method is land application, the permittee is responsible for providing the person receiving the sludge with notice and necessary information to comply with the requirements of 40 CFR Part 503 Subpart B.
- 8. The permittee shall submit an annual report containing the information specified in the 40 CFR Part 503 requirements (§ 503.18 (land application), § 503.28 (surface disposal), or § 503.48 (incineration)) by **February 19** (*see also* "EPA Region 1 NPDES Permit Sludge Compliance Guidance"). Reports shall be submitted to the address contained in the reporting section of the permit. If the permittee engages a contractor or contractors for sludge preparation and ultimate use or disposal, the annual report need contain only the following information:
 - a. Name and address of contractor(s) responsible for sludge preparation, use or disposal
 - b. Quantity of sludge (in dry metric tons) from the POTW that is transferred to the sludge contractor(s), and the method(s) by which the contractor will prepare and use or dispose of the sewage sludge.

² This guidance document is available upon request from EPA Region 1 and may also be found at: <u>http://www.epa.gov/region1/npdes/permits/generic/sludgeguidance.pdf</u>

E. INDUSTRIAL USERS AND PRETREATMENT PROGRAM

- 1. The permittee shall develop and enforce specific effluent limits (local limits) for Industrial User(s), and all other users, as appropriate, which together with appropriate changes in the POTW Treatment Plant's Facilities or operation, are necessary to ensure continued compliance with the POTW's NPDES permit or sludge use or disposal practices. Specific local limits shall not be developed and enforced without individual notice to persons or groups who have requested such notice and an opportunity to respond. Within 120 days of the effective date of this permit, the permittee shall prepare and submit a written technical evaluation to the EPA analyzing the need to revise local limits. As part of this evaluation, the permittee shall assess how the POTW performs with respect to influent and effluent of pollutants, water quality concerns, sludge quality, sludge processing concerns/inhibition, biomonitoring results, activated sludge inhibition, worker health and safety and collection system concerns. In preparing this evaluation, the permittee shall complete and submit the attached form (Attachment C) with the technical evaluation to assist in determining whether existing local limits need to be revised. Justifications and conclusions should be based on actual plant data if available and should be included in the report. Should the evaluation reveal the need to revise local limits, the permittee shall complete the revisions within 120 days of notification by EPA and submit the revisions to EPA for approval. The Permittee shall carry out the local limits revisions in accordance with EPA's Local Limit Development Guidance (July 2004).
- 2. The permittee shall implement the Industrial Pretreatment Program in accordance with the legal authorities, policies, procedures, and financial provisions described in the permittee's approved Pretreatment Program, and the General Pretreatment Regulations, 40 CFR 403. At a minimum, the permittee must perform the following duties to properly implement the Industrial Pretreatment Program (IPP):
 - a. Carry out inspection, surveillance, and monitoring procedures which will determine independent of information supplied by the industrial user, whether the industrial user is in compliance with the Pretreatment Standards. At a minimum, all significant industrial users shall be sampled and inspected at the frequency established in the approved IPP but in no case less than once per year and maintain adequate records.
 - b. Issue or renew all necessary industrial user control mechanisms within 90 days of their expiration date or within 180 days after the industry has been determined to be a significant industrial user.
 - c. Obtain appropriate remedies for noncompliance by any industrial user with any pretreatment standard and/or requirement.
 - d. Maintain an adequate revenue structure for continued implementation of the Pretreatment Program.

NPDES Permit No. MA0100897 Page 15 of 22

- 3. The permittee shall provide the EPA and MassDEP with an annual report describing the permittee's pretreatment program activities for the twelve (12) month period ending 60 days prior to the due date in accordance with 403.12(i). The annual report shall be consistent with the format described in Attachment D of this permit and shall be submitted no later than March 1 of each year.
- 4. The permittee must obtain approval from EPA prior to making any significant changes to the industrial pretreatment program in accordance with 40 CFR 403.18(c).
- 5. The permittee must assure that applicable National Categorical Pretreatment Standards are met by all categorical industrial users of the POTW. These standards are published in the Federal Regulations at 40 CFR 405 et. seq.
- 6. The permittee must modify its pretreatment program, if necessary, to conform to all changes in the Federal Regulations that pertain to the implementation and enforcement of the industrial pretreatment program. The permittee must provide EPA, in writing, within 180 days of this permit's effective date proposed changes, if applicable, to the permittee's pretreatment program deemed necessary to assure conformity with current Federal Regulations. At a minimum, the permittee must address in its written submission the following areas: (1) Enforcement response plan; (2) revised sewer use ordinances; and (3) slug control evaluations. The permittee will implement these proposed changes pending EPA Region I's approval under 40 CFR 403.18. This submission is separate and distinct from any local limits analysis submission described in Part I.E.1.

F. COMBINED SEWER OVERFLOWS (CSOs)

1. Effluent Limitations

During wet weather, the permittee is authorized to discharge storm water/wastewater from the combined sewer overflow located on West Water Street, subject to the following effluent limitations:

- a. The discharges shall receive treatment at a level providing Best Practicable Control Technology Currently Available (BPT), Best Conventional Pollutant Control Technology (BCT) to control and abate conventional pollutants and Best Available Technology Economically Achievable (BAT) to control and abate nonconventional and toxic pollutants. The EPA has made a Best Professional Judgment (BPJ) determination that BPT, BCT, and BAT for combined sewer overflow (CSO) control includes the implementation of Nine Minimum Controls (NMC) specified below and detailed further in Part I.F.2, "Nine Minimum Controls Minimum Implementation Levels" of this permit:
 - (1) Proper operation and regular maintenance programs for the sewer system

NPDES Permit No. MA0100897 Page 16 of 22

and the combined sewer overflows;

- (2) Maximum use of the collection system for storage;
- (3) Review and modification of the pretreatment program to assure CSO impacts are minimized;
- (4) Maximization of flow to the POTW for treatment;
- (5) Prohibition of dry weather overflows from CSOs;
- (6) Control of solid and floatable materials in CSOs;
- (7) Pollution programs that focus on contaminant reduction activities;
- (8) Public notification to ensure that the public receives adequate notification of CSO occurrences and impacts; and
- (9) Monitoring to effectively characterize CSO impacts and the efficacy of CSO controls.
- .b. Within 6 months of the effective date of this permit, the permittee shall submit to EPA updated documentation on its implementation of the Nine Minimum Controls. Implementation of the Nine Minimum Controls is required by the effective date of the permit. EPA and MassDEP consider that approvable documentation must include the minimum requirements set forth in Part I.F.2 of this permit and additional activities the permittee can reasonably undertake.
- c. The discharges shall not cause or contribute to violations of federal or state Water Quality Standards.
- 2. Nine Minimum Controls Minimum Implementation Levels
 - a. The permittee must implement the nine minimum controls in accordance with the documentation provided to EPA and MassDEP or as subsequently modified to enhance the effectiveness of the controls. This implementation must include the following controls plus other controls the permittee can reasonably undertake as set forth in the documentation.
 - b. Each CSO structure/regulator, pumping station and/or tidegate shall be routinely inspected, at a minimum of once per month, to insure that they are in good working condition and adjusted to minimize combined sewer discharges and tidal surcharging (NMC # 1, 2 and 4). The following inspection results shall be

NPDES Permit No. MA0100897 Page 17 of 22

recorded: the date and time of inspection, the general condition of the facility, and whether the facility is operating satisfactorily. If maintenance is necessary, the permittee shall record: the description of the necessary maintenance, the date the necessary maintenance was performed, and whether the observed problem was corrected. The permittee shall maintain all records of inspections for at least three years.

Annually, no later than April 30th, the permittee shall submit a certification to MassDEP and EPA which states that the previous calendar year's monthly inspections were conducted, results recorded, and records maintained.

MassDEP and EPA have the right to inspect any CSO related structure or outfall at any time without prior notification to the permittee.

- c. Discharges to the combined system of septage, holding tank wastes, or other material which may cause a visible oil sheen or containing floatable material are prohibited during wet weather when CSO discharges may be active (NMC # 3, 6, and 7).
- d. Dry weather overflows (DWOs) are prohibited (NMC # 5). All dry weather sanitary and/or industrial discharges from CSOs must be reported to EPA and MassDEP orally within 24 hours of the time the permittee becomes aware of the circumstances and a written submission shall also be provided within 5 days of the time the permittee becomes aware of the circumstances (Paragraph D.1.e of Part II of this permit).
- e. The permittee shall quantify and record all discharges from combined sewer outfalls (NMC # 9). Quantification may be through direct measurement or estimation. When estimating, the permittee shall make reasonable efforts, i.e. gauging or measurements, to verify the validity of the estimation technique. The following information must be recorded for each combined sewer outfall for each discharge event:
 - Estimated duration (hours) of discharge;
 - Estimated volume (gallons) of discharge;
 - National Weather Service precipitation data from the nearest gage where precipitation is available at daily (24-hour) intervals and the nearest gage where precipitation is available at one-hour intervals. Cumulative precipitation per discharge event shall be calculated.

The permittee shall maintain all records of discharges for at least six years after the effective date of this permit.

Annually, no later than April 30th, the permittee shall submit a report containing the required discharge monitoring information for all combined sewer discharges

NPDES Permit No. MA0100897 Page 18 of 22

during the previous calendar year.

f. The permittee shall install and maintain identification signs for all combined sewer outfall structures (NMC # 8). The signs must be located at or near the combined sewer outfall structures and easily readable by the public from the land and water. These signs shall be a minimum of 12 x 18 inches in size, with white lettering against a green background, and shall contain the following information:

CITY OF TAUNTON WET WEATHER SEWAGE DISCHARGE OUTFALL (discharge serial number)

Where easements over property not owned by the permittee must be obtained to meet this requirement, the permittee shall identify the appropriate landowners and obtain the necessary easements, to the extent practicable.

The permittee, to the extent feasible, shall place additional signs in languages other than English or add a universal wet weather sewage discharge symbol to existing signs based on notification from the EPA and the State or on the permittee's own good faith determinations that the primary language of a substantial percentage of the residents in the vicinity of a given outfall structure is not English.

3. Nine Minimum Controls Reporting Requirement

Annually, no later than April 30th, the permittee shall submit a report summarizing activities during the previous calendar year relating to compliance with the nine minimum controls including the required information on the frequency, duration, and volume of discharges from each CSO.

G. COMPLIANCE SCHEDULE

In order to comply with the permit limit for total nitrogen, the permittee shall take the following actions:

- 1. Within one year of the effective date of the permit, the Permittee shall submit to EPA and MassDEP a status report relative to the planning and design of the facilities necessary to achieve the total nitrogen permit limit.
- 2. Within two years of the effective date of the permit, the Permittee shall complete design of the facility improvements required to achieve the total nitrogen permit limit.

NPDES Permit No. MA0100897 Page 19 of 22

- 3. Within three years of the effective date of the permit, the Permittee shall initiate construction of the facility improvements required to achieve the total nitrogen permit limit.
- 4. Within four years of the effective date of the permit, the Permittee shall submit to EPA and MassDEP a status report relative to construction of the facility improvements required to achieve the total nitrogen permit limit.
- 5. Within fifty-four (54) months of the effective date of the permit, the Permittee shall complete construction of the facility improvements required to achieve the total nitrogen permit limit.
- 6. The permit limit shall go into effect sixty (60) months from the effective date of the permit.
- 7. The permittee shall notify EPA and MassDEP of its compliance or noncompliance with the requirements of this part in writing no later than 14 days after each interim or final date of compliance.

H. MONITORING AND REPORTING

- 1. For a period of one year from the effective date of the permit, the permittee may either submit monitoring data and other reports to EPA in hard copy form or report electronically using NetDMR, a web-based tool that allows permittees to electronically submit discharge monitoring reports (DMRs) and other required reports via a secure internet connection. Beginning no later than one year after the effective date of the permit, the permittee shall begin reporting using NetDMR, unless the facility is able to demonstrate a reasonable basis that precludes the use of NetDMR for submitting DMRs and reports. Specific requirements regarding submittal of data and reports in hard copy form and for submittal using NetDMR are described below:
 - a. Submittal of Reports Using NetDMR

NetDMR is accessed from: <u>http://www.epa.gov/netdmr</u>. Within one year of the effective date of this permit, the permittee shall begin submitting DMRs and reports required under this permit electronically to EPA using NetDMR, unless the facility is able to demonstrate a reasonable basis, such as technical or administrative infeasibility, that precludes the use of NetDMR for submitting DMRs and reports ("opt-out request").

DMRs shall be submitted electronically to EPA no later than the 15th day of the month following the completed reporting period. All reports required under the permit shall be submitted to EPA, including the MassDEP Monthly Operations and Maintenance Report, as an electronic attachment to the DMR. Once a

NPDES Permit No. MA0100897 Page 20 of 22

permittee begins submitting reports using NetDMR, it will no longer be required to submit hard copies of DMRs or other reports to EPA and will no longer be required to submit hard copies of DMRs to MassDEP. However, permittees shall continue to send hard copies of reports other than DMRs (including Monthly Operation and Maintenance Reports) to MassDEP until further notice from MassDEP.

b. Submittal of NetDMR Opt-Out Requests

Opt-out requests must be submitted in writing to EPA for written approval at least sixty (60) days prior to the date a facility would be required under this permit to begin using NetDMR. This demonstration shall be valid for twelve (12) months from the date of EPA approval and shall thereupon expire. At such time, DMRs and reports shall be submitted electronically to EPA unless the permittee submits a renewed opt-out request and such request be approved by EPA. All opt-out requests should be sent to the following addresses:

<u>Attn: NetDMR Coordinator</u> U.S. Environmental Protection Agency, Water Technical Unit 5 Post Office Square, Suite 100 (OES04-4) Boston, MA 02109-3912

And

Massachusetts Department of Environmental Protection Surface Water Discharge Permit Program 627 Main Street, 2nd Floor Worcester, Massachusetts 01608

c. Submittal of Reports in Hard Copy Form

Monitoring results shall be summarized for each calendar month and reported on separate hard copy Discharge Monitoring Report Form(s) (DMRs) postmarked no later than the 15th day of the month following the completed reporting period. All reports required under this permit, including MassDEP Monthly Operation and Maintenance Reports, shall be submitted as an attachment to the DMRs. Signed and dated originals of the DMRs, and all other reports or notifications required herein or in Part II shall be submitted to the Director at the following address:

U.S. Environmental Protection Agency Water Technical Unit (OES04-SMR) 5 Post Office Square - Suite 100 Boston, MA 02109-3912

NPDES Permit No. MA0100897 Page 21 of 22

Duplicate signed copies of all reports or notifications required above shall be submitted to the State at the following addresses:

MassDEP – Southeast Region Bureau of Resource Protection (Municipal) 20 Riverside Drive Lakeville, MA 02347

Copies of toxicity tests and nitrogen optimization reports only to:

Massachusetts Department of Environmental Protection Surface Water Discharge Permit Program 627 Main Street, 2nd Floor Worcester, Massachusetts 01608

Any verbal reports, if required in **Parts I** and/or **II** of this permit, shall be made to both EPA-New England and to MassDEP.

I. STATE PERMIT CONDITIONS

- 1. This authorization to discharge includes two separate and independent permit authorizations. The two permit authorizations are (i) a federal National Pollutant Discharge Elimination System permit issued by the U.S. Environmental Protection Agency (EPA) pursuant to the Federal Clean Water Act, 33 U.S.C. §§1251 et seq.; and (ii) an identical state surface water discharge permit issued by the Commissioner of the Massachusetts Department of Environmental Protection (MassDEP) pursuant to the Massachusetts Clean Waters Act, M.G.L. c. 21, §§ 26-53, and 314 C.M.R. 3.00. All of the requirements contained in this authorization, as well as the standard conditions contained in 314 CMR 3.19, are hereby incorporated by reference into this state surface water discharge permit.
- This authorization also incorporates the state water quality certification issued by MassDEP under § 401(a) of the Federal Clean Water Act, 40 C.F.R. 124.53, M.G.L. c. 21, § 27 and 314 CMR 3.07. All of the requirements (if any) contained in MassDEP's water quality certification for the permit are hereby incorporated by reference into this state surface water discharge permit as special conditions pursuant to 314 CMR 3.11.
- 3. Each agency shall have the independent right to enforce the terms and conditions of this permit. Any modification, suspension or revocation of this permit shall be effective only with respect to the agency taking such action, and shall not affect the validity or status of this permit as issued by the other agency, unless and until each agency has concurred in writing with such modification, suspension or revocation. In the event any portion of this permit is declared invalid, illegal or otherwise issued in violation of state law such permit shall remain in full force and effect under federal law as a NPDES Permit issued by the

NPDES Permit No. MA0100897 Page 22 of 22

U.S. Environmental Protection Agency. In the event this permit is declared invalid, illegal or otherwise issued in violation of federal law, this permit shall remain in full force and effect under state law as a permit issued by the Commonwealth of Massachusetts.

UNITED STATES ENVIRONMENTAL PROTECTION AGENCY NEW ENGLAND - REGION I 5 POST OFFICE SQUARE, SUITE 100 BOSTON, MASSACHUSETTS 02109

FACT SHEET

DRAFT NATIONAL POLLUTANT DISCHARGE ELIMINATION SYSTEM (NPDES) PERMIT TO DISCHARGE TO WATERS OF THE UNITED STATES

NPDES PERMIT NO: MA0100897

NAME AND ADDRESS OF APPLICANT:

The City of Taunton Department of Public Works 90 Ingell Street Taunton, MA 02780-3507

NAME AND ADDRESS OF FACILITY WHERE DISCHARGE OCCURS:

Taunton Wastewater Treatment Plant (WWTP) 825 West Water Street Taunton, MA 02780

The municipalities of Raynham and Dighton are co-permittees for specific activities required by the permit, as set forth in Section VIII of this Fact Sheet and Sections 1.B and 1.C. of the Draft Permit. The responsible municipal departments are:

Town of Raynham Sewer Dept	Town of Dighton Sewer Dept
416 Titicut Road	P.O. Box 229
Raynham, MA 02767	North Dighton, MA 02764

RECEIVING WATER: Taunton River (Taunton River Basin - MA62-02)

CLASSIFICATION: Class SB – Shellfishing (R) and CSO

TABLE OF CONTENTS

I.	PROPOSED ACTION, TYPE OF FACILITY AND DISCHARGE LOCATION	. 3
II.	DESCRIPTION OF DISCHARGE	
III.	RECEIVING WATER DESCRIPTION	. 3
IV.	LIMITATIONS AND CONDITIONS	
V.	PERMIT BASIS: STATUTORY AND REGULATORY AUTHORITY	
VI.	EXPLANATION OF THE PERMIT'S EFFLUENT LIMITATIONS	
A.	TREATMENT PROCESS AND COLLECTION SYSTEM DESCRIPTION	. 5
B.	DERIVATION OF EFFLUENT LIMITATIONS	
1.	Available Dilution	
2.	Flow	
3.	Conventional Pollutants	
4.	Dissolved Oxygen (DO) and Total Residual Chlorine	11
5.	Total Nitrogen	12
6.	Ammonia-Nitrogen	
7.	Phosphorus	
8.		
VII.	INDUSTRIAL PRETREATMENT PROGRAM	
VIII.	OPERATION AND MAINTENANCE OF THE SEWER SYSTEM	
IX.	COMBINE SEWER OVERFLOWS	39
Х.	SLUDGE INFORMATION AND REQUIREMENTS	41
XI.	UNAUTHORIZED DISCHARGES	
XII.	ENDANGERED SPECIES ACT	
XIII.	ESSENTIAL FISH HABITAT	
XIV.	MONITORING AND REPORTING	
XV.	STATE PERMIT CONDITIONS	
XVI.	GENERAL CONDITIONS	
	STATE CERTIFICATION REQUIREMENTS	
XVIII.	COMMENT PERIOD, HEARING REQUESTS, AND PROCEDURES FOR FINA	
	DECISIONS	
XIX.	EPA CONTACT	45

Fact Sheet Attachments:

Figure 1. Location Map

Figure 2. Flow process

Table 1. DMR data

Table 11. Metals Effluent Data and Criteria Calculations

Attachment A. LOADEST analysis description

Attachment B. Nitrogen Attenuation

Attachment C. EPA Region 1 NPDES Permitting Approach for Publicly Owned Treatment Works that Include Municipal Satellite Sewage Collection Systems

Attachment D. Endangered Species Act Assessment

I. PROPOSED ACTION, TYPE OF FACILITY AND DISCHARGE LOCATION

The above named applicant has applied to the U.S. Environmental Protection Agency for the reissuance of its National Pollutant Discharge Elimination System (NPDES) permit to discharge into the designated receiving water. The current permit became effective on March 27, 2001. The permit expired on March 27, 2006 and has been administratively continued pursuant to 40 C.F.R. 122.6.

A draft permit was placed on public notice in 2007. Upon reviewing the public comments received on the draft permit, EPA determined that substantial new questions had been raised regarding the need for nutrient limits in the permit. EPA has conducted further research and analysis regarding the setting of nutrient limits for this facility, and has developed a new draft permit for the Taunton Wastewater Treatment Plant (WWTP) containing nutrient limits as well as new collection system operation and maintenance requirements, changes to the indicator organism for bacteria limits, and other changes. Given the need to update a number of provisions to reflect changes in standard permit language, as well as the time that has passed since the first draft, EPA is issuing a complete new draft permit and is accepting public comment on all aspects of the draft permit. This new draft permit supersedes the 2007 draft and all comments on the 2007 draft are also superseded. New comments must be filed during this public comment period for those comments to be addressed in the issuance of the Final Permit.

The Taunton WWTP is an advanced secondary treatment plant that is currently authorized to discharge a flow of 8.4 mgd. The treatment plant discharges to the Taunton River (Outfall 001). There is one combined sewer overflow (CSO) that also discharges to the Taunton River (Outfall 004). The locations of the outfalls are shown on Figure 1.

The treatment plant and Taunton collection system are owned by the City of Taunton and are currently operated under contract by Veolia Water (formerly PSG/USFilter). Veolia submitted the application for renewal of the NPDES permit as required by 40 CFR §122.22(b). The City shall be the sole permittee for the treatment plant and CSO discharge, <u>as of this permit</u> reissuance, consistent with other contract operated publicly owned treatment works (POTWs). The Towns of Raynham and Dighton shall be co-permittees for their collection systems that discharge to the Taunton WWTP.

II. DESCRIPTION OF DISCHARGE

Quantitative descriptions of the discharge in terms of significant effluent parameters based on recent discharge monitoring reports (DMRs) for June 2010 through June 2012 may be found in Fact Sheet Table 1 (attached).

III. RECEIVING WATER DESCRIPTION

The Taunton WWTP discharges to segment MA62-02 of the Taunton River, extending from the Rte 24 Bridge to the Berkley Bridge in Dighton/Berkley. The Massachusetts Surface Water Quality Standards (MA SWQS) at 314 CMR 4.06 – Table 18 classify this segment of the River as Class SB-Shellfishing (R) and CSO.

Class SB - These waters are designated as a habitat for fish, other aquatic life and wildlife and for primary and secondary contact recreation. In approved areas they shall be suitable for shellfish harvesting with depuration (Restricted Shellfish Areas). These waters shall have consistently good aesthetic value. (314 CMR 4.05(4)(b))

Restricted shellfishing areas are designated as "(R)". These waters are subject to more stringent regulation in accordance with the rules and regulations of the Massachusetts Division of Marine Fisheries pursuant to M.G.L. c. 130, § 75. These include applicable criteria of the National Shellfishing Sanitation Program. (314 CMR 4.06(1)(d)5)

CSO - (314 CMR 4.06(1)(d)11) These waters are identified as impacted by the discharge of combined sewer overflows in the classification tables in 314 CMR 4.06(3). Overflow events may be allowed by the permitting authority without a variance or partial use designation provided that:

a. an approved facilities plan under 310 CMR 41.25 provides justification for the overflows;

b. the Masssachusetts Department of Environmental Protection (MassDEP or the Department) finds through a use attainability analysis, and EPA concurs, that achieving a greater level of CSO control is not feasible for one of the reasons specified at 314 CMR 4.03(4);

c. existing uses and the level of water quality necessary to protect the existing uses shall be maintained and protected; and

d. public notice is provided through procedures for permit issuance and facility planning under M.G.L. c. 21, §§ 26 through 53 and regulations promulgated pursuant to M.G.L.c. 30A. In addition, the Department will publish a notice in the *Environmental Monitor*. Other combined sewer overflows may be eligible for a variance granted through permit issuance procedures. When a variance is not appropriate, partial use may be designated for the segment after public notice and opportunity for a public hearing in accordance with M.G.L. c. 30A.

No variance or use attainability analysis has been submitted or approved, so CSO discharges must comply with all applicable water quality standards.

The current permit incorrectly lists the Taunton River segment at the point of discharge as Class B (freshwater). The draft permit corrects this error. Effluent limitations for fecal coliform and total copper have been made more stringent based on the SB criteria.

The Massachusetts 2010 303(d) list (Category 5 of the Year 2010 Integrated List of Waters) lists this segment of the Taunton River, Segment MA62-02, as impaired due to pathogens. The segments of the River downstream of this segment, to the mouth of the River at the Braga Bridge in Fall River, are listed as impaired for pathogens and organic enrichment/low dissolved oxygen. Mount Hope Bay, which receives the discharge of the Taunton River, is listed as impaired for fishes bioassessments, total nitrogen, dissolved oxygen, temperature, fecal coliform and chlorophyll-a.

IV. LIMITATIONS AND CONDITIONS

The effluent limitations and monitoring requirements may be found in the draft NPDES permit.

V. PERMIT BASIS: STATUTORY AND REGULATORY AUTHORITY

The Clean Water Act (the "CWA") prohibits the discharge of pollutants to waters of the United States without an NPDES permit unless such a discharge is otherwise authorized by the Act. A NPDES permit is used to implement technology-based and water quality-based effluent limitations as well as other requirements including monitoring and reporting. This draft NPDES permit was developed in accordance with statutory and regulatory authorities established pursuant to the Act. The regulations governing the NPDES program are found in 40 CFR Parts 122, 124 and 125.

Under Section 301(b)(1)(B) of the CWA, POTWs are required to achieve technology-based effluent limitations based upon secondary treatment. The secondary treatment requirements are set forth in 40 CFR Part 133 and define secondary treatment as an effluent achieving specific limitations for biochemical oxygen demand (BOD₅), total suspended solids (TSS), and pH.

Under Section 301(b)(1)(C) of the CWA, discharges are subject to effluent limitations based on water quality standards. The MA SWQS, 314 CMR 4.00, include requirements for the regulation and control of toxic constituents and also require that EPA criteria, established pursuant to Section 304(a) of the CWA, shall be used unless a site specific criteria is established. Massachusetts regulations similarly require that its permits contain limitations which are adequate to assure the attainment and maintenance of the water quality standards of the receiving waters as assigned in the MA SWQS, 314 CMR 4.00. See 314 CMR 3.11(3). Additionally, under 40 CFR. § 122.44 (d)(1)(i), "Limitations must control all pollutants or pollutant parameters which the Director determines are or may be discharged at a level which will cause, have the reasonable potential to cause, or contribute to an excursion above any state water quality standard."

VI. EXPLANATION OF THE PERMIT'S EFFLUENT LIMITATIONS

A. TREATMENT PROCESS AND COLLECTION SYSTEM DESCRIPTION

The Taunton WWTP is engaged in the collection and treatment of municipal wastewater, including industrial wastewater from 12 non-categorical significant industrial users and 10 categorical industrial users (including a semiconductor manufacturer, battery manufacturer and metal finishers). This is a smaller number than noted in the previous draft permit as a number of industrial users have closed since the last draft permit was issued, including several metal finishers. The facility provides advanced treatment and single stage ammonia-nitrogen removal. Figure 2. The wastewater treatment processes are as follows:

At the headworks, wastewater passes through one of two mechanically cleaned bar screens or a bypass bar rack. Lime is added for pH control and flocculation. After screening, the wastewater passes through a distribution structure and then to one of three primary settling tanks. Grit is removed by pumping primary sludge to a cyclone degritter. After settling, the flow continues on

NPDES No. MA0100897 Fact Sheet

through one of two parallel treatment trains. Each treatment train, or "Battery," consists of a bank of three aeration tanks and two secondary settling tanks. Battery 2 is twice the size of Battery 1 and the flow is split approximately 2/3 to 1/3, with adjustments depending on treatment performance. After settling, the recombined flow is sent to the chlorine contact chamber where it is disinfected with the flow paced addition of liquid hypochlorite and dechlorinated with bisulfate. Defoamer is added for suppression of foam at the discharge. The effluent passes through a reaeration cascade to a 36-inch pipe leading to a headwall on the bank of the Taunton River. Sludge is dewatered by centrifuge and is sent for co-disposal at the Taunton Municipal Sanitary Landfill.

The treatment process described reflects a treatment plant rehabilitation and upgrade project completed in 2004. The rehabilitation and upgrade included the construction of increased pumping capacity, conversion of the activated sludge aeration facilities from pure oxygen to air, addition of two new aeration tanks, replacement of the influent screens, and rehabilitation of the primary clarifiers.

The sewage collection system is partially combined, with over 150 miles of sewer and 20 pump stations in the municipalities of Taunton, Raynham, Dighton and Norton. Table 2 below shows the number of households served in each municipality.

Tuble 21 Communities bei ve	4
Town	Households served by WWTP
Taunton	13,000
Raynham	4,120
Dighton	560
Norton	40

Table 2. Communities served

Some of the collection system is over 100 years old, and is subject to large amounts of inflow and infiltration. As of 2006, at least 300 manhole covers in the system had holes drilled in them so that they act as catch basins during storm events, and an additional 33 manholes had combined drainage and sanitary pipelines in the same structure (August 28, 2006 letter from Veolia Water). This results in high peak flows under wet weather conditions. The highest maximum daily flow reported by the facility since 2001 is 21.8 million gallons per day (MGD), recorded in October 2005; the facility also exceeded 20 MGD in maximum daily flow in April 2010 (20.7 MGD).

Pursuant to an Administrative Order (AO) issued by EPA (EPA AO Docket No. 08-042) in September, 2008 and a MassDEP Administrative Consent Order from April 2005, the permittee has undertaken a seven phase program to address high priority improvements required for the collection system, including manhole repairs and rehabilitation, sewer and service lateral line replacement and/or relining, and private inflow source elimination. According to the permittee's 2010 Inflow/Infiltration Report, the City has removed 4.49 MGD of inflow and infiltration from the system from 2005 to 2010. An overall reduction in flows is confirmed by the facility's DMR data: twelve month average flow ranged between 7.4 and 9.1 MGD in 2004-05 as compared to a range of 6.5 to 7.6 MGD in 2010-11. Work remains to be done, however, as indicated by continued high peak flows in wet weather (e.g April 2010 maximum daily flow of 20.7 mgd).

NPDES No. MA0100897 Fact Sheet

There is one remaining combined sewer overflow (CSO) on West Water Street, Outfall 004. Pursuant to the 2008 AO, the City is required to continue working on improving its collection system and to evaluate its ability to eliminate the CSO outfall through the collection system improvements. If the collection system improvements by themselves will not eliminate the CSO outfall, the AO requires that the City submit a plan and schedule for additional options; the target elimination date set in the AO is October 2013.

The City has also prepared a comprehensive wastewater management plan (CWMP) as required by the 2005 MassDEP order, and has submitted a Draft Environmental Impact Report (DEIR). The Secretary of the Executive Office of Environmental Affairs (EOEA) issued a Certificate on the DEIR on October 30, 2009 (EOEA No. 13897), and the City is currently completing the Final Environmental Impact Report. As described in the DEIR, the City proposes to expand its sewer system to encompass an additional 14 priority needs areas throughout the city that are currently served by on-site wastewater disposal systems, involving the expansion of the wastewater collection system, an upgrade of the WWTP for nutrient control and future flow capacity, and implementation of a plan to eliminate the CSO. The project would require the expansion of the wastewater treatment plant to a design flow of 10.2 MGD to handle the wastewater from the priority needs areas, future infill development within existing areas and projected additional inter-municipal flows.

B. DERIVATION OF EFFLUENT LIMITATIONS

1. Available Dilution

Water quality based limitations are established with the use of a calculated available dilution. Title 314 CMR 4.03(3)(a) requires that effluent dilution be calculated based on the receiving water 7Q10. The 7Q10 is the lowest observed mean river flow for 7 consecutive days, recorded over a 10 year recurrence interval. Additionally, the plant design flow is used to calculate available effluent dilution.

The plant design flow used to calculate the dilution factor for the current permit was 8.4 mgd (13.0 cfs). The City in its application requested that a design flow of 9 MGD be used, consistent with estimates made by its consultant that the current upgraded treatment plant capacity would be 9 MGD. Because this design flow has not received final state approval, and because such an increase would not be consistent with MassDEP's antidegradation regulations, we have used 8.4 MGD in our calculations. A further discussion of this decision follows in the <u>Flow</u> section.

The nearest USGS river gage station to the discharge is located near Bridgewater (USGS Station No. 01108000). The 7Q10 flow at the Taunton Treatment Plant has been calculated using the 7Q10 flow at the Bridgewater gage and adjusting it based on drainage area. The 7Q10 for the Taunton River at the Bridgewater gaging station is 22.9 cfs, using daily flow data from 1931 to 2002. The drainage area at the gage is 261 square miles. The drainage area at the Taunton WWTP is about (360) square miles, per the USGS Taunton River Gazetteer.

Using drainage area ratios the 7Q10 at the POTW is $22.9 \times 360/261 = 31.6$ cfs.

The dilution factor for the Taunton WWTP can then be calculated using the following equation.

```
Dilution Factor = Daily average design effluent flow + river flow (7Q10)
Daily average design effluent flow
```

(13.0 cfs + 31.6 cfs) / 13.0 cfs = 3.4

2. Flow

The draft permit continues the flow limit in the current permit of 8.4 mgd. Flow is to be measured continuously. The permittee shall report the annual average monthly flow using the annual rolling average method (See Permit Footnote 2). The monthly average and maximum daily flow shall also be reported.

As described earlier, the permittee has requested that the flow limit be increased to 9 MGD based in the estimate of design flow made by its consultant. EPA will not consider that request until the State has approved a design flow pursuant to its antidegradation policy. As the permittee is subject to the SRF process, the State does not anticipate approving any increase in design flow until the permittee has completed the Environmental Impact Report (EIR) for its CWMP and received an EOEA certificate. Mass DEP, *Implementation Procedures for the Antidegradation Provisions of the Massachusetts Surface Water Quality Standards*, 314 CMR 4.00 (10/21/09). The permittee has completed a draft EIR and is currently preparing a final EIR.

Additionally, any increase in authorized flow and increase in pollutant discharge can only be authorized in compliance with water quality standards, including antidegradation. As has been shown previously, the Taunton River and Mount Hope Bay are not currently attaining water quality standards. The reach of the Taunton River immediately below the Taunton WWTP discharge is impaired for pathogens, and the lower reaches of the Taunton River are impaired for pathogens and organic enrichment/low dissolved oxygen. Mount Hope Bay is impaired for fishes bioassessments, total nitrogen, dissolved oxygen, temperature, fecal coliform and chlorophyll-a.

The Taunton WWTP discharge is only one source of pollutants to a waterbody receiving numerous municipal discharges, industrial discharges, and nonpoint source discharges, which all contribute to the noted water quality violations. In the absence of a TMDL or other water quality information, EPA does not believe that an increase in any pollutant loads to this watershed can be authorized, particularly for pollutants causing the noted water quality impairments. Table 3 lists the wastewater discharges to the Taunton River and its tributaries.

NPDES No. MA0100897 Fact Sheet

Table 5. Wastewater Treatment Flants discharging to Faunton River Watersheu							
Discharger	River or Tributary	Flow in MGD*					
SOMERSET WPCF	TAUNTON RIVER	4.2					
TAUNTON WWTP	TAUNTON RIVER	8.4					
OAK POINT HOMES	TAUNTON RIVER	0.185					
EAST BRIDGEWATER SCHOOLS	TRIBUTARY BROOK TO TAUNTON	0.012					
DIGHTON-REHOBOTH SCHOOL	SEGREGANSET RIVER	0.01					
MCI-BRIDGEWATER WPCF	SAW MILL BROOK TO TAUNTON	0.55					
MIDDLEBOROUGH WPCF	NEMASKET RIVER	2.16					
WHEATON COLLEGE	RUMFORD RIVER	0.12					
BRIDGEWATER WWTF	TOWN RIVER	1.44					
BROCKTON AWTF	SALISBURY PLAIN RIVER	18.0					
MANSFIELD WPCF	THREE MILE RIVER	3.14					
	Total	≈ 40. MGD					

*MGD-million gallons per day – design flow

As noted earlier, the 7Q10 flow of the Taunton River upstream of the Taunton WWTP is 31.6 cfs (20 MGD). Design flows for facilities upstream of Taunton total approximately 27MGD (total design flows in Table minus Taunton and Somerset). While the actual wastewater discharge volume during critical low flow periods will be lower than the design discharge volume, it is clear that this is an effluent dominated watershed.

3. Conventional Pollutants

<u>Biochemical Oxygen Demand (BOD₅) and Carbonaceous Biochemical Oxygen Demand</u> (<u>CBOD₅</u>) – Limits for BOD₅ and CBOD₅ are the same as in the current permit. POTWs are subject to the secondary treatment requirements set forth at 40 CFR Part 133. The permit alternates BOD₅ and CBOD₅ limits seasonally.

For November through March the standard secondary treatment requirements for BOD₅ (30 mg/l avg monthly; 45 mg/l avg weekly) apply based on the requirements set forth at 40 CFR §§ 133.102(a)(1), (2), (3), and 40 CFR § 122.45(f).

For April through October, the permit contains more stringent water quality based limitations for CBOD₅. The limits are an average monthly concentration of 15 mg/l, and a weekly average concentration of 15 mg/l, with accompanying mass limitations. These were established by the MassDEP as a wasteload allocation for BOD₅. These limits are more stringent than those required in 40 CFR § 133.102(a)(4).

The permit utilizes $CBOD_5$ seasonally as the measure of oxygen demand due to high nitrogenous oxygen demand in the effluent during the summer nitrifying season, as allowed under 40 CFR § 133.102(a)(4). The CBOD₅ test reduces the interference from nitrogenous compounds that would otherwise make accurate assessment of the organic (carbonaceous) oxygen demand impossible. The use of CBOD₅ instead of BOD₅ is not necessary in the colder season as the facility discontinues the nitrifying process, making the use the CBOD₅ tests unnecessary.

<u>Total Suspended Solids</u> (TSS) - Limits for TSS are the same as in the current permit. The draft permit includes average monthly and average weekly TSS limitations that are based on

NPDES No. MA0100897 Fact Sheet

secondary treatment requirements set forth at 40 CFR §§ 133.102(b)(1), (2), and (3), and 40 CFR § 122.45(f) for November through March. For April through October, the TSS limits are based on the wasteload allocation. The maximum daily concentration shall continue to be reported.

The mass limitations for BOD₅, CBOD₅, and TSS are based on the 8.4 mgd design flow. Average monthly and average weekly TSS mass limits (lbs per day) are required under 40 CFR §122.45(f).

CBOD₅, BOD₅, and TSS Mass Loading Calculations:

Calculations of maximum allowable loads for average monthly BOD₅ and TSS are based on the following equation:

 $L = C \times 8.4 \times 8.34$

L = Maximum allowable load in lbs/day.
C = Maximum allowable effluent concentration for reporting period in mg/l.
Reporting periods are average monthly and weekly and daily maximum.
8.4 = Design flow of facility
8.34 = Factor to convert effluent concentration in mg/l and design flow in mgd to lbs/day.

(Concentration limit) [45] X 8.34 (Constant) X 8.4 (design flow) = 3,152 lb/day (Concentration limit) [30] X 8.34 (Constant) X 8.4 (design flow) = 2,102 lb/day (Concentration limit) [20] X 8.34 (Constant) X 8.4 (design flow) = 1,401 lb/day (Concentration limit) [15] X 8.34 (Constant) X 8.4 (design flow) = 1,051 lb/day

<u>Eighty-Five Percent (85%) BOD₅ and TSS Removal</u> - the provisions of 40 CFR 133.102(a)(3), require that the 30 day average percent removal for BOD₅ and TSS be not less than 85%.

<u>Eighty-Five Percent (85%) CBOD₅ Removal</u> - the provisions of 40 CFR §133.102(a)(4)(iii), require that the 30 day average percent removal for CBOD₅ be not less than 85%.

<u>pH</u> - The draft permit includes pH limitations required as a condition of state certification, that are protective of pH standards set forth at 314 CMR 4.05(4)(b)(3), for Class SB waters.

The biological nitrification process uses alkalinity, which tends to lower the pH of wastewater leaving the activated sludge process. Lime is added to supplement alkalinity during the nitrification season, but there are still occasional periods when the pH is depressed below 6.5 SU. The MassDEP has stated that a permitted pH range of 6.0-8.5 SU is protective of State water quality standards, and this range has been included in the draft permit. These pH limits are more stringent than those required under 40 CFR § 133.102(c). The monitoring frequency remains once (1) per day.

<u>Bacteria</u> – The MA SWQS include criteria for two bacterial indicators for Class SB waters. Fecal coliform bacteria are applicable in water designated for shellfishing and enterococci criteria have been established to protect recreational uses. Criteria for enterococci were first promulgated for

S. Exh. 32 NPDES No. MA0100897 Fact Sheet

Massachusetts coastal waters by EPA on November 16, 2004 (see 40 CFR 131.41). Massachusetts subsequently adopted enterococci criteria for marine waters into its water quality standards that were approved by EPA on September 19, 2007. Given the location of this discharge, the draft permit includes permit limitations for both bacterial indicators.

The fecal coliform criteria for SB water designated for shellfishing require that the median or geometric mean most probable number (MPN) not exceed 88 organisms/100 ml, and that no more than 10% of the samples may exceed an MPN of 260/100 ml. The draft permit includes a monthly average (geometric mean) effluent limit of 88 MPN and a maximum daily limit of 260 MPN.

The enterococci criteria require that no single sample exceed 104 colonies per 100 ml and that geometric mean of all samples taken within the most recent six months based on a minimum of five samples shall not exceed 35 colonies per 100 ml. MassDEP views the use of the 90% upper confidence level of 276 cfu/100ml as appropriate for setting the maximum daily limit for enterococci in the draft permit. Therefore EPA has established a monthly average (geometric mean) effluent limit of 35 cfu/100ml and daily maximum effluent limit of 276 cfu/100ml for enterococci in the draft permit in order to ensure that the discharge does not cause or contribute to exceedances of the MA SWQS found at 314 CMR 4.05 (4)(a)4b.

Sampling is required three times per week. Colony forming units (CFU) are determined by membrane filter methods and MPN units are determined by most probable number methods. Both methods and units are acceptable.

Disinfection is currently required year-round as determined by the MassDEP due to the designation of the receiving water for shellfishing and the location of the Aquaria desalinization plant in Dighton, downstream of the Taunton WWTP discharge. The year round disinfection requirement shall remain in the draft permit.

4. Dissolved Oxygen (DO) and Total Residual Chlorine

<u>Dissolved Oxygen</u> - The instantaneous minimum effluent DO limit of 6.0 mg/l or greater is carried forward from the current permit. The limit ensures that DO levels depleted during wastewater treatment process are restored prior to discharge to the Taunton River. The limit is established to protect the DO minimum Water Quality Criteria of 5.0 mg/l for waters designated by the State as Class SB.

Total Residual Chlorine (TRC) - Chlorine compounds resulting from the disinfection process can be extremely toxic to aquatic life. The instream chlorine criteria are defined in *National Recommended Water Quality Criteria: 2002*, EPA 822R-02-047 (November 2002), as adopted by the MassDEP into the state water quality standards at 314 CMR 4.05(5)(e). The criteria establish that the total residual chlorine in the receiving water should not exceed 7.5 ug/l (chronic) and 13 ug/l (acute). The following is a water quality based calculation of chlorine limits:

Acute Chlorine Salt Water Criteria = 13 ug/l

Chronic Chlorine Salt Water Criteria = 7.5 ug/l

(acute criteria * dilution factor) = Acute (Maximum Daily) 13 ug/l x 3.4 = 44.2 ug/l = **0.044 mg/l Maximum Daily**.

(chronic criteria * dilution factor) = Chronic (Average Monthly) 7.5 ug/l x 3.4 = 25.5 ug/l = **0.026 mg/l Average Monthly**

The permittee is required to have an alarm to system to warn of a chlorination system malfunction. This is a best management practice (BMP), and is being required under authority of 40 CFR § 122.44(k)(4). The permit requires the submission of the results to EPA of any additional testing done beyond that required in the permit, if it is conducted in accordance with EPA approved methods, consistent with the provisions of 40 CFR §122.41(l)(4)(ii).

5. Total Nitrogen

In their comments on the 2007 draft permit, several commenters contended that, among other things, the permit failed to ensure compliance with applicable state water quality standards and relevant provisions of the CWA because it lacked an effluent limitation for total nitrogen (TN).

Upon review, EPA concluded that the comments raise substantial new questions regarding the need to establish an effluent limit for total nitrogen under CWA Section 301(b)(1)(C), which requires, among other things, the imposition of effluent limitations to ensure that the discharge will not cause or contribute to a violation of state water quality standards, including narrative criteria for water quality. Based on an analysis of these comments and other relevant information, EPA decided to issue a new draft permit pursuant to 40 C.F.R. § 124.14(b)(1), containing a new effluent limit for nitrogen. The permit limit is 3.0 mg/l total nitrogen as a seasonal average, and a mass limit of 210 lbs/day based on the concentration limit and the design flow of the treatment facility, in effect for the months of May through October. In addition to this seasonally-applied numeric limit, the permit requires the permittee to optimize the treatment facility operations for the removal of total nitrogen during the months of November through April using all available treatment equipment at the facility. The basis for this determination is set forth below.

a. Ecological Setting: the Taunton River Estuary, Mount Hope Bay and Estuarine Systems Generally

The saltwater portions of the Taunton River (the "Taunton River Estuary") and Mount Hope Bay are part of the greater Narragansett Bay Estuary system, which covers approximately 147 square miles within Massachusetts and Rhode Island (RI). The Narragansett Bay Estuary is one of only 28 "estuaries of national significance" under the National Estuary Program (NEP), which was established in 1987 by amendments to the CWA to identify, restore and protect estuaries along the coasts of the United States.

Mt. Hope Bay (the Bay) is situated in the northeast corner of Narragansett Bay, lying within both

NPDES No. MA0100897 Fact Sheet

Rhode Island to the south and west and Massachusetts to the north and east. The Bay connects to the East Passage of Narragansett Bay to the southwest, via a deep, narrow channel where the Mt. Hope Bridge crosses over from Aquidneck Island to Bristol Point, and to Rhode Island Sound to the South via the Sakonnet River (actually an embayment) between Tiverton, RI and Aquidneck Island. The Bay covers an area of 13.6 square miles, and has a volume of 53.3 billion gallons at mean low water (MLW). <u>http://www.smast.umassd.edu/MHBNL/report2003.php</u> The Bay has a tidal range averaging approximately 4.5 feet.

The Taunton River is the largest freshwater source to Mount Hope Bay. It discharges into the Bay from the north at Fall River. The Taunton River Estuary consists of the saltwater portions of the Taunton River, extending from the Braga Bridge at the confluence with Mount Hope Bay upstream to the Route 24 bridge (Taunton/Raynham), approximately four miles upstream of the Taunton WWTP discharge. (MassDEP, 2001). It is the longest river unobstructed by dams in New England, with tidal influence extending upriver approximately 20 miles. (Horsley Witten, 2007).

Estuaries are extremely significant aquatic resources. An estuary is a partially enclosed coastal body of water located between freshwater ecosystems (lakes, rivers, and streams; freshwater and coastal wetlands; and groundwater systems) and coastal shelf systems where freshwater from the land measurably dilutes saltwater from the ocean. This mixture of water types creates a unique transitional environment that is critical for the survival of many species of fish, birds, and other wildlife. Estuarine environments are among the most productive on earth, creating more organic matter each year than comparably sized areas of forest, grassland, or agricultural land (EPA, 2001).

Maintaining water quality within an estuary is important for many reasons. Estuaries provide a variety of habitats such as shallow open waters, freshwater and saltwater marshes, sandy beaches, mud and sand flats, rocky shores, oyster reefs, tidal pools, and seagrass beds. Tens of thousands of birds, mammals, fish, and other wildlife depend on estuarine habitats as places to live, feed, and reproduce. Many species of fish and shellfish rely on the sheltered waters of estuaries as protected places to spawn.

Moreover, estuaries also provide a number of recreational values such as swimming, boating, fishing, and bird watching. In addition, estuaries have an important commercial value since they serve as nursery grounds for two thirds of the nation's commercial fish and shellfish, and support tourism drawing on the natural resources that estuaries supply. (EPA, 1998). Consequently, EPA believes sound environmental policy reasons favor a pollution control approach that is both protective and undertaken expeditiously to prevent degradation of these critical natural resources. Because estuaries are the intermediary between oceans and land, both of these geographic features influence their physical, chemical, and biological properties. In the course of flowing downstream through a watershed to an estuary, tributaries pick up materials that wash off the land or are discharged directly into the water by land-based activities.

Eventually, the materials that accumulate in the tributaries are delivered to estuaries. The types of materials that eventually enter an estuary largely depend on how the land is used. Undisturbed land, for example, will discharge considerably fewer pollutants than an urban center

NPDES No. MA0100897 Fact Sheet

or areas with large amounts of impervious cover. Accordingly, an estuary's overall health can be heavily impacted by surrounding land uses.

Unlike free-flowing rivers, which tend to flush out sediments and pollutants relatively quickly, an estuary will often have a lengthy retention period as up-estuary saltwater movement interacts with down-estuary freshwater flow (EPA, 2001). Estuaries are particle-rich relative to coastal systems and have physical mechanisms that tend to retain particles. These suspended particles mediate a number of activities (e.g., absorbing and scattering light, or absorbing hydroscopic materials such as phosphate and toxic contaminants). New particles enter with river flow and may be resuspended from the bottom by tidal currents and wind-wave activity. Many estuaries are naturally nutrient-rich because of inputs from the land surface and geochemical and biological processes that act as "filters" to retain nutrients within estuaries (EPA, 2001). Consequently, waterborne pollutants, along with contaminated sediment, may remain in the estuary for a long time, magnifying their potential to adversely affect the estuary's plants and animals.

b. Effects of Nutrients on Estuarine Water Quality

The basic cause of nutrient problems in estuaries and nearshore coastal waters is the enrichment of freshwater with nitrogen (N) and phosphorus (P) on its way to the sea and by direct inputs within tidal systems (EPA, 2001). EPA defines nutrient overenrichment as the anthropogenic addition of nutrients, in addition to any natural processes, causing adverse effects or impairments to beneficial uses of a waterbody. (EPA, 2001).

Eutrophication is an aspect of nutrient overenrichment and is defined as an increase in the rate of supply of organic matter to a waterbody (EPA, 2001). Increased nutrient inputs promote a progression of symptoms beginning with excessive growth of phytoplankton and macroalgae to the point where grazers cannot control growth (NOAA, 2007). Phytoplankton is microscopic algae growing in the water column and is measured by chlorophyll-a. Macroalgae are large algae, commonly referred to as "seaweed." The primary symptoms of nutrient overenrichment include an increase in the rate of organic matter supply, changes in algal dominance, and loss of water clarity and are followed by one or more secondary symptoms such as loss of submerged aquatic vegetation, nuisance/toxic algal blooms and low dissolved oxygen. (EPA, 2001). In U.S. coastal waters, nutrient overenrichment is a common thread that ties together a diverse suite of coastal problems such as red tides, fish kills, some marine mammal deaths, outbreaks of shellfish poisonings, loss of seagrass and bottom shellfish habitats, coral reef destruction, and hypoxia and anoxia now experienced as the Gulf of Mexico's "dead zone." (EPA, 2001). Figure 1 shows the progression of nutrient impacts on a waterbody.

NPDES No. MA0100897 Fact Sheet

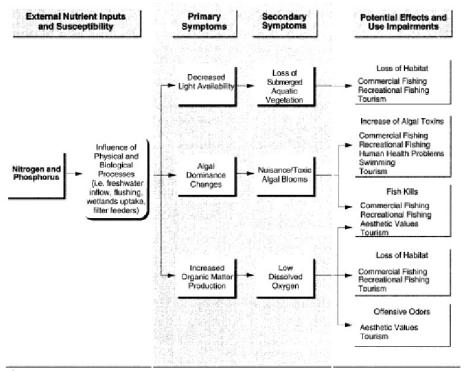


Figure 1 Source: EPA, 2001

Estuarine nutrient dynamics are complex and are influenced by flushing time, freshwater inflow and stratification, among other factors. The deleterious physical, chemical, and biological responses in surface water resulting from excessive plant growth impair designated uses in both receiving and downstream waterbodies. Excessive plant growth can result in a loss of diversity and other changes in the aquatic plant, invertebrate, and fish community structure and habitat.

Nutrient-driven impacts on aquatic life and habitat are felt throughout the eutrophic cycle of plant growth and decomposition. Nutrient-laden plant detritus can settle to the bottom of a water body. In addition to physically altering the benthic environment and aquatic habitat, organic materials (*i.e.*, nutrients) in the sediments can become available for future uptake by aquatic plant growth, further perpetuating and potentially intensifying the eutrophic cycle.

Excessive aquatic plant growth, in addition, degrades aesthetic and recreational uses. Unsightly algal growth is unappealing to swimmers and other stream users and reduces water clarity. Decomposing plant matter also produces unpleasant sights and strong odors. Heavy growths of algae on rocks can make streambeds slippery and difficult or dangerous to walk on. Algae and macrophytes can interfere with angling by fouling fishing lures and equipment. Boat propellers and oars may also get tangled by aquatic vegetation.

When nutrients exceed the assimilative capacity of a water body, the ensuing eutrophic cycle can negatively impact in-stream dissolved oxygen levels. Through respiration, and the decomposition of dead plant matter, excessive algae and plant growth can reduce instream dissolved oxygen concentrations to levels that could negatively impact aquatic life. During the day, primary producers (*e.g.*, algae, plants) provide oxygen to the water as a by-product of photosynthesis. At

NPDES No. MA0100897 Fact Sheet

night, however, when photosynthesis ceases but respiration continues, dissolved oxygen concentrations decline. Furthermore, as primary producers die, they are decomposed by bacteria that consume oxygen, and large populations of decomposers can consume large amounts of dissolved oxygen. Many aquatic insects, fish, and other organisms become stressed and may even die when dissolved oxygen levels drop below a particular threshold level.

Nutrient overenrichment of estuaries and nearshore coastal waters from human-based causes is now recognized as a national problem on the basis of CWA Section 305(b) reports from coastal States (EPA, 2001). Most of the nation's estuarine and coastal waters are moderately to severely polluted by excessive nutrients, especially nitrogen and phosphorus (NOAA, 2007; NOAA, 1999, EPA, 2006; EPA, 2004, EPA; and EPA, 2001).

c. Water Quality Standards Applicable to the Taunton River Estuary and Mount Hope Bay

Under the Massachusetts Surface Water Quality Standards, 314 CMR 4.00 (MA SWQS), surface waters are divided into water "use" classifications, including Class SA and SB for marine and coastal waters. The Taunton River Estuary and the eastern portion of Mount Hope Bay are classified as SB waters, with designations for Shellfishing (R) and CSO. Class SB waters are designated as a "habitat for fish, other aquatic life and wildlife, including for their reproduction, migration, growth and other critical functions, and for primary and secondary contact recreation. In certain waters, habitat for fish, other aquatic life and wildlife may include, but is not limited to, seagrass. Where designated in the tables to 314 CMR 4.00 for shellfishing, these waters shall be suitable for shellfish harvesting with depuration (Restricted and Conditionally Restricted Shellfish Areas)." 314 CMR 4.05(4)(b). Waters in this classification "shall have consistently good aesthetic value." *Id*.

Class SB waters are subject to class-specific narrative and/or numeric water quality criteria. 314 CMR 4.05(4)(b)1 to 8. Dissolved oxygen concentrations in Class SB waters "[s]hall not be less than 5.0 mg/l. Seasonal and daily variations that are necessary to protect existing and designated uses shall be maintained. Where natural background conditions are lower, DO shall not be less than natural background."

The western portion of Mount Hope Bay is designated as a Class SA – Shellfishing water. These waters are designated as an excellent habitat for fish, other aquatic life and wildlife and for primary and secondary contact recreation. In approved areas, they shall be suitable for shellfish harvesting without depuration (Open Shellfish Areas). These waters shall have excellent aesthetic value. With respect to DO, the criteria for class SA waters is "not less than 6.0 mg/L unless background conditions are lower; natural seasonal and daily variations above this level shall be maintained; levels shall not be lowered below 75% of saturation due to a discharge."

Both Class SA and Class SB waters are also subject to additional minimum standards applicable to all surface waters, as set forth at 314 CMR 4.05(5). With respect to nutrients, the MA SWQS provide:

Unless naturally occurring, all surface waters shall be free from nutrients in concentrations that would cause or contribute to impairment of existing or designated

uses and shall not exceed the site specific criteria developed in a TMDL or as otherwise established by the Department pursuant to 314 CMR 4.00. Any existing point source discharge containing nutrients in concentrations that would cause or contribute to cultural eutrophication, including the excessive growth of aquatic plants or algae, in any surface water shall be provided with the most appropriate treatment as determined by the Department, including, where necessary, highest and best practical treatment (HBPT) for POTWs and Best Available Technology (BAT) for non POTWs, to remove such nutrients to ensure protection of existing and designated uses.

314 CMR 4.05(5)(a). In addition, the MA SWQS require:

Aesthetics – All surface waters shall be free from pollutants in concentrations or combinations that settle to form objectionable deposits; float as debris, scum, or other matter to form nuisances; produce objectionable odor, color, taste, or turbidity; or produce undesirable or nuisance species of aquatic life. 314 CMR 4.05(5)(a)

Massachusetts has not adopted numeric criteria for total nitrogen or other nutrients. MassDEP has, however, used a number of indicators in interpreting its narrative nutrient standard. The DEP/SMAST Massachusetts Estuaries Project report, *Site-Specific Nitrogen Thresholds for Southeastern Massachusetts Embayments: Critical Indicators - Interim Report* (Howes et al., 2003) (Critical Indicators Report), was developed to provide "a translator between the current narrative standard and nitrogen thresholds (as they relate to the ecological health of each embayment) which can be further refined based on the specific physical, chemical and biological characteristics of each embayment. This report is intended to provide a detailed discussion of the issue and types of indicators that can be used, as well as propose an acceptable range of nitrogen thresholds that will be used to interpret the current narrative standard." http://www.oceanscience.net/estuaries/pdf/nitroest.pdf. This interpretive guidance has been used in a number of TMDLs for estuarine waters in southeastern Massachusetts.

The Critical Indicators Report finds that the indicators of primary concern to be:

- plant presence and diversity (eelgrass, macroalgae, etc.)
- animal species presence and diversity (finfish, shellfish, infauna)
- nutrient concentrations (nitrogen species)
- chlorophyll-a concentration
- dissolved oxygen levels in the embayment water column

(Howes et al., 2003 at 11). With respect to total nitrogen, it concluded:

It is not possible at this time to put quantitative nitrogen levels on each Water Quality Class. In fact, initial results of the Massachusetts Estuaries Project (Chatham Embayment Report 2003) indicate that the total nitrogen level associated with a particular ecological response can vary by over 1.4 fold (e.g. Stage Harbor versus Bassing Harbor in Chatham MA). Although between embayments nitrogen criteria may be different, it does appear that within a single embayment a consistent quantitative nitrogen criterion can be developed. However, the Critical Indicators Report provides guidance for indicators, including total nitrogen, for various water quality classes. The nitrogen indicator ranges are based on long-term (>3 yr) average mid-ebb tide concentrations of total nitrogen (mg/L) in the water column. For "Excellent to Good" nitrogen related water quality conditions, equivalent to SA classification, the Report guidance is as follows: "Eelgrass beds are present, macroalgae is generally non-existent but in some cases may be present, benthic animal diversity and shellfish productivity are high, oxygen levels are generally not less than 6.0 mg/l with occasional depletions being rare (if at all), chlorophyll-a levels are in the 3 to 5 μ g/L range. . . . For the case study, total nitrogen levels of 0.30-0.39 mg N/L were used to designate "excellent to good" quality areas." Id at 21-22.

For SB waters, the Critical Indicators Report provides the following guidance for indicators of unimpaired conditions, to be refined based on data from the specific embayments: "benthic animal diversity and shellfish productivity are high, oxygen levels are generally not less than 5.0 mg/l with depletions to <4 mg/L being infrequent, chlorophyll-a levels are in the 3 to 5 μ g/L range and nitrogen levels are in the 0.39 - 0.50 range. . . . eelgrass is not present . . . and macroalgae is not present or present in limited amounts even though a good healthy aquatic community still exists." Id. at 22.

"Moderate Impairment" is indicated by "Shellfisheries may shift to more resistant species. Oxygen levels generally do not fall below 4 mg/L, although phytoplankton blooms raise chlorophyll a levels to around 10 μ g/L. Eelgrass is not sustainable and macro-algae accumulations occur in some regions of the embayment. In the Case Study, embayment regions supporting total nitrogen levels >0.5 mg N/L were clearly impaired." Significant Impairment is indicated by total nitrogen concentrations of 0.6/0.7 mg/l and above. In "severely degraded" conditions, "algal blooms are typical with chlorophyll-a levels generally >20 μ g/L, oxygen depletions to hypoxic levels are common, there are periodic fish kills, and macro-algal accumulations occur with both ecological and aesthetic impacts."

In addition to the Massachusetts water quality standards, RI water quality standards applicable to the Rhode Island portion of Mount Hope Bay must also be satisfied. As in Massachusetts, the Rhode Island portions of Mount Hope Bay are designated SB waters in the eastern portion and SA waters in the western portion of the Bay. Rhode Island, like Massachusetts, has specific numeric criteria for dissolved oxygen in SA and SB waters¹, and narrative criteria for nutrients²

¹ Rule 8.D.3. Table 3. For waters with a seasonal pynocline, no less than 4.8 mg/l above the seasonal pynocline; below the seasonal pynocline DO concentrations above 4.8 mg/l shall be considered protective of Aquatic Life Uses. When instantaneous DO values fall below 4.8 mg/l, the waters shall not be (1) Less than 2.9 mg/l for more than 24 consecutive hours during the recruitment season; nor (2) Less than 1.4 mg/l for more than 1 hour more than twice during the recruitment season; nor (3) Shall they exceed the allowable cumulative DO exposure (Table 3.A).

For waters without a seasonal pycnocline, DO concentrations above 4.8 mg/l shall be considered protective of Aquatic Life Uses. When instantaneous DO values fall below 4.8 mg/l, the waters shall not be: (1) Less than 3.0 mg/l for more than 24 consecutive hours during the recruitment season; nor (2) Less than 1.4 mg/l for more than 1 hour more than twice during the recruitment season; nor (3) Shall they exceed the allowable cumulative DO exposure presented (Table 3.A. and Table 3.B).

NPDES No. MA0100897 Fact Sheet

and aesthetics.³ The Rhode Island portions of Mount Hope Bay, like the Massachusetts portions are listed for impairments due to total nitrogen, dissolved oxygen (as well as fishes bioassessments and temperature impairments linked to the Brayton Point power plant). As discussed below, permit limits designed to meet water quality standards in the Taunton River Estuary and the Massachusetts portions of Mount Hope Bay are expected to achieve water quality standards in Rhode Island.

d. Receiving Water Quality Violations

The Taunton River Estuary and Mount Hope Bay have reached their assimilative capacity for nitrogen and are suffering from the adverse water quality impacts of nutrient overenrichment, including cultural eutrophication. They are, consequently, failing to attain the water quality standards described above. The impacts of excessive nutrients are evident throughout the Taunton River Estuary and Mount Hope Bay.

Section 303(d) of the CWA requires states to identify those waterbodies that are not expected to meet surface water quality standards after implementation of technology-based controls. The State of Massachusetts has identified Mount Hope Bay and the lower reach[es] of the Taunton River Estuary for impairments due to organic enrichment/low DO, with Total Nitrogen specifically identified as a cause of impairments in Mount Hope Bay.

A three-year water quality monitoring study was conducted by the School for Marine Science and Technology at UMass-Dartmouth (SMAST) and involved monthly sampling at 22 sites across Mount Hope Bay and the Taunton River Estuary from 2004 to 2006 (see Figure 4). This study showed that average chlorophyll-a over the three year period was above 10 ug/l at all monitoring stations across the Taunton River Estuary and Mount Hope Bay. The 20th percentile DO concentrations for the three year period were below the 5.0 mg/l water quality standard at four of the six sites in the Taunton River Estuary (MHB 1, 2 and 18-21). Table 4, reproduced from SMAST, *Summary of Water Quality Monitoring Program for the Mount Hope Bay Embayment System (2004 – 2006)* at 24 (August 16, 2007).

 $^{^{2}}$ Rule 8.D.1(d). Nutrients - Nutrients shall not exceed the limitations specified in rule 8.D.(2) (freshwaters) and 8.D.(3) (seawaters) and/or more stringent site-specific limits necessary to prevent or minimize accelerated or cultural eutrophication.

Rule 8.D.3. None in such concentration that would impair any usages specifically assigned to said Class, or cause undesirable or nuisance aquatic species associated with cultural eutrophication. Shall not exceed site-specific limits if deemed necessary by the Director to prevent or minimize accelerated or cultural eutrophication. Total phosphorus, nitrates and ammonia may be assigned site-specific permit limits based on reasonable Best Available Technologies. Where waters have low tidal flushing rates, applicable treatment to prevent or minimize accelerated or cultural eutrophication may be required for regulated nonpoint source activities.

 $^{^{3}}$ Rule 8.D.1(b)(iv). Aesthetics - all waters shall be free from pollutants in concentrations or combinations that: iv. Result in the dominance of species of fish and wildlife to such a degree as to create a nuisance or interfere with the existing or designated uses.

S. Exh. 32 NPDES No. MA0100897 Fact Sheet

Table 4. Mount Ho	pe Bay Monitoring	g Program results as r	eported in SMAST, 2007.
10010			

Summary of average levels of primary nutrient related water quality parameters measured in the summers of 2004, 2005 and 2006 in Mount Hope Bay by SMAST Coastal Systems staff.												
Station	Total Depth (m)	20% Low* D.O. (mg/L)	Sal (ppt)	PO4 (mg/L)	NH4 (mg/L)	NOX (mg·L)	DIN (mg/L)	DON (mg/L)	PON (mg/L)	TN (mg/L)	DIN/DIP Molar Ratio	Total Chi a (ug/L)
MHB1	10.0	5.02	23.3	0.054	0.052	0.095	0.147	0.299	0.155	0.601	6	11.75
MHB2	8.9	4.94	26.1	0.052	0.047	0.043	0.090	0.312	0.170	0.572	4	13.50
MHB3	5.2	5.49	26.0	0.051	0.037	0.035	0.072	0.282	0.163	0.517	3	14.32
MHB4	3.5	5.61	25.7	0.052	0.026	0.017	0.043	0.308	0.173	0.525	3	14.71
MHB5	5.6	5.20	26.2	0.050	0.029	0.020	0.050	0.294	0.169	0.512	2	14.53
MHB6	3.9	5.09	24.1	0.061	0.049	0.030	0.079	0.359	0.168	0.606	3	12.87
MHB7	4.5	5.94	25.5	0.049	0.023	0.016	0.039	0.308	0.189	0.536	2	17.46
MHB8	5.1	4.93	25.8	0.046	0.022	0.019	0.041	0.280	0.165	0.486	2	15.84
MHB9	ND	ND	19.7	0.062	0.049	0.040	0.089	0.453	0.263	0.805	3	14.02
MHB10	3.2	5.86	25.7	0.048	0.017	0.012	0.027	0.314	0.167	0.508	1	14.11
MHB11	4.9	5.02	26.2	0.043	0.017	0.012	0.029	0.268	0.175	0.472	1	16.23
MHB12	5.0	5.36	26.4	0.049	0.020	0.021	0.040	0.284	0.168	0.493	2	16.12
MHB13	5.9	6.00	26.8	0.045	0.020	0.013	0.033	0.282	0.158	0.473	2	15,40
MHB14	6.5	5.34	27.0	0.044	0.024	0.009	0.033	0.289	0.197	0.519	2	16.78
MHB15	12.9	6.46	27.9	0.035	0.021	0.009	0.029	0.273	0.143	0.445	2	12.68
MHB16	11.2	6.33	27.7	0.043	0.028	0.012	0.039	0.265	0.157	0.461	2	13.02
MHB17	ND	ND	24.6	0.064	0.057	0.026	0.083	0.404	0.181	0.669	3	11.81
MHB18	6.7	4.96	22.3	0.062	0.061	0.136	0.197	0.300	0.156	0.652	7	11.44
MHB19	4.0	4.93	18.7	0.058	0.074	0.201	0.275	0.342	0.178	0.799	10	12.27
MHB20	1.8	5.09	17.5	0.054	0.063	0.144	0.207	0.372	0.192	0.771	8	13.59
MHB21	2.6	4.60	14.2	0.061	0.066	0.350	0.415	0.420	0.219	1.058	15	13.34
MHBMOOR	6.3	5.85	26.8	0.045	0.025	0.013	0.038	0.284	0.181	0.503	2	15.57
Average of the	e lowest 201	% of recorded va	lues									

S. Exh. 32 NPDES No. MA0100897 Fact Sheet

Figure 4. Mount Hope Bay Monitoring Program estuarine stations.

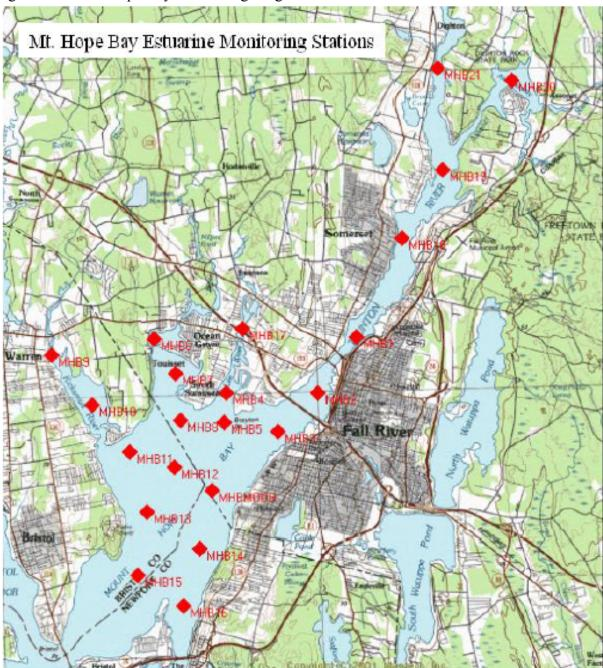


Table 5 below shows the results of the SMAST monitoring for each of the three years of the monitoring program, with the Taunton River stations highlighted. Minimum measured DO concentrations in each year were below 5.0 mg/l at all the Taunton River stations in 2004 and 2006, and a majority of those stations in 2005. In Mount Hope Bay proper, minimum DO concentrations below 5.0 mg/l were encountered at all but one of the Mount Hope Bay stations at least once during the three year period, and at five of the ten stations in both 2004 and 2005. This is compelling evidence of pervasive low DO conditions throughout the Taunton River

NPDES No. MA0100897 Fact Sheet

Estuary and Mount Hope Bay, given that the sampling was intermittent (and therefore unlikely to capture isolated low DO events) and was not timed to reflect the lowest DO conditions in the waterbody (just before dawn, when oxygen depletion due to respiration is greatest).

Elevated chlorophyll-a concentrations are similarly pervasive based on the SMAST monitoring data. Mean chlorophyll-a concentrations are above the Critical Indicators Report guidelines for unimpaired waters (3-5 ug/l) at every station monitored, in all three of the monitoring seasons. See Table 5. Maximum chlorophyll-a concentrations are routinely above 20 ug/l, a commonly used threshold for determining algal blooms. Again, given the likelihood of intermittent sampling missing the worst conditions in terms of algal blooms, this is compelling evidence of pervasive eutrophic conditions throughout the Taunton River Estuary and Mount Hope Bay.

Total nitrogen concentrations are elevated throughout the system, with a three year average TN concentration above 0.5 mg/l at sixteen of the 22 sites and above 0.45 mg/l at 21 of 22 sites. SMAST, 2007. Total Nitrogen concentrations are generally highest in the tidal rivers, including the Taunton River (e.g. Station 19, TN range 0.66 to 0.99 mg/l). Molar N/P ratios are consistent with nitrogen limitation (\leq 10 at all stations other than MHB21, the uppermost Taunton River station).

NPDES No. MA0100897 Fact Sheet

Page 23 of 45

Table 5. SMAST Monitoring Data Summarized by Year. Taunton River stations highlighted.

				20	04			20	05			20	06	
Station	Location	State	DO min (mg/l)	Chl-a max (ug/l)	Chl-a mean (ug/l)	TN mean (mg/l)	DO min (mg/l)	Chl-a max (ug/l)	Chl-a mean (ug/l)	TN mean (mg/l)	DO min (mg/l)	Chl-a max (ug/l)	Chl-a mean (ug/l)	TN mean (mg/l)
1	Taunton River	MA	4.8	24.2	7.8	0.53	5.1	49.2	10.9	0.56	4.1	26.6	10.3	0.74
2	Taunton River	MA	4.7	33.2	9.6	0.53	5.0	16.6	8.2	0.51	3.0	48.6	14.2	0.68
3	MHB proper (61-06)	MA	5.1	65.1	11.9	0.51	5.2	20.0	10.2	0.45	4.8	41.5	16.8	0.60
4	Lee River	MA	4.7	19.5	10.5	0.51	5.1	16.0	10.8	0.48	6.1	28.6	16.3	0.59
5	MHB proper (61-07)	MA	4.7	22.4	10.5	0.48	4.6	22.6	11.7	0.49	5.1	29.7	14.3	0.57
6	Cole River	MA	4.9	26.4	11.1	0.52	4.7	16.0	11.0	0.56	5.3	18.6	8.5	0.74
7	MHB proper (61-07)	МА	3.4	37.2	14.2	0.47	5.3	22.3	13.3	0.54	7.1	24.9	16.2	0.60
8	MHB proper (61-07)	МА	3.8	38.8	12.7	0.46	2.6	27.5	11.8	0.45	5.6	32.7	14.1	0.55
	Kielsensut Diver		No	10.1	44.0	0.70	No	477	0.7	0.70	No	22.4	40.4	1 00
9	Kickamut River	RI	data	19.1	11.9	0.70	Data	17.7	9.7	0.73	data	33.1	13.1	1.03
10	Kickamut River	RI	6.0	12.5	8.5	0.48	5.4	29.9	13.6	0.49	5.4	28.9	14.6	0.57
11	MHB-proper	RI	3.2	26.3	10.4	0.44	4.5	33.2	14.3	0.45	5.5	35.6	17.1	0.53
12	MHB-proper	RI	4.0	29.2	10.8	0.45	4.0	29.6	14.4	0.50	5.4	36.4	14.1	0.52
13	MHB-proper	RI	6.5	25.8	11.2	0.42	4.1	27.9	13.4	0.46	6.2	26.5	13.7	0.53
14	MHB-proper	RI	6.0	36.8	14.2	0.58	6.1	32.4	12.1	0.41	2.1	80.6	19.4	0.57
15	MHB-proper	RI	6.9	23.1	9.8	0.45	6.3	23.6	8.8	0.42	4.3	42.4	14.5	0.46
16	MHB-proper	RI	6.2	25.5	10.5	0.45	6.0 No	33.3	10.3	0.44	5.3 No	30.4	14.1	0.50
17	Lee River	МА	No data	9.2	4.7	0.65	Data	17.3	7.9	0.61	data	27.2	13.8	0.76
18	Taunton River	MA	4.7	16.1	7.5	0.61	4.4	38.0	9.0	0.60	4.3	12.9	7.2	0.80
<mark>19</mark>	Taunton River	MA	4.4	27.0	10.8	0.72	4.7	33.2	10.5	0.73	4.6	15.0	5.5	0.99
20	Assonet River	MA	5.1	15.7	9.1	0.72	5.6	27.1	12.2	0.63	4.8	16.9	7.6	0.94
21	Taunton River	MA	3.8	23.1	10.5	0.98	4.1	19.8	10.5	1.04	4.8	14.3	5.9	1.24
MOOR	MHB proper (61-06)	MA	6.3	21.4	11.4	0.51	5.4	19.9	11.5	0.45	2.7	35.4	16.5	0.55

Based on these data, the SMAST report concluded that a Massachusetts Estuaries Project ("MEP") analysis of nitrogen loading was warranted for the Mount Hope Bay/Taunton River complex, stating:

Given the high population within the watershed and resultant N loading to this down gradient estuary and the observed high chlorophyll levels and oxygen depletions, it is not surprising that nitrogen levels are moderately to highly enriched over offshore waters. The Taunton River estuarine reach, as the focus of upper watershed N loading, showed very high total nitrogen levels (TN) in its upper reach (1.058 mg N L-1) and maintained high levels throughout most of its reach (>0.6 mg N L-1). The main basin of Mt. Hope Bay supported lower TN levels primarily as a result of mixing with incoming waters (generally 0.5-0.6 mg N L-1). This is consistent with the observed oxygen depletions and infauna animal communities. The highest (Moderate) water quality was found at the stations in the main basin and lower reaches of Mt Hope Bay out to the channels to lower Narragansett Bay and the Sakonet River (Figure 6).

. . .

In general, the Taunton River Estuary, with its large watershed N load and high TN levels, is showing poor water quality due to its high chlorophyll and oxygen depletions. The main basin of Mt. Hope Bay, with its greater flushing and access to higher quality waters of the lower Bay, is showing less impairment with moderate water quality. Finally, the lower basin of Mt. Hope Bay, nearest the tidal "inlet", is generally showing moderate water quality. . . [T]hese data indicate that the MEP analysis of this system should focus on restoration of the main basin of Mt. Hope Bay and the Taunton River estuarine reach, and that it is likely that restoration of the Taunton River Estuary will have a significant positive effect on the habitat quality of the main basin of Mt. Hope Bay.

To date, the MEP analysis, along with the TMDL that would result from the analysis, has not been completed.⁴

Additional evidence of conditions in Mount Hope Bay is provided from the Narragansett Bay Water Quality Network, fixed monitoring station in the Bay, equipped with two datasondes that measured temperature, salinity, dissolved oxygen and depth at approximately 1 meter from the bottom and 0.5 meters below the surface, and chlorophyll fluorescence at the near surface sonde. (http://www.narrbay.org/d_projects/buoy/buoydata.htm). The datasondes have been deployed in the Rhode Island portion of Mount Hope Bay near SMAST site MHB13, from May or June through October, since 2005. Analysis of the DO data from the deep sonde at this site in 2005 and 2006 showed multiple events (three in 2005; seven in 2006) of DO depletion below the 4.8 mg/l RI water quality threshold, with individual events lasting between two and twelve days. Codiga et al, "Narragansett Bay Hypoxic Even Characteristics Based on Fixed-Site Monitoring

⁴ EPA is required to issue the permit with limits and conditions necessary to ensure compliance with State water quality standards at the time of permit reissuance. Neither the CWA nor EPA regulations require that a TMDL be completed before a water quality-based limit may be included in a permit. Rather, water quality-based effluent limitations in NPDES permits must be "consistent with the assumptions and requirements of any *available* [emphasis added] wasteload allocation." 40 C.F.R. § 122.44(d)(1)(vii)(B). Thus, an approved TMDL is not a precondition to the issuance of an NPDES permit for discharges to an impaired waterway.

NPDES No. MA0100897 Fact Sheet

Network Time Series: Intermittency, Geographic Distribution, Spatial Synchronicity, and Interannual Variability," *Estuaries and Coasts* 32:621-641 (2009). Two of the 2006 events were characterized as "hypoxic", with DO concentrations less than 2.9 mg/l persisting for over two days. Id.

The sonde data also confirms the occurrence of algal blooms and generally elevated chlorophylla concentrations in Mount Hope Bay. The 2005 sonde data, Figure 5, shows multiple events with chlorophyll-a concentrations well above 20 ug/l, and above the maximum concentrations captured with the intermittent SMAST sampling.

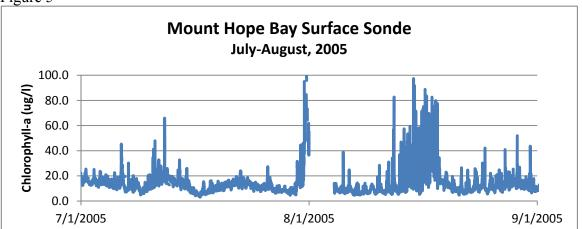
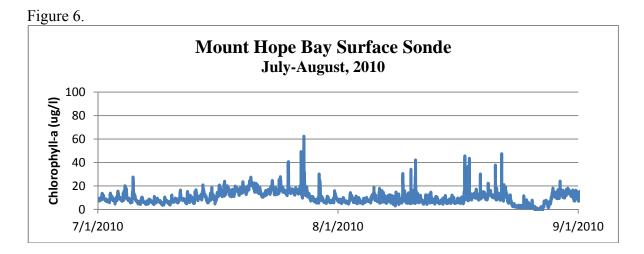


Figure 5

Charts by EPA. Source data: Narragansett Bay Fixed-Site Monitoring Network (NBFSMN), 2005. 2005 Datasets. Rhode Island Department of Environmental Management, Office of Water Resources. Data available at www.dem.ri.gov/bart

The sonde monitoring also confirms that these water quality violations continue to the present. The most recent published data (for 2010) show elevated chlorophyll-a concentrations and persistent DO concentrations below 5 mg/l. Figure 6.



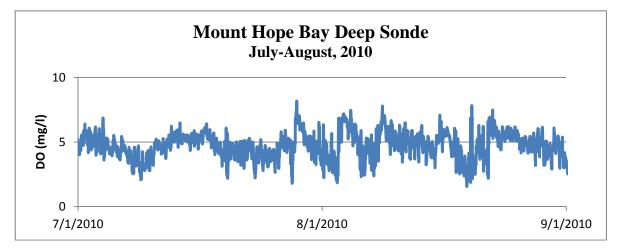


Chart by EPA. Source data: Narragansett Bay Fixed-Site Monitoring Network (NBFSMN), 2010. 2010 Datasets. Rhode Island Department of Environmental Management, Office of Water Resources. Data available at www.dem.ri.gov/bart

Based on these data, EPA has concluded that cultural eutrophication due to nitrogen overenrichment in the Taunton River Estuary and Mount Hope Bay has reached the level of a violation of both Massachusetts and Rhode Island water quality standards for nutrients and aesthetics, and has also resulted in violations of the numeric DO standards in these waters.

e. Reasonable Potential Analysis

Pursuant to 40 CFR § 122.44(d)(1), NPDES permits must contain any requirements in addition to technology-based limits necessary to achieve water quality standards established under Section 303 of the CWA, including state narrative criteria for water quality. In addition, limitations "must control any pollutant or pollutant parameter (conventional, non-conventional, or toxic) that the Director has determined are or may be discharged at a level which will cause, have the reasonable potential to cause, or contribute to an excursion above any water quality standard, including State narrative criteria for water quality" (40 CFR § 122.44(d)(1)(i)). An excursion occurs if the actual or projected instream data exceeds any numeric or narrative water quality criterion.

To determine the extent of the facility's contribution to the violation of the MA SWQS, EPA performed an analysis of nitrogen loading to the Taunton River Estuary using data from the SMAST monitoring program, which included monitoring on the Taunton River and major tributaries to the Taunton River Estuary, in additional to the estuarine stations. The analysis focuses on the Taunton River Estuary because that area shows the greatest eutrophication impacts and greatest nitrogen concentrations. Using the 2004-2005 to representative a "typical year" based on precipitation data,⁵ EPA used the USGS LOADEST program to calculate a

⁵ Rainfall during the summers of 2004 and 2005 totalled 17.82 and 11.03 inches respectively (http://weatherwarehouse.com/WeatherHistory/PastWeatherData_TauntonMuniArpt_EastTaunton_MA_September.html), compared to a long term average of 15.24 inches (http://www.weather.com/weather/wxclimatology/ monthly/graph/02780). The third monitoring year, 2006, was excluded because extremely high rainfall in May and June (over 9 inches per month, or more than twice the long term average) has potential to disturb the "steady-state" assumption that underlies EPA's load analysis.

NPDES No. MA0100897 Fact Sheet

seasonal average (June to September) nitrogen load for the Taunton River and each tributary using measured nitrogen concentrations and flow for several discrete events. A description of the LOADEST analysis is provided in Attachment A.

EPA also calculated the point source loads to the Taunton River Estuary derived from wastewater treatment plants based on DMR data from each facility from June through September 2004. These include direct discharges to the Taunton River Estuary (Taunton and Somerset WWTPs), and discharges to the tributaries from other POTWs, which are a component of the tributary loads calculated above. For POTWs discharging to tributaries to the Taunton River, an attenuation factor was applied to account for instream uptake of nitrogen. A description of the attenuation calculation is provided in Attachment B. Attenuation was determined to range from four to eighteen percent for the major (> 1 mgd) facilities located on tributaries (eleven percent for Brockton, the largest discharger), with higher attenuation for some of the smaller facilities on smaller tributaries. Table 6 shows the point sources, the receiving stream, their nitrogen discharges and the delivered load to the estuary.

WWTF	Design Flow (MGD)	Receiving stream	Average 2004-05 Summer TN discharged (Ib/d)	Average 2004-05 Summer TN delivered to Estuary (lb/d)
Direct discharges to Estuary				
Taunton	8.4	Taunton River Estuary	610	610
Somerset	4.2	Taunton River Estuary	349.5	349.5
		Total dire	ect point source load:	959
Upstream discharges				
MCI Bridgewater	0.55	Taunton River	37	33
Brockton	18	Salisbury Plain River	1303	1160
Bridgewater	1.44	Town River	137.5	132
Dighton-Rehoboth Schools	0.01	Segregansett River	1	1
Mansfield	3.14	Three Mile River	375.5	312
Middleboro	2.16	Nemasket River	207.5	191
Wheaton College	0.12	Three Mile River	6	3
Oak Point	0.18	Bartlett Brook	9	8
East Bridgewater High School	0.01	Matfield River	1.5	1
		Total upstree	am point source load:	1841

Table 6.

Finally, EPA calculated total loads to the estuary and allocated those loads between point sources and nonpoint sources. For upstream loads, nonpoint sources were calculated by subtracting the delivered point source loads from the LOADEST total load. Nonpoint source loads from the watershed area downstream of the SMAST monitoring sites, not accounted for in the LOADEST analysis, were calculated using an areal loading factor derived from the LOADEST loading figures. Direct atmospheric deposition to the Taunton River Estuary was not included in the

NPDES No. MA0100897 Fact Sheet

model as it is a relatively small contribution given the relatively small area of the estuary.⁶ The average summer load to the estuary in 2004 to 2005 is 4,228 lbs/day.

Figure 7 and Table 7 show the total watershed nitrogen loads to the Taunton River Estuary. Wastewater treatment plant loads make up 66% of the total nitrogen load, with the Taunton WWTP alone constituting 14% of the total load. Nonpoint sources make up the remaining 34%.

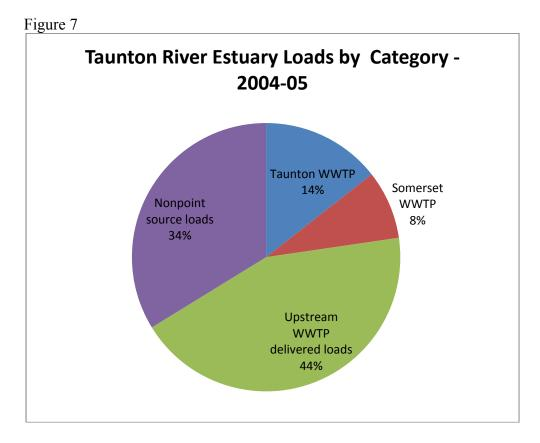


Table 7.

Total loads	Avg 2004-05 Summer Load (lb/d)
Taunton WWTP	610
Somerset WWTP	350
Upstream WWTP delivered loads	1841
Nonpoint source loads	1428
Total	4228

⁶ Atmospheric deposition to the watershed is included in the nonpoint source loading figures.

NPDES No. MA0100897 Fact Sheet

On this basis, EPA concludes that the Taunton WWTP's nitrogen discharges "cause, have a reasonable potential to cause, or contribute" to nitrogen-related water quality violations in the Taunton River Estuary. Therefore, an effluent limit must be included in the permit.

f. Effluent limitation calculation

EPA's calculation of an effluent limitation for nitrogen consists of two parts. First, EPA determines a threshold nitrogen concentration in the water body that is consistent with unimpaired conditions. Second, EPA determines the allowable load from watershed sources generally, and this facility specifically, that will result in receiving water concentrations at or below the allowable threshold.

i. Threshold nitrogen concentration

To determine an appropriate threshold concentration, EPA applied the procedure developed by the Massachusetts Estuaries Project of identifying a target nitrogen concentration threshold based on a location within the estuary where water quality standards are not violated, in order to identify a nitrogen concentration consistent with unimpaired conditions. This approach is consistent with EPA guidance regarding the use of reference conditions for the purposes of developing nutrient water quality criteria. The Taunton River Estuary is classified as an SB water and is not a location where eelgrass has historically been found.⁷ Therefore the primary water quality parameter considered in determining a sentinel location is DO. EPA notes that total nitrogen concentrations previously found to be protective of DO in other southeastern Massachusetts estuaries have ranged between 0.35 and 0.55 mg/l.⁸

Data from the SMAST monitoring program indicates widespread DO violations at a range of TN concentrations. Table 5 of the SMAST report (Table 4 above) provides the three year period 20% low DO concentration, which was below the 5 mg/l water quality standard at four stations, with long term average TN concentrations ranging from 0.486 to 1.058 mg/l. However, EPA does not consider a three year, 20% low DO to be a sufficiently sensitive indicator of water quality violations because the water quality criteria are based on a minimum DO concentration of 5 mg/l.

Closer examination of the SMAST monitoring data indicates multiple stations with minmum DO violations during the year with corresponding TN mean concentrations below 0.48 mg/l Indeed, minimum DO concentrations of less than 5.0 mg/l were encountered at all but one site (MHB16) during the three year monitoring program. See Table 5.

⁷ Known historic eelgrass locations within Mount Hope Bay are located on the western portion of the Bay, including the mouths of the Kickamuit, Cole and Lee Rivers, and in the Sakkonet River. See Restoration Sites and Historical Eelgrass Distribution in Narragansett Bay, Rhode Island (2001),

<u>http://www.edc.uri.edu/restoration/images/maps/historiceelgrass.pdf</u>. Water quality based TN thresholds would be lower in those areas to protect eelgrass habitat. The DO-based thresholds used for development of permit limits will also protect eelgrass in those locations due to much greater dilution of the Taunton River discharges in those areas of the Bay.

⁸ See, e.g. MassDEP, FINAL West Falmouth Harbor Embayment System Total Maximum Daily Loads For Total Nitrogen (2007) (Harbor Head threshold 0.35 – SA water); MassDEP, Oyster Pond Embayment System Total Maximum Daily Loads For Total Nitrogen (2008) (threshold 0.55).

S. Exh. 32 NPDES No. MA0100897 Fact Sheet

In addition, DO concentrations from the fixed site monitoring station indicate extensive periods with DO below 5.0 mg/l in 2005 and 2006 (the datasonde was not operating in 2004). EPA considers fixed site monitoring to be superior to intermittent sampling data with respect to DO concentrations because the continuous monitoring includes critical conditions and time periods (e.g. early morning DO minimums) that are generally missed in intermittent sampling. The SMAST monitoring station that is closest to the fixed site station is MHB13. The average TN concentration at MHB13 between 2004 and 2006 was 0.473 mg/l, indicating that the threshold concentration must be lower than that value.

On the basis of these data, EPA determined that station MHB16 was appropriate as a sentinel site where dissolved oxygen standards were met, and that a total nitrogen concentration of **0.45** mg/l (the average of 2004-05 concentrations) represents the threshold protective of the dissolved oxygen water quality standard of 5.0 mg/l. Higher TN concentrations are associated with multiple DO violations, based on the available monitoring data. EPA notes that this value is within the range of target nitrogen thresholds previously determined in southeastern Massachusetts embayments, and is also consistent with TN concentration thresholds to protect dissolved oxygen standards identified in other estuaries. See NHDES, 2009.

ii. Allowable TN load

EPA next determined an allowable total nitrogen load from the watershed that would result in TN concentrations at or below the 0.45 mg/l TN threshold. To do so, EPA applied a steady state ocean water dilution model based on salinity, from Fischer et al. (1979). A similar approach was used by the New Hampshire Department of Environmental Services (NHDES) to develop loading scenarios for the Great Bay Estuary (NHDES, 2009). The basic premise is that steady state concentrations of nitrogen in an estuary will be equal to the nitrogen load divided by the total water flushing rate from freshwater and ocean water. Estuaries are complicated systems with variability due to tides, weather, and stream flows. However, by making the steady state assumption, it is not necessary to model all of these factors. The steady state assumption can be valid for calculations based on long term average conditions, which approximate steady state conditions.

Salinity data is used to determine the proportion of fresh and ocean water in the estuary. Freshwater input is calculated from streamflow measurements at USGS gages in the watershed. Then, ocean water inputs are estimated using salinity measurements and the freshwater inputs. The total flushing rate is then used with the target nitrogen threshold to determine the total allowable load to the estuary. For this calculation, salinity at Station MHB19 during 2004-05⁹ was used to represent the sentinel location for meeting the target threshold, because it is the uppermost station that appears clearly nitrogen limited based on the Mount Hope Bay Monitoring Program data.

<u>Freshwater Flow</u>: Average freshwater flow input to the estuary in the summers of 2004 and 2005 is shown in Table 8. Freshwater flows at the mouths of the river is determined based on the USGS streamgage data using a drainage area ratio calculation as follows:

⁹ As discussed above, 2004-05 represent a typical year.

S. Exh. 32 NPDES No. MA0100897 Fact Sheet

Flow at mouth = Flow at USGS gage *	Drainage area at mouth/I	Drainage area at gage

	Table 8								
	1 Taunton River (Bridge- water) USGS Gage	2 Taunton River (area to mouth of estuary minus tributaries) <i>Drainage</i> <i>Area</i> <i>calculation</i>	Gage	4 Three Mile River (mouth) Drainage Area calculation	5 Segre- ganset River (Dighton) USGS Gage	6 Segre ganset River (mouth) Drainage Area calculation	7 Assonet River (dam) based on Segregansett	8 Quequechan River (mouth) based on Segregansett	Total Fresh- water Flow (Sum of Columns 2+ 4+6+ 7+8
Drainage Area	261 sq. miles	410 sq. Miles	84 sq. miles	85 sq. miles	10.6 sq. miles	14.9 sq. miles	21.9 sq. miles	30.5 sq. miles	
2004	195 cfs	306 cfs	54 cfs	55 cfs	4.4 cfs	6.1 cfs	9.0 cfs	12.6 cfs	389 cfs
2005	217 cfs	341 cfs	55 cfs	56 cfs	4.6 cfs	6.4 cfs	9.4 cfs	13.1 cfs	427 cfs

Salinity: A mass balance equation is applied as follows:

Average salinity at ocean boundary (Rhode Island Sound) = 30 ppt (Kincaid and Pockalny, 2003) Average salinity at MHB19 in Taunton River Estuary for 2004-05 = 22.35 ppt

Average freshwater flow 2004-05 (Table 8) = 408 cfs

(30 ppt * X cfs + 0 ppt * 408 cfs)/(408 cfs + X) = 22.35 ppt

X = 1,192 cfs ocean water

<u>Nitrogen Target</u>: The nitrogen target load in lbs per day is calculated by combining all water inputs and multiplying by the threshold concentration and the appropriate conversion factors.

(408 cfs + 1,192 cfs)*(0.646)*(8.34)*(0.45 mg/l) = 3,879 lbs/day

The nitrogen concentration at the seaward boundary is 0.28 mg/l (from Oviattet al., Annual Primary Production in Narragansett Bay with no Bay-Wide Winter-Spring*** (2001)). The ocean load can then be calculated:

Ocean load = 1,192 cfs * (0.646)*(8.34)*(0.28 mg/l) = 1,798 lbs/day

Based on the overall flow of the estuary (average of summers 2004 and 2005), the allowable TN load to the Taunton River Estuary, including both ocean and watershed loads, is 3,879 lbs/day.¹⁰

¹⁰ To provide a check on this calculation, EPA calculated the predicted TN concentration in the estuary using calculated loads from 2004-05 using the same mass balance equation. Using the calculated watershed load of 4,228 lbs/day and an ocean load of 1,798 lbs/day as calculated above, the predicted concentration in the estuary is 0.70

NPDES No. MA0100897 Fact Sheet

The load from the ocean is 1,798 lbs/day, leaving an allowable load of **2,081** lbs/day from watershed sources. As noted above, actual loads in 2004-05 averaged 4,228 lbs/day. This means a reduction in watershed loads of 2,147 lbs/day, or approximately 51%, is required in order to meet water quality standards in the Taunton River Estuary.¹¹

Clearly, the required load reduction is greater than the total load currently discharged from the Taunton WWTP and cannot be achieved only through permit limits on this facility. Furthermore, the reduction should be fairly allocated among all discharges to the estuary. EPA notes that all the wastewater treatment plants contributing to the Taunton River are due for permit reissuance, and it is EPA's intent to include nitrogen limits in those permits as appropriate, consistent with this analysis. In doing so, EPA considers not only the facility's current discharges, but their potential discharges under their approved design flows. As this analysis consistent with the analysis done by RIDEM for Narragansett Bay facilities. (RIDEM, 2004) See Table 9. This accounts for the fact that a facility discharging at an annual average flow equal to its design flow will average less than design flow during the drier summer months.

For purposes of allocating the required load reduction, EPA first notes that nonpoint sources are unlikely to be reduced by 51% (the overall reduction required in the estuary), and that therefore a higher proportion of the reduction will be allocated to wastewater point sources in the estuary. This is consistent with approaches in approved TMDLs in Massachusetts and elsewhere. EPA considers a 20% nonpoint source (NPS) reduction to be a reasonably aggressive target for nonpoint source reduction in this watershed based on the prevalence of regulated MS4 stormwater discharges, trends in agricultural uses and population, and potential reductions in atmospheric deposition through air quality programs. EPA notes that should nonpoint source reductions fail to be achieved, permit limits for WWTPs in the watershed shall be revisited to ensure that water quality standards are met.

Using the baseline NPS load of 1,428 lbs/day from 2004-05, as shown in Table 7, a 20% reduction would result in a NPS load of 1,142 lbs/day. This leaves an available load for wastewater discharges of 939 lbs/day. Of the eleven facilities discharging to the watershed, five are minor discharges (< 1 MGD) with a combined load of less than 50 lbs/day. These facilities are considered de minimis contributors for the purposes of this analysis and are not analyzed further here.

To determine an equitable load allocation, EPA first determined the permit limit that would be required to meet the allowable load if a uniform limit were applied to all facilities. While permit limits are generally set to be more stringent on larger dischargers/direct discharges to impaired waters, calculating a uniform limit allows EPA to determine the range of options for permit limits. As shown in Table 9 below, a uniform permit limit on all discharges > 1 MGD in the Taunton would have to be between 3.4 and 3.5 mg/l for the allowable loading threshold to be met. For the largest discharges such at Taunton, therefore, a 3.4 mg/l limit represents the upper bound of possible permit limits to meet the water quality requirement. For a lower bound on

mg/l. The monitoring data indicates that the average TN concentration was 0.73 mg/l, within 5% of the predicted value.

¹¹Ocean loads are not considered controllable.

NPDES No. MA0100897 Fact Sheet

potential permit limits, EPA notes that the currently accepted limit of technology (LOT) for nitrogen removal is a seasonal average of 3.0 mg/l.

Table 9.					
	Design	Percent delivered	Limit assumption:	Limit assumption:	Limit assumption:
WWTF	Flow (MGD)	to estuary	3.3	3.4	3.5
Taunton	8.4	100%	208	214	221
Somerset	4.2	100%	104	107	110
Brockton	18	89%	397	409	421
Bridgewater	1.44	96%	34	35	36
Mansfield	3.14	83%	65	67	69
Middleboro	2.16	92%	49	51	52
Smaller facilitie	s (at current load	ls)	46	46	46
Total			903	929	955

Given the determination that the maximum possible limit is less than 4 mg/l, and that upgrades to meet the most stringent permit limits are more cost-effective at facilities with the highest flows and highest proportion of the load delivered to the estuary, EPA concludes that a LOT permit limit of 3.0 mg/l (seasonal average) is required for the Taunton WWTP. The Taunton WWTP is the second largest discharger to the Taunton River watershed, is responsible for approximately 14% of watershed loads, and discharges directly to the upper portion of the Taunton River estuary, with no potential for uptake or attenuation of its nitrogen discharges.

EPA notes that this will mean the potential for somewhat higher, although still stringent, nitrogen limits at some of the smaller dischargers in the Taunton River watershed. Table 10 shows an example permitting scenario that would meet the allowable loading threshold. In this particular example permit limits for the Brockton AWRF (the largest discharger) and Somerset WWTP (the third largest discharge and a direct discharger to the estuary) are also set at 3.0 mg/l; and the remaining three facilities (Bridgewater, Mansfield and Middleboro) are set at 5.5 mg/l. Final determinations as to the permit limits on these facilities will be made in each individual permit issuance.

WWTF	Design Flow (MGD)	Percent delivered to estuary	Potential permit limit	Load discharged (lbs/d) at 90% design flow	Load delivered to Estuary
Taunton	8.4	100%	3	189	189
Somerset	4.2	100%	3	95	95
Brockton	18	89%	3	405	361
Bridgewater	1.44	96%	5.5	59	57
Mansfield	3.14	83%	5.5	130	108
Middleboro	2.16	92%	5.5	89	82
Smaller facilities	(at current loads)	1	1		46
Total					938

Table 10.

For these reasons, EPA has included a seasonal average total nitrogen limit of 3.0 mg/l (May to October) in the new draft permit.¹² The seasonal limit shall be applied on a rolling basis (e.g. the average reported for June shall include May and June of the reporting year as well as July through October of the preceding year). Also, in accordance with 40 CFR 122.45(f), EPA is imposing a seasonal average mass limit of 210 lbs/day, also applicable during the months of May through October. This mass limit is based on the seasonal average concentration limit and the design flow of the facility, and represents the highest load that the facility can discharge consistent with achieving water quality standards. The sampling frequency is three times per week. The permit contains a compliance schedule for meeting the nitrogen limits (see Permit Section 1.G); EPA encourages the permittee and others to provide comments on the specific milestone and deadlines included in that schedule.

Consistent with the seasonal analysis, EPA has not included nitrogen limits for the timeframe of November through March because these months are not the most critical period for phytoplankton growth. As noted earlier, EPA is imposing a condition requiring the permittee to optimize nitrogen removal during the wintertime. The summer limits and the winter optimization requirements will serve to keep the annual discharge load low. In combination, the numeric limitations and the optimization requirements are designed to ensure that the discharge does not cause or contribute to violations of applicable water quality standards, including narrative water quality criterion for nutrients, in accordance with Section 301(b)(1)(C) of the CWA.

EPA also notes that while the permit limit was set based on standards in the Taunton River Estuary, the limit is also protective of water quality standards in Mount Hope Bay under Massachusetts and Rhode Island water quality standards. Mount Hope Bay receives much greater dilution by ocean water, so that the nitrogen concentrations resulting from Taunton River loadings will be lower in the Bay than the 0.45 mg/l being met in the Taunton River Estuary. While other loads to Mount Hope Bay (particularly the Fall River WWTP) will need to be addressed as well, the reduction in nitrogen loadings from the Taunton River will ensure that those discharges do not cause or contribute to nitrogen-related impairments in Mount Hope Bay.

6. Ammonia-Nitrogen

The draft permit also carries over the ammonia-nitrogen limits of the current permit of 1 mg/l average monthly and average weekly, and 2 mg/l maximum daily, in the June to September period. EPA notes that the new 3 mg/l total nitrogen limits, once in effect, should be sufficient to ensure that ammonia-nitrogen concentrations are below these limits. The facility had one violation of the monthly average permit limit and two violations of the weekly average and daily maximum limits in the period June 2010 to June 2012. See Table 1.

¹² The May to October seasonal period is consistent with other Narragansett Bay-related nitrogen limits. See Upper Blackstone Water Pollution Abatement District, MA01002369. The Mount Hope Bay Monitoring Program did not include May and October sampling, so those months were not explicitly included in the loading analysis. However, the Narragansett Bay Fixed Site Monitoring Program extends through October and includes limited data at the end of May and supports the need for permit limits in those months. For example, in 2006 chlorophyll-a concentrations in the last week of May averaged 13 ug/l with a maximum of 25 ug/l, with an average DO at the surface sonde of less than 5.0 mg/l. In 2005, chlorophyll-a concentrations from October 1 through 5 averaged 15 ug/l, with a maximum of 45 ug/l; DO concentrations measured at the near-bottom datasonde were less than 5.0 mg/l for approximately 5% of that time.

7. Phosphorus

EPA also received comments contending that an effluent limitation on phosphorus was necessary to ensure that water quality standards are met in the immediate vicinity of the discharge. Phosphorus is generally the 'limiting nutrient' in freshwater systems and therefore the focus of control with respect to eutrophication,. While the segment of the Taunton River that receives the discharge is classified as marine water, salinities are quite low in the vicinity of the discharge, conditions under which phosphorus may cause or contribute to water quality violations. EPA therefore reviewed the available information regarding phosphorus in the immediate receiving water to determine whether an effluent limit is required.

Phosphorus data collected during the Mount Hope Bay Monitoring Program just upstream at Weir Village (Plain Street, Taunton) indicate total phosphorus concentrations averaged 0.10 mg/l (range 0.06-0.19) in 2004 and 0.70 mg/l (range 0.65-0.13) in 2005. Total nitrogen concentrations were also monitored, and the average total nitrogen/total phosphorus (TN/TP) ratio was 19 (range 11 to 30), consistent with expected phosphorus limitation in this area. However, upstream facilities have implemented permit limits on their phosphorus discharges since 2005. The Taunton River Watershed Association (TRWA) monitors sites upstream (Plain Street, Taunton) and downstream (Center Street/Berkley Bridge). TRWA phosphorus data for April to October 2010 averaged 0.12 mg/l at both the upstream and downstream sites. In 2011, the average concentration was 0.08 mg/l at both sites.¹³ The 2011 concentration is below the EPA-recommended Gold Book concentration of 0.1 mg/l, which has been used by EPA as the basis for permit limits in numerous permit proceedings as an interpretation of the Massachusetts narrative water quality standard for nutrients. See, e.g., In re Upper Blackstone Water Pollution Abatement District, 14 E.A.D. (2010). While the Taunton WWTP does not monitor phosphorus discharges under its current permit, these data do not indicate discernable increases in total phosphorus concentrations attributable to the Taunton WWTP.

Receiving water quality data is limited with respect to other indicators of eutrophic conditions in the immediate vicinity of the discharge. Dissolved oxygen data was not collected in the Mount Hope Bay Monitoring Program, but monthly monitoring by the TRWA did not document any violations of the DO standard. No chlorophyll-a data was collected in either program. MassDEP monitoring in 2006 did not include this portion of the Taunton River; the most downstream station was at the South Street East/Old Colony Bridge (Taunton/Raynham), several river miles upstream. The most recent MassDEP Water Quality Assessment from 2001 found that this segment of the Taunton River "Supports" the Aquatic Life use, although the only data cited were toxicity test results for the Taunton WWTP (including ambient toxicity testing from receiving water at Weir Village).

Based on the available information, particularly the recent TRWA total phosphorus data showing instream concentrations approximately equal to the Gold Book value (averaging 0.1 mg/l in 2010-11) both upstream and downstream of the discharge, there is insufficient basis to conclude that phosphorus discharges from the Taunton WWTP cause, have reasonable potential to cause, or contribute to violations of water quality standards in the Taunton River. EPA therefore has included a monitoring requirement for phosphorus in the Draft Permit, but no effluent limit.

¹³ Non-detects included at detection limit of 0.05 mg/l.

NPDES No. MA0100897 Fact Sheet

EPA encourages the permittee to provide flexibility in its facility planning so that phosphorus removal may be incorporated at a later date if necessary.

8. Metals

The current permit for this facility contains an effluent limit for total recoverable copper based on the freshwater criteria for class B waters. The correct criteria for SB waters is set forth below in terms of dissolved metals (form used for water quality standard) and total recoverable metals (used for permit limits). See 314 CMR 4.05(5)(e).

Dissolved Criteria CMC ug/l	Dissolved Criteria CCC ug/l	Translator	Total Criteria CMC ug/l	Total Criteria CCC ug/l
4.8	3.1	0.83	5.8	3.7

Permit limits are calculated based on the meeting the criteria in the receiving water under 7Q10 conditions after accounting for the background concentration in the receiving water.

Mass balance:

```
(Upstream 7Q10 flow)*(Background) + (Taunton WWTP design flow)*(permit limit) = Criteria
(Upstream 7Q10 flow + Taunton WWTP flow)
```

Where: Upstream flow = 31.6 cfs Taunton flow = 13 cfs Background copper = 2 ug/l(tr) (median of upstream concentration from WET reports) Criteria = CCC (3.7 ug/l tr) for average monthly permit limit CMC (5.8 ug/l tr) for daily maximum permit limit

The resulting permit limits are:

Average monthly = 8 ug/l Maximum Daily = 15 ug/l

Average Monthly Mass Loading Limits = (constant)(chronic criteria mg/l)(design Q mgd)

(8.34)(0.008 mg/l)(8.4 mgd) = 0.56 lbs/Day

The average monthly limit for total recoverable copper based on the chronic water quality criteria will be 8 ug/l and the maximum daily limit, based on the acute criteria, will be 15 ug/l. These limits are made more stringent than those in the existing permit based upon the use of salt water criteria and revised dilution.

EPA also reviewed analytical data submitted in connection with the Taunton WET Reports to determine whether the facility discharges other toxic metals. Data from samples of the effluent

NPDES No. MA0100897 Fact Sheet

and receiving water for the period February 2008 through August 2011 are set forth in Table 11 (attachment), along with the relevant water quality criteria for each parameter. The facility discharges none of these metals at concentrations above the water quality criteria, so no limits are required.

<u>Whole Effluent Toxicity</u> (WET) - Under Section 301(b)(1)(C) of the CWA, discharges are subject to effluent limitations based on water quality standards. The MA SWQS include the following narrative statement and requires that EPA criteria established pursuant to Section 304(a)(1) of the CWA be used as guidance for interpretation of the following narrative criteria: "All surface waters shall be free from pollutants in concentrations or combinations that are toxic to humans, aquatic life or wildlife."

National studies conducted by the EPA have demonstrated that domestic sources contribute toxic constituents. These constituents include metals, chlorinated solvents, aromatic hydrocarbons and others. The Region's current policy is to include toxicity testing requirements in all permits, while Section 101(a) (3) of the CWA specifically prohibits the discharge of toxic pollutants in toxic amounts.

Based on the potential for toxicity resulting from domestic sewage, in accordance with EPA national and regional policy, and in accordance with MassDEP policy, the draft permit includes acute toxicity limitations and monitoring requirements. (See *Policy for the Development of Water Quality-Based Permit Limitations for Toxic Pollutants*, 50 Fed. Reg. 30,784 (July 24, 1985); EPA, *Technical Support Document for Water Quality-Based Toxics Control* (September, 1991); and MassDEP, *Implementation Policy for the Control of Toxic Pollutants in Surface Waters* (February 23, 1990)).

Pursuant to EPA, Region I and MassDEP policy, discharges having a dilution factor less than 100:1 (3.4:1 for this discharge) require acute and chronic toxicity testing and an acute LC₅₀ limit of \geq 100%. The draft permit requires the permittee to conduct four chronic and acute WET tests per year. The tests use the species, <u>Ceriodaphnia dubia</u>, in accordance with existing permit conditions, and are to be conducted in accordance with the EPA Region I Toxicity protocol found in the draft permit Attachment A for the chronic test and Attachment B for the acute test. While the receiving water has been determined to be Class SB (seawater), the location where the permittee draws its upstream dilution water is freshwater. MassDEP has therefore requested that the freshwater toxicity protocol continue to be used for this discharge. The prior permit'ss use of the single "chronic (and modified acute)" test has been revised to two separate tests, consistent with the requirement to use approved test methods.

The chronic no observable effects concentration (C-NOEC) limit is calculated to be greater than or equal to the effluent concentration in the receiving water. The inverse of the receiving water concentration (chronic dilution factor) multiplied by one hundred is used to calculate the chronic C-NOEC as a percent limit. $(1/3.4)(100) \ge 29\%$

VII. INDUSTRIAL PRETREATMENT PROGRAM

The permittee is required to administer a pretreatment program based on the authority granted under 40 CFR 122.44(j), 40 CFR Part 403 and Section 307 of the Act. The permittee's pretreatment program received EPA approval on July 31, 1982 and, as a result, appropriate

NPDES No. MA0100897 Fact Sheet

pretreatment program requirements were incorporated into the previous permit, which were consistent with that approval and federal pretreatment regulations in effect when the permit was issued.

The Federal Pretreatment Regulations in 40 CFR Part 403 were amended in October 1988, in July 1990, and again in October 2005. Those amendments established new requirements for implementation of pretreatment programs. Upon reissuance of this NPDES permit, the permittee is obligated to modify its pretreatment program to be consistent with current Federal Regulations. Those activities that the permittee must address include, but are not limited to, the following: (1) develop and enforce EPA approved specific effluent limits (technicallybased local limits); (2) revise the local sewer-use ordinance or regulation, as appropriate, to be consistent with Federal Regulations; (3) develop an enforcement response plan; (4) implement a slug control evaluation program; (5) track significant noncompliance for industrial users; and (6) establish a definition of and track significant industrial users.

These requirements are necessary to ensure continued compliance with the POTW's NPDES permit and its sludge use or disposal practices.

In addition to the requirements described above, the draft permit requires the permittee to submit to EPA in writing, within 180 days of the permit's effective date, a description of proposed changes to permittee's pretreatment program deemed necessary to assure conformity with current federal pretreatment regulations. These requirements are included in the draft permit to ensure that the pretreatment program is consistent and up-to-date with all pretreatment requirements in effect. Lastly, the permittee must continue to submit, annually by October 1, a pretreatment report detailing the activities of the program for the twelve month period ending 60 days prior to the due date.

VIII. OPERATION AND MAINTENANCE OF THE SEWER SYSTEM

EPA regulations set forth a standard condition for "Proper Operation and Maintenance" that is included in all NPDES permits. *See* 40 CFR § 122.41(e). This condition is specified in Part II.B.1 (General Conditions) of the draft permit and it requires the proper operation and maintenance of all wastewater treatment systems and related facilities installed or used to achieve permit conditions.

EPA regulations also specify a standard condition to be included in all NPDES permits that specifically imposes on permittees a "duty to mitigate." *See* 40 CFR § 122.41(d). This condition is specified in Part II.B.3 of the draft permit and it requires permittees to take all reasonable steps – which in some cases may include operations and maintenance work - to minimize or prevent any discharge in violation of the permit which has the reasonable likelihood of adversely affecting human health or the environment.

Proper operation of collection systems is critical to prevent blockages and equipment failures that would cause overflows of the collection system (sanitary sewer overflows, or SSOs), and to limit the amount of non-wastewater flow entering the collection system (inflow and infiltration or I/I^{14}). I/I in a collection system can pose a significant environmental problem because it may

^{14 &}quot;Infiltration" is groundwater that enters the collection system through physical defects such as cracked pipes, or

NPDES No. MA0100897 Fact Sheet

displace wastewater flow and thereby cause, or contribute to causing, SSOs. Moreover, I/I could reduce the capacity and efficiency of the treatment plant and cause bypasses of secondary treatment. Therefore, reducing I/I will help to minimize any SSOs and maximize the flow receiving proper treatment at the treatment plant. MassDEP has stated that the inclusion in NPDES permits of I/I control conditions is a standard State Certification requirement under Section 401 of the CWA and 40 CFR § 124.55(b).

Therefore, specific permit conditions have been included in Part I.B. and I.C. of the draft permit. These requirements include mapping of the wastewater collection system, preparing and implementing a collection system operation and maintenance plan, reporting unauthorized discharges including SSOs, maintaining an adequate maintenance staff, performing preventative maintenance, controlling infiltration and inflow to the extent necessary to prevent SSOs and I/I related-effluent violations at the wastewater treatment plant, and maintaining alternate power where necessary. These requirements are intended to minimize the occurrence of permit violations that have a reasonable likelihood of adversely affecting human health or the environment.

Several of the requirements in the new draft permit were not included in the current permit or the previous draft permit, including collection system mapping, and preparation of a collection system operation and maintenance plan. EPA has determined that these additional requirements are necessary to ensure the proper operation and maintenance of the collection system and has included schedules for completing these requirements in the draft permit.

Because Raynham and Dighton each own and operate collection systems that discharge to the Taunton treatment works, these municipalities have been included as co-permittees for the specific permit requirements discussed in the paragraph above. The historical background and legal framework underlying this co-permittee approach is set forth in Attachment C to this Fact Sheet, EPA Region 1 NPDES Permitting Approach for Publicly Owned Treatment Works that Include Municipal Satellite Sewage Collection Systems. The town of Norton is not a co-permittee due to the low number of homes tied in to the Taunton collection system.

IX. COMBINED SEWER OVERFLOWS

A. Combined Sewer System

The City of Taunton's sewer system is partially combined, with at least 300 manhole covers in the system had holes drilled in them so that they act as catch basins during storm events, and an additional 33 manholes had combined drainage and sanitary pipelines in the same structure There is one active combined sewer overflow (CSO) located on West Water Street, Outfall 004. Pursuant to the 2008 AO, the City is required to continue working on improving its collection system and to evaluate its ability to eliminate the CSO outfall through the collection system improvements. If the collection system improvements by themselves will not eliminate the CSO outfall, the AO requires that the City submit a plan and schedule for additional options; the target

deteriorated joints. "Inflow" is extraneous flow entering the collection system through point sources such as roof leaders, yard and area drains, sump pumps, manhole covers, tide gates, and cross connections from storm water systems.

NPDES No. MA0100897 Fact Sheet

elimination date set in the AO is October 2013. CSO discharges are subject to the conditions set forth in Part I.F. of the Draft Permit

B. Regulatory Framework

CSOs are point sources subject to NPDES permit requirements for both water-quality based and technology-based requirements but are not subject to the secondary treatment regulations applicable to publicly owned treatment works in accordance with 40 CFR §133.103(a).

As noted above, Section 301(b)(1)(C) of the Clean Water Act of 1977 mandated compliance with water quality standards by July 1, 1977. Technology-based permit limits must be established for best conventional pollutant control technology (BCT) and best available technology economically achievable (BAT) based on best professional judgment (BPJ) in accordance with Section 301(b) and Section 402(a) of the Water Quality Act Amendments of 1987 (WQA).

The framework for compliance with Clean Water Act requirements for CSOs is set forth in EPA's National CSO Control Policy, 59 Fed. Reg. 18688 (1994). It sets the following objectives:

 To ensure that if the CSO discharges occur, they are only as a result of wet weather;
 To bring all wet weather CSO discharge points into compliance with the technology based requirements of the CWA and applicable federal and state water quality standards; and

3) To minimize water quality, aquatic biota, and human health impacts from wet weather flows.

The CSO Control Policy also established as a matter of national policy the minimum BCT/BAT controls that represent the BPJ of the agency on a consistent, national basis. These are the "nine minimum controls" defined in the CSO Control Policy and set forth in the Draft Permit Part 1.e.1.a (1) through (9): (1) proper operation and maintenance of the sewer system and the CSOs, (2) maximum use of the collection system for storage, (3) review pretreatment programs to assure that CSO impacts are minimized, (4) maximization of flow to the POTW for treatment, (5) prohibition of dry weather overflows, (6) control of solid and floatable materials in CSOs, (7) pollution prevention programs, (8) public notification to ensure that the public receives adequate notification of CSO occurrences and CSO impacts, and (9) monitoring to effectively characterize CSO impacts and the efficacy of CSO controls. Massachusetts has established similar requirements for CSO permits. MassDEP, *Guidance for Abatement of Pollution from CSO Discharges* (1997).

C. Permit Requirements

In accordance with the National CSO Control Policy, the draft permit contains the following conditions for CSO discharges:

(i) Dry weather discharges from CSO outfalls are prohibited. Dry weather discharges must be immediately reported to EPA and MassDEP.

(ii) During wet weather, the discharges must not cause any exceedance of water quality standards. Wet weather discharges must be monitored and reported as specified in the permit.

(iii) The permittee shall meet the technology-based nine minimum controls, set forth above, complying with the implementation levels as set forth in Part I.F.2 of the draft permit.

(iv) The permittee shall submit updated documentation on its implementation of the Nine Minimum Controls within 6 months of the effective date of the permit, and shall provide an annual report on monitoring results from CSO discharges and the status of CSO abatement projects by April 30 of each year.

X. SLUDGE INFORMATION AND REQUIREMENTS

The Taunton WWTP produces approximately 1655.29 dry metric tons of sludge each year. Section 405(d) of the CWA requires that sludge conditions be included in all POTW permits. Primary and secondary thickened sludge from the Taunton WWTF is currently trucked off-site to the Taunton Municipal Sanitary Landfill. If the ultimate sludge disposal method changes, the permittee must notify EPA and MassDEP and the requirements pertaining to sludge monitoring and other conditions would change accordingly (See enclosed Sludge Guidance Document).

XI. UNAUTHORIZED DISCHARGES

This permit authorizes discharges only from the outfalls listed in Part I.A.1 and I.D of this permit, in accordance with the terms and conditions of this permit. Discharges of wastewater from any other point sources are not authorized by the permit and shall be reported in accordance with Section D.1.e. (1) of the General Requirements of the permit (Twenty-four hour reporting).

XII. ENDANGERED SPECIES ACT

Section 7(a) of the Endangered Species Act of 1973, as amended (ESA) grants authority to and imposes requirements upon Federal agencies regarding endangered or threatened species of fish, wildlife, or plants ("listed species") and habitat of such species that has been designated as critical (a "critical habitat"). The ESA requires every Federal agency, in consultation with and with the assistance of the Secretary of Interior, to insure that any action it authorizes, funds, or carries out, in the United States or upon the high seas, is not likely to jeopardize the continued existence of any listed species or result in the destruction or adverse modification of critical habitat.

EPA has reviewed the federal endangered or threatened species of fish, wildlife, or plants to determine if any listed species might potentially be impacted by the re-issuance of this NPDES permit. The only listed species that have the potential to be present in the vicinity of the Taunton WWTP is the Atlantic sturgeon (*Acipenser oxyrinchus*).

Based on the analysis of potential impacts to Atlantic sturgeon presented in Attachment D to this Fact Sheet, EPA has determined that impacts to Atlantic sturgeon from the discharge at Taunton

S. Exh. 32 NPDES No. MA0100897 Fact Sheet

WWTP, if any, will be insignificant or discountable. Attachment D provides the complete discussion of EPA's Endangered Species Act assessment as it relates to the renewal of the Taunton WWTP's NPDES permit.

XIII. ESSENTIAL FISH HABITAT

Under the 1996 Amendments (PL 104-267) to the Magnuson-Stevens Fishery Conservation and Management Act (16 U.S.C. § 1801 et seq. (1998)), EPA is required to consult with the National Marine Fisheries Services (NMFS) if EPA's action or proposed actions that it funds, permits, or undertakes, may adversely impact any essential fish habitat as: waters and substrate necessary to fish for spawning, breeding, feeding, or growth to maturity (16 U.S.C. § 1802 (10)). Adversely impact means any impact which reduces the quality and/or quantity of EFH (50 C.F.R. § 600.910 (a)). Adverse effects may include direct (e.g., contamination or physical disruption), indirect (e.g., loss of prey, reduction in species' fecundity), site-specific or habitat-wide impacts, including individual, cumulative, or synergistic consequences of actions. Essential fish habitat is only designated for species for which federal fisheries management plans exist (16 U.S.C. § 1855(b) (1) (A)). EFH designations for New England were approved by the U.S. Department of Commerce on March 3, 1999. The Taunton River is not covered by the EFH designation for riverine systems and is not included within the scope of the EFH designation for Mount Hope Bay. Therefore EPA has determined that a formal EFH consultation with NMFS is not required.

XIV. MONITORING AND REPORTING

The effluent monitoring requirements have been established to yield data representative of the discharge under authority of Section 308 (a) of the CWA in accordance with 40 CFR §§122.41 (j), 122.44 (l), and 122.48.

The Draft Permit includes new provisions related to Discharge Monitoring Report (DMR) submittals to EPA and the State. The Draft Permit requires that, no later than one year after the effective date of the permit, the permittee submit all monitoring data and other reports required by the permit to EPA using NetDMR, unless the permittee is able to demonstrate a reasonable basis, such as technical or administrative infeasibility, that precludes the use of NetDMR for submitting DMRs and reports ("opt-out request").

In the interim (until one year from the effective date of the permit), the permittee may either submit monitoring data and other reports to EPA in hard copy form, or report electronically using NetDMR.

NetDMR is a national web-based tool for regulated CWA permittees to submit discharge monitoring reports (DMRs) electronically via a secure Internet application to U.S. EPA through the Environmental Information Exchange Network. NetDMR allows participants to discontinue mailing in hard copy forms under 40 CFR § 122.41 and § 403.12. NetDMR is accessed from the following url: <u>http://www.epa.gov/netdmr</u>. Further information about NetDMR, including contacts for EPA Region 1, is provided on this website.

EPA currently conducts free training on the use of NetDMR, and anticipates that the availability of this training will continue to assist permittees with the transition to use of NetDMR. To participate in upcoming trainings, visit <u>http://www.epa.gov/netdmr</u> for contact information for

NPDES No. MA0100897 Fact Sheet

Massachusetts.

The Draft Permit requires the permittee to report monitoring results obtained during each calendar month using NetDMR, no later than the 15th day of the month following the completed reporting period. All reports required under the permit shall be submitted to EPA as an electronic attachment to the DMR. Once a permittee begins submitting reports using NetDMR, it will no longer be required to submit hard copies of DMRs or other reports to EPA and will no longer be required to submit hard copies of DMRs to MassDEP. However, permittees must continue to send hard copies of reports other than DMRs to MassDEP until further notice from MassDEP.

The Draft Permit also includes an "opt-out" request process. Permittees who believe they can not use NetDMR due to technical or administrative infeasibilities, or other logical reasons, must demonstrate the reasonable basis that precludes the use of NetDMR. These permittees must submit the justification, in writing, to EPA at least sixty (60) days prior to the date the facility would otherwise be required to begin using NetDMR. Opt-outs become effective upon the date of written approval by EPA and are valid for twelve (12) months from the date of EPA approval. The opt-outs expire at the end of this twelve (12) month period. Upon expiration, the permittee must submit DMRs and reports to EPA using NetDMR, unless the permittee submits a renewed opt-out request sixty (60) days prior to expiration of its opt-out, and such a request is approved by EPA.

Until electronic reporting using NetDMR begins, or for those permittees that receive written approval from EPA to continue to submit hard copies of DMRs, the Draft Permit requires that submittal of DMRs and other reports required by the permit continue in hard copy format. Hard copies of DMRs must be postmarked no later than the 15th day of the month following the completed reporting period.

XV. STATE PERMIT CONDITIONS

The NPDES Permit is issued jointly by the U. S. Environmental Protection Agency and the Massachusetts Department of Environmental Protection under federal and state law, respectively. As such, all the terms and conditions of the permit are, therefore, incorporated into and constitute a discharge permit issued by the MassDEP Commissioner.

XVI. GENERAL CONDITIONS

The general conditions of the permit are based primarily on the NPDES regulations 40 CFR §§122 through 125 and consist primarily of management requirements common to all permits.

XVII. STATE CERTIFICATION REQUIREMENTS

EPA may not issue a permit unless MassDEP certifies that the effluent limitations included in the permit are stringent enough to assure that the discharge will not cause the receiving water to violate State water quality standards, or waives certification. EPA has requested permit certification by the State pursuant to 40 CFR §124.53 and expects the draft permit will be certified.

NPDES No. MA0100897 Fact Sheet

XVIII. COMMENT PERIOD, HEARING REQUESTS, AND PROCEDURES FOR FINAL DECISIONS

All persons, including applicants, who believe any condition of the permit is inappropriate must raise all issues and submit all available arguments and all supporting material for their arguments in full by the close of the public comment period to Susan Murphy, U.S. Environmental Protection Agency, 5 Post Office Square, Suite 100 (OEP06-1), Boston, MA 02109. Any person prior to such date may submit a request in writing for a public hearing to consider the draft permit to EPA and the State Agency. Such requests shall state the nature of the issues to be raised in the hearing. A public hearing may be held after at least thirty days public notice whenever the Regional Administrator finds that response to this notice indicates significant public interest. In reaching a final decision on the draft permit the Regional Administrator will respond to all significant comments and make these responses available to the public at EPA's Boston office.

Following the close of the comment period, and after the public hearing, if held, the Regional Administrator will issue a final permit decision and forward a copy of the final decision to the applicant and to each person who has submitted written comments or requested notice.

XIX. EPA CONTACT

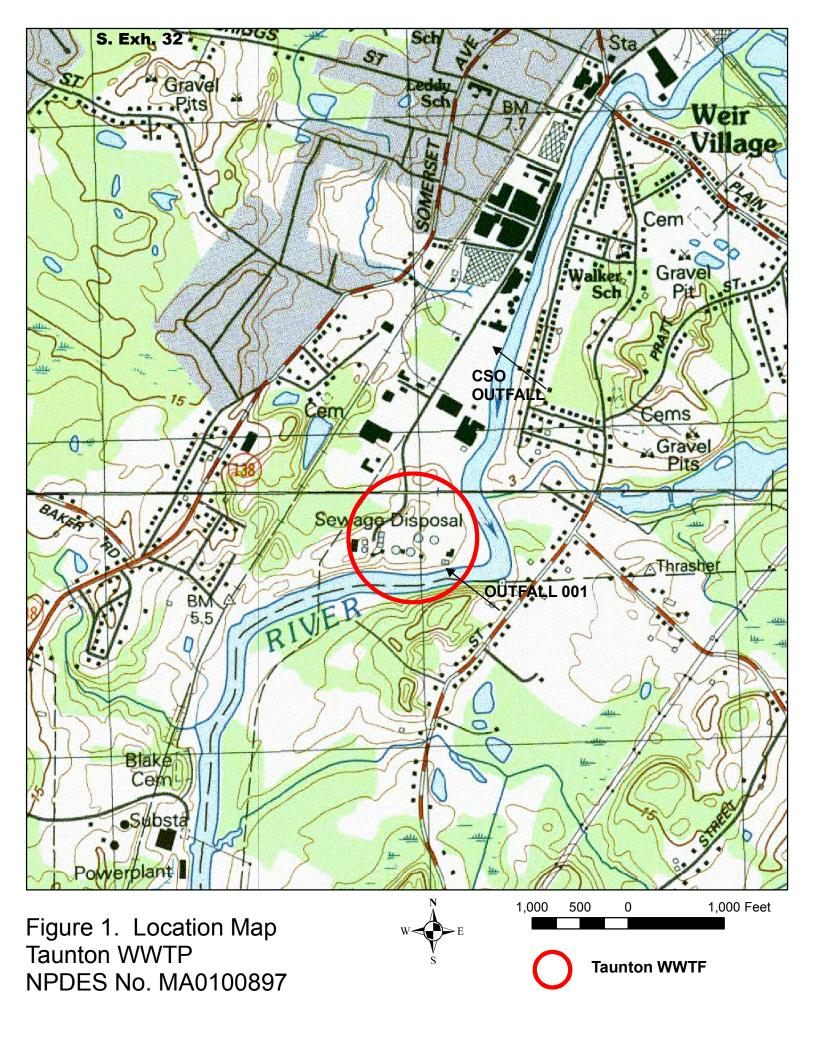
Requests for additional information or questions concerning the draft permit may be addressed Monday through Friday, between the hours of 9:00 a.m. and 5:00 p.m., to :

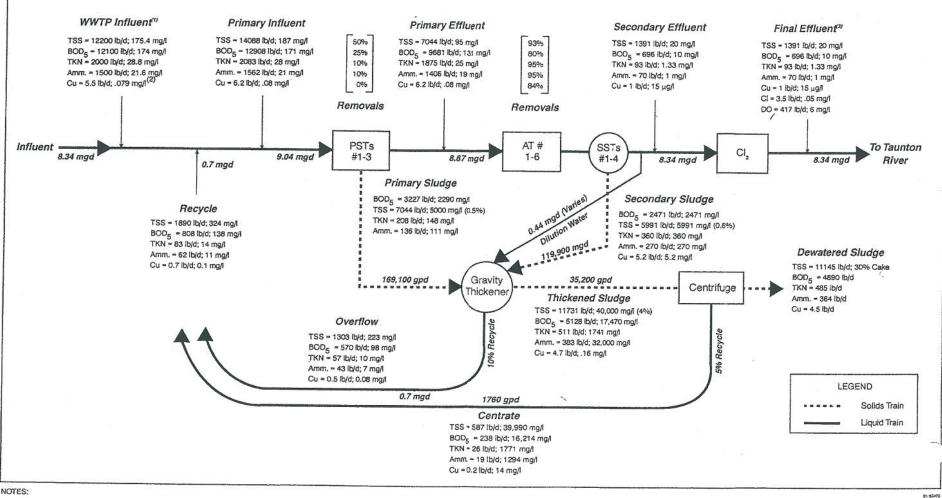
Susan Murphy U.S. Environmental Protection Agency 5 Post Office Square, Suite 100 (OEP06-1) Boston, MA 02109 Telephone: (617) 918-1534 Fax: (617) 918-0534 Email: <u>murphy.susan@epa.gov</u>

Claire Golden Massachusetts Department of Environmental Protection 205B Lowell Street Wilmington, MA 01887 Telephone: (978) 694-3244 Fax (978) 694-3498 Email: claire.golden@state.ma.us

> Stephen Perkins, Director Office of Ecosystem Protection U.S. Environmental Protection Agency

Date





NOTES:

1. The influent loads are based on values given in Appendix K of the RFP; "Sewerage Flow and Load Allowances Taunton WWTP Planning Criteria".

2. Copper loading value is estimated based on average concentration determined from quarterly sampling data reported by OMI, included in the RFP.

3. Recycle flows and loads based on continuous operation under average design conditions. Dilution water loads are negligible and are not included in the calculation.

4. Secondary system removals calculated based on meeting NPDES permit units. It is expected that these removal rates are conservative.

TAUNTON WWTP UPGRADE AND MODIFICATIONS MASS BALANCE

			BOD5					CBOD5			Total Resid	dual Chlorine	Fecal	Coliform
Monitoring	Average	Average	Average	Average	Maximum	Average	Average	Average	Average	Maximum	Average	Maximum	Average	Maximum
Period End Date	Monthly	Weekly	Monthly	Weekly	Daily	Monthly	Weekly	Monthly	Weekly	Daily	Monthly	Daily	Monthly	Daily
	lb/day	lb/day	mg/L	mg/L	mg/L	lb/day	lb/day	mg/L	mg/L	mg/L	~	ng/L	5	100mL
06/30/2010		Te	est Not Requ	uired	U	76	159	2	3	9	0.028	0.047	4	150
07/31/2010		Τe	est Not Requ	uired		133	264	3	6	18	0.028	0.053	4	380
08/31/2010			est Not Requ			96	214	2	5	6	0.024	0.07	6	280
09/30/2010			est Not Requ			50	199	1	4	6	0.019	0.05	1	6
10/31/2010		Τe	est Not Requ	uired		20	79	0	2	5	0.02	0.06	2	6
11/30/2010	386	572	7	10	19		Te	est Not Requ	uired	•	0.018	0.05	8	86
12/31/2010	446	785	8	15	20		Te	est Not Requ	uired		0.02	0.047	3	190
01/31/2011	404	844	7	15	25		Te	est Not Requ	uired		0.021	0.057	2	14
02/28/2011	721	433	10	8	37		Te	est Not Requ	uired		0.025	0.06	1	4
03/31/2011	298	1734	4	20	17		Te	est Not Requ	uired		0.024	0.077	3	10
04/30/2011		Τe	est Not Requ	uired		193	302	3	5	12	0.022	0.063	3	12
05/31/2011		Te	est Not Requ	uired		243	365	4	6	11	0.02	0.057	3	35
06/30/2011		Te	est Not Requ	uired		102	278	2	5	9	0.02	0.05	2	8
07/31/2011		Τe	est Not Requ	uired		87	289	2	6	8	0.012	0.04	21	97
08/31/2011		Τe	est Not Requ	uired		0	0	0	0	0	0.015	0.067	23	130
09/30/2011		Te	est Not Requ	uired		103	156	2	2	6	0.01	0.05	41	260
10/31/2011		Te	est Not Requ	uired		91	162	1	3	6	0.009	0.053	12	55
11/30/2011	776	1857	12	29	44		Te	est Not Requ	uired	•	0.014	0.043	5	18
12/31/2011	469	785	6	9	20		Те	est Not Requ	uired		0.008	0.047	14	27
01/31/2012	267	371	5	7	13		Те	est Not Requ	uired		0.008	0.05	23	430
02/29/2012	111	202	2	4	7		Te	est Not Requ	uired		0.011	0.047	4	63
03/31/2012	80	132	2	2	7		Te	est Not Requ	uired		0.008	0.043	3	58
04/30/2012		Te	est Not Requ	uired		200	402	4	6	11	0.012	0.047	1	4
05/31/2012		Τe	est Not Requ	uired		142	168	3	3	11	0.015	0.047	8	48
06/30/2012		Τe	est Not Requ	uired		113	351	2	7	10	0.013	0.047	8	21
Existing Permit Limit	2102	3153	30	45	Report	1051	1051	15	15	Report	0.046	0.08	200	400
Minimum	80	132	2	2	7	0	0	0	0	0	0.008	0.04	1	4
Maximum	776	1857	12	29	44	243	402	4	7	18	0.028	0.077	41	430
Average	396	772	6	12	21	110	226	2	4	9	0.017	0.053	8.2	95.68
Standard Deviation	227	592	3	8	12	66	110	1	2	4	0.006	0.009	9.574	121.574
Number of Measurements	10	10	10	10	10	15	15	15	15	15	25	25	25	25
Number of Exceedences	0	0	0	0	N/A	0	0	0	0	N/A	0	0	0	1

Note: NR = Test Not Required

Monitoring		Total Copp	er	Flo	ow	Ammonia N	litrogen (Octobe	er 1-May 31)	Ammonia Nitrogen (June 1-September 30)					
Monitoring Period End Date	Average	Average	Maximum	12 Month	Maximum	Average	Average	Maximum	Average	Average	Average	Average	Maximum	
Feriou Ellu Dale	Monthly	Monthly	Daily	Average	Daily	Monthly	Monthly	Daily	Monthly	Weekly	Monthly	Weekly	Daily	
	lb/day	mg/L	mg/L	MO	GD	lb/day mg/L mg/L			lb/day	lb/day	mg/L	mg/L	mg/L	
06/30/2010	0.3	0.005	0.005	7.7	6.576	Т	est Not Require	d	88	122	1.7	2	3	
07/31/2010	0.3	0.006	0.006	7.6	7.518	Т	est Not Require	ed	45	90	0.9	2	3	
08/31/2010	0.27	0.0058	0.007	7.6	6.968	Т	est Not Require	ed	19	22	0.4	0.4	0.8	
09/30/2010	0.17	0.004	0.004	7.6	6.748	Т	est Not Require	ed	63	66	1	1	1	
10/31/2010	0.3	0.006	0.006	7.6	6.867	119	2	3		Τe	est Not Requ	uired		
11/30/2010	0.54	0.0102	0.012	7.6	6.874	109	2	3.7		Τe	est Not Requ	uired		
12/31/2010	0.62	0.012	0.012	7.4	6.896	109	2	2		Τe	est Not Requ	uired		
01/31/2011	0.4	0.008	0.008	7.4	6.918	53	1	1		Te	est Not Requ	uired		
02/28/2011	0.6	0.012	0.014	7.3	13.44	177	3	5		Τe	est Not Requ	uired		
03/31/2011	0.3	0.004	0.004	7	10.686	0	0	0		Te	est Not Requ	uired		
04/30/2011	0.3	0.005	0.005	6.6	9.858	413	6.7	8.8		Те	est Not Requ	uired		
05/31/2011	0.3	0.006	0.008	6.6	7.697	229	4	7	Test Not Required					
06/30/2011	0.4	0.007	0.007	6.6	6.844	Т	est Not Require	ed	34	42	0.7	1	1	
07/31/2011	0.2	0.0045	0.0045	6.6	7.797	Т	est Not Require	ed	28	56	0.6	1	1.9	
08/31/2011	0.51	0.009	0.011	6.5	7.76	Т	est Not Require	ed	41	57	0.8	1	1.7	
09/30/2011	0.3	0.0068	0.0068	6.6	12.914	Т	est Not Require	ed	42	50	0.8	1	1.8	
10/31/2011	0.3	0.006	0.006	6.8	12.23	51	0.9	0.9		Te	est Not Requ	uired	•	
11/30/2011	0.65	0.009	0.012	7	11.413	283	4.3	6.6		Te	est Not Requ	uired		
12/31/2011	0.8	0.009	0.009	7.2	13.69	91	1.1	1.1		Te	est Not Requ	uired		
01/31/2012	0.4	0.007	0.007	7.2	8.108	63	1.1	1.1		Te	est Not Requ	uired		
02/29/2012	0.5	0.01	0.012	7.1	7.041	50	1	1.4		Τe	est Not Requ	uired		
03/31/2012	0.5	0.01	0.012	6.9	7.101	48	0.9	1.2	Test Not Required					
04/30/2012	0.4	0.009	0.009	6.8	7.841	29	0.6	1.2	Test Not Required					
05/31/2012	0.34	0.0063	0.0063	6.8	8.546	71	1	5		Τe	est Not Requ	uired		
06/30/2012	0.34	0.007	0.007	6.7	6.714	Т	est Not Require	ed	30	41	0.6	1	1.1	
Existing Permit Limit	1.1	0.016	0.022	8.4	Report	Report	Report	Report	Report	Report	1	1	2	
Minimum	0.17	0.004	0.004	6.5	6.576	0	0	0	19	22	0.4	0.4	0.8	
Maximum	0.8	0.012	0.014	7.7	13.69	413	6.7	8.8	88	122	1.7	2	3	
Average	0.402	0.007	0.008	7.072	8.602	118	2	3	45	63	1	1	2	
Standard Deviation	0.153	0.002	0.003	0.405	2.348	108	2	3	22	31	0	1	1	
Number of Measurements	25	25	25	25	25	16	16	16	8	8	8	8	8	
Number of Exceedences	0	0	0	0	N/A	N/A	N/A	N/A	N/A	N/A	1	2	2	

Note: NR = Test N

Taunt WEVER 2013 Peissuance Table 1. DMR Data

Manifanina	Total	Kjeldahl N	itrogen		Total Nitra	te		Total Nitri	te	Disolved Oxygen	р	Н	Settleat	ole Solids
Monitoring Period End Date	Average	Average	Maximum	Average	Average	Maximum	Average	Average	Maximum	Minimum	Daily	Daily	Average	Maximum
renou Enu Date	Monthly	Monthly	Daily	Monthly	Monthly	Daily	Monthly	Monthly	Daily	Minimum	Minimum	Maximum	Weekly	Daily
	lb/day	mg/L	mg/L	lb/day	mg/L	mg/L	lb/day	mg/L	mg/L	mg/L	S	U	m	g/L
06/30/2010	152	2.8	2.8	218	4	4	0	0	0	7.61	6.8	7.5	0.6	4
07/31/2010	103	2.1	2.1	190.9	3.9	3.9	0	0	0	7.63	6.9	7.4	0	0
08/31/2010	58	1.3	1.3	228	5.1	5.1	0.9	0.02	0.02	7.52	7	7.4	0	0
09/30/2010	101	2.1	3.1	281	5.8	6.7	36	0.7	0.8	7.43	6.7	7.3	0	0
10/31/2010	131	2.6	2.6	383	7.6	7.6	21	0.4	0.4	7.87	6.7	7.3	0	0
11/30/2010	257	5.5	5.5	252	5.4	5.4	369	7.9	7.9	NR	6.4	7	0	0
12/31/2010	139	2.7	2.7	515	10	10	21	0.41	0.41	NR	6.5	7	0	0
01/31/2011	144	2.7	2.7	336	6.3	6.3	0	0	0	NR	6.5	7	0	1
02/28/2011	146	2.8	2.8	506	9.7	9.7	0	0	0	NR	6.6	7.7	0	0
03/31/2011	834	11	11	137	1.8	1.8	55	0.72	0.72	NR	6.7	7.3	0	0
04/30/2011	311	5.4	5.4	150	2.6	2.6	47	0.8	0.8	8.52	6.8	7.4	0.3	2
05/31/2011	405	6.9	6.9	106	1.8	1.8	23	0.4	0.4	8.16	6.8	7.3	0	0
06/30/2011	149	2.8	2.8	512	9.6	9.6	0	0	0	7.29	6.9	7.4	0	0
07/31/2011	80	1.5	1.5	310	5.8	5.8	0	0	0	7.2	7.1	7.4	0	0
08/31/2011	49	1.2	1.2	408	9.9	9.9	0	0	0	6.57	6.91	7.43	0	0
09/30/2011	72	1.6	1.6	435	9.7	9.7	0	0	0	7.99	6.98	7.33	0	0
10/31/2011	96	1.7	1.7	441	7.8	7.8	0	0	0	8.16	6.56	7.24	0	0
11/30/2011	127	1.5	1.5	931	11	11	0	0	0	NR	6.6	7.3	0	0
12/31/2011	208	2.5	2.5	631	7.6	7.6	14	0.17	0.17	NR	6.5	7	0	0
01/31/2012	159	2.8	2.8	501	8.8	8.8	21	0.37	0.37	NR	6.5	7	0	0
02/29/2012	124	2.3	2.3	593	11	11	0	0	0	NR	6.5	7	0	0
03/31/2012	102	2	2	559	11	11	0	0	0	NR	6.5	6.9	0	0
04/30/2012	101	2.2	2.2	642	14	14	0	0	0	9.21	6.53	7.26	0	0
05/31/2012	141	2.6	2.6	544	10	10	0	0	0	8.34	6.7	7.3	1.3	6.5
06/30/2012	113	2.5	2.9	503	11	13	0	0	0	7.29	6.74	7.26	1.4	6
Existing Permit Limit	Report	Report	Report	Report	Report	Report	Report	Report	Report	Not less than 6 mg/L	6.5	8.3	Report	Report
Minimum	49	1.2	1.2	106	1.8	1.8	0	0	0	6.57	6.4	6.9	0	0
Maximum	834	11	11	931	14	14	369	7.9	7.9	9.21	7.1	7.7	1.4	6.5
Average	172.08	3.004	3.06	412.516	7.648	7.764	24.316	0.476	0.48	7.786	6.697	7.257	0.144	0.78
Standard Deviation	158.979	2.145	2.134	194.412	3.269	3.36	73.586	1.569	1.569	0.642	0.192	0.197	0.386	1.871
Number of Measurements	25	25	25	25	25	25	25	25	25	15	25	25	25	25
Number of Exceedences	N/A	N/A	N/A	N/A	N/A	N/A	N/A	N/A	N/A	0	1	0	N/A	N/A

Note: NR = Test N

		TSS (A	pril 1 - Octo	ober 31)			TSS (Nov		Ceriodaphnia Dubia			
Monitoring Period End Date	Average Monthly	Maximum Daily	Average Monthly	Average Weekly	Maximum Daily	Average Monthly	Maximum Daily	Average Monthly	Average Weekly	Maximum Daily	Acute	Chronic
	lb/day	lb/day	mg/L	mg/L	mg/L	lb/day	lb/day	mg/L	mg/L	mg/L	9	6
06/30/2010	375	676	7	13	21		Tes	t Not Requi	ired	•	NR	NR
07/31/2010	245	546	5	11	11		Tes	st Not Requi	ired		NR	NR
08/31/2010	163	191	3	4	5		Tes	st Not Requi	ired		100	100
09/30/2010	152	257	3	5	5		Tes	st Not Requi	ired		NR	NR
10/31/2010	207	239	4	5	6		Tes	st Not Requi	ired		NR	NR
11/30/2010			st Not Requi			417	538	8	10	14	100	100
12/31/2010		Tes	st Not Requi	ired		628	701	12	12	18	NR	NR
01/31/2011		Tes	st Not Requi	ired		620	1435	11	25	30	NR	NR
02/28/2011		Tes	st Not Requi	ired		540	511	8	9	16	100	100
03/31/2011			st Not Requi	ired		418	1090	6	13	10	NR	NR
04/30/2011	871	1570	14	23	28		Tes	st Not Requi	ired		NR	NR
05/31/2011	684	1048	12	18	33			st Not Requi			100	100
06/30/2011	448	551	9	10	17			st Not Requi			NR	NR
07/31/2011	212	649	5	13	10		Tes	st Not Requi	ired		NR	NR
08/31/2011	225	334	5	6	10		Tes	st Not Requi	ired		100	100
09/30/2011	216	316	4	5	6		Tes	st Not Requi	ired		NR	NR
10/31/2011	268	268	4	4	7		Tes	st Not Requi	ired		NR	NR
11/30/2011		Tes	st Not Requi	ired		661	994	10	15	21	100	100
12/31/2011		Tes	st Not Requi	ired		477	731	7	9	10	NR	NR
01/31/2012		Tes	st Not Requi	ired		341	545	6	10	13	NR	NR
02/29/2012		Tes	st Not Requi	ired		292	368	6	7	9	100	100
03/31/2012			st Not Requi	ired		224	354	4	6	8	NR	NR
04/30/2012	533	1069	11	18	23		Tes	st Not Requi	ired		NR	NR
05/31/2012	652	913	12	18	40		Tes	st Not Requi	ired		100	100
06/30/2012	748	1497	16	31	58		Tes	st Not Requi	ired		NR	NR
Existing Permit Limit	1401	1401	20	20	Report	2102	3153	30	45	Report	>100	>24
Minimum	152	191	3	4	5	224	354	4	6	8	100	100
Maximum	871	1570	16	31	58	661	1435	12	25	30	100	100
Average	400	675	8	12	19	462	727	8	12	15	100	100
Standard Deviation	240	453	4	8	15	150	348	3	5	7	0	0
Number of Measurements	15	15	15	15	15	10	10	10	10	10	8	8
Number of Exceedences	0	2	0	2	N/A	0	0	0	0	N/A	0	0

Note: NR = Test N

	Effluent Analytical Data (ug/l total recoverable metal)					Receiving Water Analytical Data (ug/l total recoverable)						
	Hardness	AI	Cd	Ni	Pb'	Zn	Hardness	AI	Cd	Ni	Pb	Zn
February-08	72	ND-20	ND-0.5	ND-3	ND-0.5		34	110	ND-0.5	ND-2	1	
May-08		28	ND-0.5	3	ND-0.5	40	34	110	ND-0.5	ND-2	1.5	24
August-08	100	70	ND-0.5	3	1	40	59	60	ND-0.5	ND-2	1	12
November-08	67	30	ND-0.5	2	0.5	35	33	ND-20	ND-0.5	ND-2	2	20
February-09	67	40	ND-0.5	3	1	50	34	140	ND-0.5	ND-2	2*	24*
May-09	87	30	ND-0.5	3	ND-0.5	27	31	180	ND-0.5	ND-2	1	14
August-09	87	ND-20	ND-0.5	3	ND-0.5	22	41	100	ND-0.5	ND-2	1.4	18
November-09	65	30	ND-0.5	4	0.6	14	35	140	ND-0.5	ND-2	1	11
February-10	61	ND-20	ND-0.5	4	0.6	28	33	ND-20	ND-0.5	ND-2	0.9	21
May-10	110	28	ND-0.5	3	0.9	58	27	170	ND-0.5	ND-2	2	21
August-10	160	ND-20	ND-0.5	3	ND-0.5	28	46	130	ND-0.5	ND-2	2	7
November-10		45	ND-0.5	3	0.5	25	39	200	3	24	2	13
February-11	66	29	ND-0.5	3	ND-0.5	27	37	130	0.6	ND-2	1	15
May-11	93	38	ND-0.5	3	0.6	9	36	160	ND-0.5	ND-2	1	6
August-11	96	27	ND-0.5	3	ND-0.5	20	39	130	ND-0.5	ND-2	2	14
Median	87	30	ND	3.0	ND	28	35	130	ND	24.0	1.2	14.0
95th percentile		53	ND	3.9	1.0	61						
99th percentile		67	ND	4.3	1.3	85						
Marine water												
Chronic Criterion		NA	8.80	8	8.1	81	10					
Acute Criterion		NA	40.00	74	210	90						

Taunton WWTP NPDES Permit No. MA 0100897

Table 11 Metals Effluent Data and Criteria Calculations

1 95th and 99th percentile calculated using adjustment for non-detects as set forth in Technical Support Document for Water Quality Based Toxics Control (1991)

S. Exh. 32

Fact Sheet Attachment A NPDES No. MA0100897

To estimate the TN load to the Taunton River Estuary, the USGS LOADEST computer modeling program was used. This program develops a number of regression equations correlating constituent concentration and streamflow based on an input calibration file listing corresponding data points of these two variables. For each regression equation, three different models are used to estimate the average summer load based on the summer flow record. The first, Adjusted Maximum Likelihood Estimation (AMLE), and the second, Maximum Likelihood Estimation (MLE) are applicable when the calibration model errors, or "residuals," are normally distributed. Normality is determined by the Turnbull-Weiss test. These two estimations will be the same unless there are any censored data points, in which case the AMLE estimate is more accurate. The third model, Least Absolute Deviation (LAD), is used for non-normally distributed data.

The average summer TN load to the Taunton River at Weir Village, as well as to the four tributaries downstream from this point, were modeled by LOADEST using nitrogen concentration data from the Mount Hope Bay Monitoring Program and 2004 and 2005 daily streamflow data either measured by USGS gages, or adjusted proportionally based on drainage area. For days on which more than one concentration was measured, the average concentration was used in the LOADEST calibration file. Days on which the streamflow was 0 cfs were excluded from the dataset.

For all load estimations the best regression equation was automatically selected by the program based on the Akaike Information Criteria (AIC) value. In calculating the summer loads, the regression equation was selected based on the full year of monitoring data (i.e., the equation used to calculate the summer 2004 loads was selected based on a calibration dataset of the entire year 2004 monitoring data).

As described earlier, LOADEST gives load estimations based on three different models. If the calibration residuals were distributed normally, the Maximum Likelihood Estimation (MLE) was chosen. Otherwise, the Least Absolute Deviation (LAD) estimation was chosen. The calibration residuals were considered normal if the p-value of the Turnbull Weiss test was greater than 0.05.

Taunton River at Weir Village			
Year	Load Est. (lb/d)		
2004	2659		
2005	2289		

Three Mile River			
Year	Load Est. (lb/d)		
2004	547		
2005	403		

Segreganset River				
Year	Load Est. (lb/d)			
2004	35			
2005	34			

Assonet River				
Year	Load Est. (lb/d)			
2004	49			
2005	51			

Quequechan River			
Year	Load Est. (lb/d)		
2004	85		
2005	112		

Sum of Loads (lb/d)				
2004	3375			
2005	2889			

Fact Sheet Attachment B NPDES No. MA0100897

Nitrogen Attenuation

As a result of chemical and biological processes, not all of the nitrogen discharged from each point source reaches the estuary. To determine the delivered nitrogen load, attenuation from each point source was calculated. The governing equation is:

 $L_f = L_i * e^{-kt}$; where

 L_f = the delivered load; L_i = discharged load; k = attenuation coefficient; and t = travel time in days.

Attenuation calculations have been estimated in a number of studies for smaller order streams but generally do not reflect the effluent-dominated stream conditions encountered downstream of the Brockton AWRF (DF (dilution factor) = 1.02) and, to a lesser extent, the Bridgewater (DF 2.2), Mansfield (DF 2.2) and Middleboro (DF 1.9) WWTPs. For example, attenuation coefficients for small streams are given by the NE SPARROW models. Moore et al., *Estimation of Total Nitrogen and Phosphorus in New England Streams Using Statistically Referenced Regression Models*, USGS SIR-2004-5012. The NE SPARROW model indicates that no attenuation would be expected in the Taunton River mainstem, but that the tributaries (with flows \leq 100cfs) are given an attenuation coefficient of 0.77 day⁻¹.

For the Brockton AWRF, attenuation calculations based on regional regression equations were determined to be insufficient. Using the above analysis with SPARROW regression coefficients, the calculated attenuation of the Brockton AWRF discharge under summer flow conditions is predicted to be approximately 30%. EPA determined that this figure was unreliable for the following reasons:

(1) Use of a 30% attenuation factor for Brockton's load to allocate the total loads at Weir Village from the LOADEST analysis resulted in an implausibly large nonpoint source load per square mile compared to the other tributaries. This would indicate that the point source component of the load is being understated; the likeliest explanation for that is that attenuation of Brockton's load is overstated.¹

¹ To explain further, monitoring of the Taunton River at Weir Village indicates an average summer load for 2004-05 of 2,474 lbs/day. If the Brockton discharge of 1,303 lbs/day is assumed to be reduced by 30% through attenuation, then 912 lbs/day of the load at Weir Village is due to Brockton. Other WWTPs contribute 330 lbs/day, leaving 1,232 lbs/day attributable to nonpoint sources. Given the drainage area above Weir Village of 358 square miles, this gives an estimated summer nonpoint source loading of 3.4 lbs/day/sq.mi. This is significantly greater than the areal nonpoint source loading found at any other monitoring site in the Mount Hope Bay Monitoring Program, including the Quequechan River (which drains the City of Fall River) as well as the Ten Mile, Assonet and Segreganset Rivers.

Fact Sheet Attachment B NPDES No. MA0100897

(2) Nitrogen data collected by CDM for the Brockton AWRF receiving water study, although not collected for the purposes of attenuation calculations, do not appear to be consistent with significant in-stream attenuation.²

(3) The extremely effluent-dominated conditions downstream of the Brockton AWRF discharge are likely outside of the range of conditions used in developing the SPARROW regional regression equations.^{3,4}

Because of the large impact of Brockton's discharge on the loading analysis, EPA determined that an improved attenuation estimate was necessary for this analysis, and therefore conducted a monitoring study including sampling and streamflow measurements in the summer of 2012, in order to determine an attenuation rate for Brockton's discharge.

The Matfield River Monitoring Study utilized a Lagrangian sampling program modelled on USGS, *Lagrangian Sampling of Wastewater Treatment Plant Effluent in Boulder Creek, Colorado, and Fourmile Creek, Iowa*, Open File Report 2011-1054 (2011), based on following the same "packet" of water downstream from the AWRF and sampling downstream based on calculated time of travel from the AWRF. Samples were taken at one upstream and four downstream locations on the Salisbury Plain and Matfield Rivers, as well as the two major tributaries (Beaver Brook and Meadow Brook) and the AWRF discharge, and streamflow was measured at three downstream locations. Sampling locations are shown on Figure B-1.

The furthest downstream station (MATF08) was located at the former USGS streamgage site on the Matfield River at Elmwood (USGS 01106500). Time of travel to this site was based on 15-minute streamflow data provided by USGS for summer months prior to discontinuance of data collection at the streamgage in October 2009. These show a clear pattern of influence from the Brocton AWRF's diurnal discharge variation. Figure B-2 shows two 24-hour streamflow records from September 2009 at relatively low (chart A)

² For example, total nitrogen concentrations at the site of the discontinued USGS gage on the Matfield (CDM's station BR1-08) were within 5% of the concentrations found over 4 miles upstream on the Salisbury Plain River (CDM Station BR1-03), indicating on a qualitative level that little attuenuation is occurring once the additional dilution resulting from the confluence of Beaver Brook, Meadow Brook and other minor tributaries and baseflow is accounted for.

³ Furthermore, the SPARROW regression equations themselves indicate that more wastewater load is passing thought the system than would be indicated by the discharge loads and attenuation coefficient. For the predictor variable 'municipal wastewater facilities' the regression coefficient is 1.11, so that the regression model predicts 11% more in-stream load from WWTPs than is actually discharged. That is, direct application of the SPARROW model would require that Brockton's load be inflated by 11% before applying the attenuation factor in order to calculate Brockton's contribution to the delivered flow.

⁴ Available literature also indicates the potential for significant reduction in attenuation rates under high nitrogen concentrations. See Alexander et al, Dynamic modeling of nitrogen losses in river networks unravels the coupled effects of hydrological and biogeochemical processes, *Biogeochemistry* 93:91–116 (2009).

Fact Sheet Attachment B NPDES No. MA0100897

and moderate (chart B) flows. These show a distinct diurnal flow pattern, consistent with wastewater discharges, and a delayed and more spread out pattern under lower flow conditions, consistent with lower stream velocities under those conditions. The time of travel for individual days was determined by comparison of the daily streamflow pattern with the Brocton AWRF discharge data from the facility's SCADA system (measurements approximately every 3 minutes; an example is shown at Figure B-3). Time of travel to the intermediate sites was assumed to be proportional to time of travel to MATF08, based on the distance in river miles to each site.

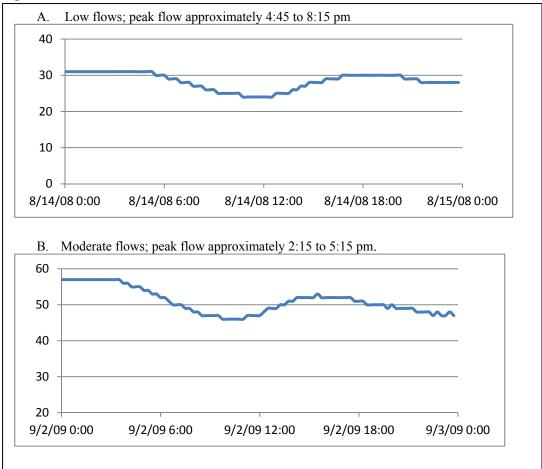
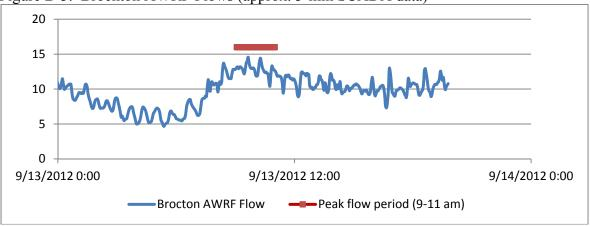


Figure B-2. USGS 01106500, Matfield River at Elmwood, 15-minute flow data

As can be seen from the Brockton AWRF SCADA data, there is considerable short term variability in the AWRF discharge rate. As explained by the facility, this is due to the interaction of the various pump operations related to facility discharge and is inherent in the operation of the facility. While this variability will tend to dissipate as the plume moves downstream (see smoother pattern in 15-min data from the USGS gage downstream), there is potential for initial load calculations, and thus the attenuation factor, to vary on the order of 5-8% in the short term (on the order of 3 minutes). A time of travel analysis is not expected to be sufficiently precise to capture the exact packet of

Fact Sheet Attachment B NPDES No. MA0100897

discharge within the sub-3 minute variability of the discharge. Therefore the analysis focused of following the peak period of Brockton's flows, approximately 9 to 11 a.m. While this provides a lower level of precision than would be ideal, it is sufficient that attenuation on the order of 30% (as predicted using regional regression models) would be apparent.





Monitoring data from sampling stations on the Salisbury Plain and Matfield River are shown in Table B-1. On two of the sampling dates, instream total nitrogen concentrations increase slightly as sampling moves downstream, inconsistent with significant attenuation of nitrogen under those flow conditions (these are the two lowest flow dates). These increases could indicate instream release of nitrogen under low flow conditions. In contrast, in the August sampling a significant reduction in total nitrogen concentration occurred between sites 5 and 8. In general, the reach between sites 5 and 8 saw the most variability, with both load increases and one day of significant load decrease recorded between the two sites. This is likely due to the extensive wetland system the river passes through between these two stations, which appear to provide potential for sizeable release as well as uptake of nitrogen discharges. EPA notes that results showing widely variation attenuation rates under different stream conditions are consistent with the available literature (see, e.g. Smith et al., Nitrogen attenuation in the Connecticut River, northeastern USA; a comparison of mass balance and N2 production modeling approaches, *Biogeochemistry* 87, 311-323 (2008) (differing attenuation in April (zero in both reaches) from August (zero in southern reach, 18% in northern reach)); Vanderburg et al., Field Evaluation of Mixing Length and Attenuation of Nutrients and Fecal Coliform in a Wastewater Effluent Plume, Environmental Monitoring and Assessment (2005) 107: 45–57 (2005) ("Nitrate attenuation is markedly different between the two sampling events.").

Table D 1

Fact Sheet Attachment B NPDES No. MA0100897

Table B-1									
	Distance Downstream	6/18/2012		7/9/2012		8/13/2012		9/13/2012	
Station	from AWRF (ft)	Flow (cfs)	TN (mg/l)	Flow (cfs)	TN (mg/l)	Flow (cfs)	TN (mg/l)	Flow (cfs)	TN (mg/l)
SALP01	-200		1.67		2.13		1.67		1.53
AWRF	0	25.2	4.22	18.3	4.32	22.1	4.82	19.9	4.00
SALP03	6644	37.4	3.26	26.0	3.21	42.2	3.32	25.2	3.43
MATF05	17288	42.1	2.79	26.8	3.22	55.3	2.82	25.8	3.51
MATF08 ¹	28742	46.0	3.09	27.7	3.40	63.0	1.64	26.7	3.82

¹ Flow at MATF08 determined from USGS staff gage and most recent shifted rating curve for June, August and September sampling dates. Direct streamflow measurements on 7/9/12 and early morning on 9/13/12 used to confirm shifted rating curve, which is considered highly provisional by USGS since discontinuance of site as active USGS streamgage.

Load reduction percentages were calculated for each sampling station on the Salisbury Plain/Matfield Rivers for each monitoring data and are shown in Table B-2. In general load reductions are on the order of a few percent and, given the uncertainty in the analysis, are consistent with either zero attenuation or a low level of attenuation in the system on all sampling dates but August 13 (when significant attenuation is shown). These calculations indicate that, averaged over the summer, there is attenuation of nitrogen taking place downstream of the AWRF discharge. Average attenuation over the summer for the three reaches were combined to determine a cumulative attenuation percentage from the AWRF to Station MATF08 of 7%. This corresponds to an attenuation coefficient k of 0.28 day⁻¹.

An alternative approach to estimating attenuation from these data was also applied as a qualitative check on this analysis, using chloride concentrations to assess relative changes in TN concentrations using the approach of Vanderburg et al. (2005). This approach uses chloride concentration to determine dilution of the nitrogen discharge, then compares TN predicted based purely on dilution to the measured concentration to determine whether attenuation of nitrogen has occurred. Results using the approach are generally consistent with the above analysis, with no attenuation shown on sampling dates other than August $13.^{5}$

⁵ The chlorides analysis was not used to assess attenuation upstream of site 3 due to the nearly identical chloride concentration of the discharge and upstream flow, which prevents dilution analysis based on chloride concentration.

S. Exh. 32 Fact Sheet Attachment B NPDES No. MA0100897

Table B-2

	6/18/2012			7/9/2012			8/13/2012			9/13/2012		
	Flow (cfs)	TN (mg/l)	Load	Flow (cfs)	TN (mg/l)	Load	Flow (cfs)	TN (mg/l)	Load	Flow (cfs)	TN (mg/l)	Load
InputLoads												
Brockton AWRF	25.2	4.2	572	18.3	4.3	425	22.1	4.8	572	19.9	4.0	428
Upstream of SALP03 ¹	12.2	1.7	110	7.8	2.1	89	20.1	1.7	181	5.3	1.5	44
			682	3		514		8	753	3		472
DuputLoad		9	0	· · · · · · · · · · · · · · · · · · ·		2				· · · · · ·		
Total load at SALP03	37.4	3.26	656	26.0	3.21	450	42.2	3.32	754	25.2	3.43	465
Attenuation percent			47			127	11 Photo 10		0%			1%
¹ Flow upstream calculated from flow at SALP03 minus	Brockton AWR	F flow; concent	ration upstro	am from Salisbu	ıry Plain River	at SALPO1, r	epresenting 82	6 of watershed	at SALPO3.			
		0.140.10040			71010040			0.140.10040			0.140.10040	
	Else (-C.)	6/18/2012	1	Eleve (af 2)	7/9/2012	11		8/13/2012	1	-	9/13/2012	
	Flow (cfs)	TN (mg/l)	Load	Flow (cfs)	TN (mg/l)	Load	Flow (cfs)	TN (mg/l)	Load	Flow (cfs)	TN (mg/l)	Load
Input Loads							45.5					
Load at SALP03	37.4	3.3	656.1	26.0	3.2	449.6	42.2	3.3	754.1	25.2	3.4	465.1
Load added between SALP03 and MATF05	4.7	1.0	25	0.7	1.4	5	13.1	1.5	106	0.7	1.0	3
			681			455	2		860	0		468
DutputLoad			-									
	42.1	2.785	632	26.8	3.22	464	55.3	2.82	839	25.8	3.51	488
Total load at SALP05	-42.1	2.105		20.0	0.66							
Total load at SALP05 Attenuation percent ³ Flow input between SALP03 and SALP05 calculated fr betwee SALP03 and SALP05.			7%			-2%			27		f additional wat	- 4% ershed
Attenuation percent ² Flow input between SALP03 and SALP05 calculated fr			7%			-2%			27	presenting 91% of	f additional wat 9/13/2012	
Attenuation percent ² Flow input between SALP03 and SALP05 calculated fr		P05 minus flow	7%		input flow ba	-2%		ver Brook at E	27	presenting 91% of		ershed
Attenuation percent ³ Flow input between SALP03 and SALP05 calculated fr betwee SALP03 and SALP05.	rom flow at SAL	P05 minus flow 6/18/2012	7% at SALP03;	concentration of	input flow ba 7/9/2012	-2% sed on conc	entration of Bea	ver Brook at B 8/13/2012	2% 8EAB04, rep	presenting 31% of	9/13/2012	
Attenuation percent ³ Flow input between SALP03 and SALP05 calculated fr betwee SALP03 and SALP05. <i>Input Loads</i>	rom flow at SAL	P05 minus flow 6/18/2012	7% at SALP03;	concentration of	input flow ba 7/9/2012	-2% sed on conc	entration of Bea	ver Brook at B 8/13/2012	2% 8EAB04, rep	presenting 31% of	9/13/2012	ershed Loac
Attenuation percent ³ Flow input between SALP03 and SALP05 calculated fr betwee SALP03 and SALP05.	rom flow at SAL Flow (cfs) 42.1	P05 minus flow 6/18/2012 TN (mg/l)	7% at SALP03; Load	concentration of Flow (cfs)	input flow ba 7/9/2012 TN (mg/l)	-2% sed on conc Load	entration of Bes Flow (cfs)	wer Brook at B 8/13/2012 TN (mg/l)	2% SEAB04, rep Load	oresenting 31% of Flow (cfs)	9/13/2012 TN (mg/l)	ershed Loac
Attenuation percent ³ Flow input between SALP03 and SALP05 calculated fr betwee SALP03 and SALP05. <i>Input Loads</i> Load at SALP03	rom flow at SAL Flow (cfs) 42.1	P05 minus flow 6/18/2012 TN (mg/l) 2.8	7% at SALP03; Load 632.0	concentration of Flow (cfs) 26.8	7/9/2012 TN (mg/l) 3.2	-2% sed on conc Load 464.0	entration of Bes Flow (cfs) 55.3	ver Brook at B 8/13/2012 TN (mg/l) 2.8	2% EAB04, rep Load	Flow (cfs)	9/13/2012 TN (mg/l) 3.5	Load 488.4
Attenuation percent ³ Flow input between SALP03 and SALP05 calculated fr betwee SALP03 and SALP05. <i>Input Loads</i> Load at SALP03	rom flow at SAL Flow (cfs) 42.1	P05 minus flow 6/18/2012 TN (mg/l) 2.8	7% at SALP03; Load 632.0 34	concentration of Flow (cfs) 26.8	7/9/2012 TN (mg/l) 3.2	-2% sed on conc Load 464.0 9	entration of Bes Flow (cfs) 55.3	ver Brook at B 8/13/2012 TN (mg/l) 2.8	2% EAB04, rep Load 839.1 117	Flow (cfs)	9/13/2012 TN (mg/l) 3.5	Load 488.4
Attenuation percent ³ Flow input between SALP03 and SALP05 calculated fr betwee SALP03 and SALP05. <i>Input Loads</i> Load at SALP03 Load added between MATF05 and MATF08	rom flow at SAL Flow (cfs) 42.1	P05 minus flow 6/18/2012 TN (mg/l) 2.8	7% at SALP03; Load 632.0 34	concentration of Flow (cfs) 26.8	7/9/2012 TN (mg/l) 3.2	-2% sed on conc Load 464.0 9	entration of Bes Flow (cfs) 55.3	ver Brook at B 8/13/2012 TN (mg/l) 2.8	2% EAB04, rep Load 839.1 117	Flow (cfs)	9/13/2012 TN (mg/l) 3.5	Load 488.4 7 495
Attenuation percent ³ Flow input between SALPO3 and SALPO5 calculated fr betwee SALPO3 and SALPO5. <i>Input Loads</i> Load at SALPO3 Load added between MATFO5 and MATFO8 <i>Dutput Load</i>	rom flow at SAL Flow (cfs) 42.1 3.9	P05 minus flow 6/18/2012 TN (mg/l) 2.8 1.6	7% at SALP03; Load 632.0 34 666	Flow (cfs)	7/9/2012 TN (mg/l) 3.2 1.7	-2% sed on conc Load 464.0 9 473	Flow (cfs) 55.3 7.7	wer Brook at B 8/13/2012 TN (mg/l) 2.8 2.8 2.8	2% SEAB04, rep Load 839.1 117 956	Flow (cfs)	9/13/2012 TN (mg/l) 3.5 1.5	Load 488.4 7 495 549
Attenuation percent ³ Flow input between SALP03 and SALP05 calculated fr betwee SALP03 and SALP05. <i>Input Loads</i> Load at SALP03 Load added between MATF05 and MATF08 <i>Dutput Load</i> Total load at SALP08 ³	Flow (cfs) 42.1 3.9 46	P05 minus flow 6/18/2012 TN (mg/l) 2.8 1.6 3.085	7% at SALP03; Load 632.0 34 666 765 -15%	Flow (cfs) 26.8 1.0 27.7	7/9/2012 TN (mg/l) 3.2 1.7 3.40	-2% sed on conc Load 464.0 9 473 508 -7%	Flow (cfs) 55.3 7.7 63	ver Brook at E 8/13/2012 TN (mg/l) 2.8 2.8 1.64	2% BEAB04, rep Load 839.1 117 956 555 42%	Flow (cfs) 25.8 0.9 26.7	9/13/2012 TN (mg/l) 3.5 1.5 3.82	Load 488.4 7 495 549 -11%
Attenuation percent ³ Flow input between SALPO3 and SALPO5 calculated fr betwee SALPO3 and SALPO5. <i>Input Loads</i> Load at SALPO3 Load added between MATFO5 and MATFO8 <i>Dutput Load</i> Total load at SALPO8 ³ Attenuation percent	Flow (cfs) 42.1 3.9 46	P05 minus flow 6/18/2012 TN (mg/l) 2.8 1.6 3.085	7% at SALP03; Load 632.0 34 666 765 -15%	Flow (cfs) 26.8 1.0 27.7	7/9/2012 TN (mg/l) 3.2 1.7 3.40	-2% sed on conc Load 464.0 9 473 508 -7%	Flow (cfs) 55.3 7.7 63	ver Brook at E 8/13/2012 TN (mg/l) 2.8 2.8 1.64	2% BEAB04, rep Load 839.1 117 956 555 42%	Flow (cfs) 25.8 0.9 26.7	9/13/2012 TN (mg/l) 3.5 1.5 3.82	Load 488.4 7 495 549 -11%
Attenuation percent ³ Flow input between SALP03 and SALP05 calculated fr betwee SALP03 and SALP05. <i>Input Loads</i> Load at SALP03 Load added between MATF05 and MATF06 <i>Output Load</i> Total load at SALP08 ³ Attenuation percent ³ Flow input between SALP06 and SALP05 calculated fr	Flow (cfs) 42.1 3.9 46	P05 minus flow 6/18/2012 TN (mg/l) 2.8 1.6 3.085	7% at SALP03; Load 632.0 34 666 765 -15%	Flow (cfs) 26.8 1.0 27.7	7/9/2012 TN (mg/l) 3.2 1.7 3.40	-2% sed on conc Load 464.0 9 473 508 -7%	Flow (cfs) 55.3 7.7 63	ver Brook at E 8/13/2012 TN (mg/l) 2.8 2.8 1.64	2% BEAB04, rep Load 839.1 117 956 555 42%	Flow (cfs) 25.8 0.9 26.7	9/13/2012 TN (mg/l) 3.5 1.5 3.82	Load 488.4 7 495 549 -11%
Attenuation percent ³ Flow input between SALP03 and SALP05 calculated fr betwee SALP03 and SALP05. <i>Input Loads</i> Load at SALP03 Load at SALP03 <i>Cutput Load</i> Total load at SALP08 ³ Attenuation percent ³ Flow input between SALP08 and SALP05 calculated fr	Flow (ofs) Flow (ofs) 42.1 3.9 46 rom flow at SAL	P05 minus flow 6/18/2012 TN (mg/l) 2.8 1.6 3.085 P08 minus flow	7% at SALP03; Load 632.0 34 666 765 -15%	Flow (cfs) 26.8 1.0 27.7	7/9/2012 TN (mg/l) 3.2 1.7 3.40	-2% sed on conc Load 464.0 9 473 508 -7%	Flow (cfs) 55.3 7.7 63	ver Brook at E 8/13/2012 TN (mg/l) 2.8 2.8 1.64	2% BEAB04, rep Load 839.1 117 956 555 42%	Flow (cfs) 25.8 0.9 26.7	9/13/2012 TN (mg/l) 3.5 1.5 3.82	Load 488. 7 495 549 -112
Attenuation percent ³ Flow input between SALP03 and SALP05 calculated fr betwee SALP03 and SALP05. <i>Input Loads</i> Load at SALP03 Load at SALP03 <i>Cutput Load</i> Total load at SALP08 ³ Attenuation percent ³ Flow input between SALP08 and SALP05 calculated fr	Flow (ofs) 42.1 3.9 46 rom flow at SAL	P05 minus flow 6/18/2012 TN (mg/l) 2.8 1.6 3.085 P08 minus flow rage	7% at SALP03; Load 632.0 34 666 765 -15% at SALP05;	Flow (cfs) 26.8 1.0 27.7 concentration of	7/9/2012 TN (mg/l) 3.2 1.7 3.40	-2% cod on conc Load 464.0 9 473 508 -7% cod on conc	Flow (cfs) 55.3 7.7 63	ver Brook at E 8/13/2012 TN (mg/l) 2.8 2.8 1.64	2% BEAB04, rep Load 839.1 117 956 555 42%	Flow (cfs) 25.8 0.9 26.7	9/13/2012 TN (mg/l) 3.5 1.5 3.82	Load 488.4 7 495 549 -11%
Attenuation percent ³ Flow input between SALP03 and SALP05 calculated fr betwee SALP03 and SALP05. <i>Input Loads</i> Load at SALP03 Load at SALP03 <i>Cutput Load</i> Total load at SALP08 ³ Attenuation percent ³ Flow input between SALP08 and SALP05 calculated fr betwee SALP05 and SALP08	Flow (ofs) 42.1 3.9 46 rom flow at SAL Aver attenue	P05 minus flow 6/18/2012 TN (mg/l) 2.8 1.6 3.085 P08 minus flow rage ation in	7% at SALP03; Load 632.0 34 666 765 -15% at SALP05; Cum	Flow (cfs) 26.8 1.0 27.7 concentration of	7/9/2012 TN (mg/l) 3.2 1.7 3.40 input flow ba	-2% cod on conc Load 464.0 9 473 508 -7% cod on conc lative	Flow (cfs) 55.3 7.7 63 entration of Me	ver Brook at E 8/13/2012 TN (mg/l) 2.8 2.8 1.64	2% BEAB04, rep Load 839.1 117 956 555 42%	Flow (cfs) 25.8 0.9 26.7	9/13/2012 TN (mg/l) 3.5 1.5 3.82	Load 488.4 7 495 549 -11%
Attenuation percent ³ Flow input between SALP03 and SALP05 calculated fr betwee SALP03 and SALP05. <i>Input Loads</i> Load at SALP03 Load at SALP03 Load at SALP08 <i>Dutput Load</i> Total load at SALP08 ³ Attenuation percent ³ Flow input between SALP08 and SALP05 calculated fr betwee SALP05 and SALP08 Reach	Flow (ofs) Flow (ofs) 42.1 3.9 46 Flow st SAL Aver attenua rea	6/18/2012 TN (mg/l) 2.8 1.6 3.085 P08 minus flow rage ation in ach	7% at SALP03; Load 632.0 34 666 765 -15% at SALP05; Cum atter	Flow (cfs) 26.8 1.0 27.7 concentration of ulative nuation	7/9/2012 TN (mg/l) 3.2 1.7 3.40 input flow ba	-2% cod on conc Load 464.0 9 473 508 -7% cod on conc lative factor	Flow (cfs) 55.3 7.7 63	ver Brook at E 8/13/2012 TN (mg/l) 2.8 2.8 1.64	2% BEAB04, rep Load 839.1 117 956 555 42%	Flow (cfs) 25.8 0.9 26.7	9/13/2012 TN (mg/l) 3.5 1.5 3.82	Load 488.4 7 495 549 -11%
Attenuation percent ³ Flow input between SALP03 and SALP05 calculated fr betwee SALP03 and SALP05. <i>Input Loads</i> Load at SALP03 Load at SALP03 <i>Dutput Load</i> Total load at SALP08 ³ Attenuation percent ³ Flow input between SALP08 and SALP05 calculated fr betwee SALP05 and SALP08 Reach Upstream of SAPB03	Flow (cfs) Flow (cfs) 42.1 3.9 46 46 com flow at SAL Aver attenua rea 4	P05 minus flow 6/18/2012 TN (mg/l) 2.8 1.6 3.085 P08 minus flow rage ation in ach	7% at SALP03; Load 632.0 34 666 765 -15% at SALP05; Cum atter	concentration of Flow (cfs) 26.8 1.0 27.7 concentration of ulative nuation 4%	7/9/2012 TN (mg/l) 3.2 1.7 3.40 input flow ba Cumu delivery 96	-2% eed on conc Load 464.0 9 473 508 -7% sed on conc lative factor %	Flow (cfs) 55.3 7.7 63 entration of Me	ver Brook at E 8/13/2012 TN (mg/l) 2.8 2.8 1.64	2% BEAB04, rep Load 839.1 117 956 555 42%	Flow (cfs) 25.8 0.9 26.7	9/13/2012 TN (mg/l) 3.5 1.5 3.82	Load 488.4 7 495 549 -11%
Attenuation percent ³ Flow input between SALP03 and SALP05 calculated fr betwee SALP03 and SALP05. <i>Input Loads</i> Load at SALP03 Load at SALP03 <i>Dutput Load</i> Total load at SALP08 ³ Attenuation percent ³ Flow input between SALP08 and SALP05 calculated fr betwee SALP05 and SALP08 Reach	Flow (cfs) Flow (cfs) 42.1 3.9 46 46 com flow at SAL Aver attenua rea 4	P05 minus flow 6/18/2012 TN (mg/l) 2.8 1.6 3.085 P08 minus flow rage ation in ach %	7% at SALP03; Load 632.0 34 666 765 -15% at SALP05; Cum atter	Flow (cfs) 26.8 1.0 27.7 concentration of ulative nuation	7/9/2012 TN (mg/l) 3.2 1.7 3.40 input flow ba	-2% sed on conc Load 464.0 9 473 508 -7% sed on conc lative factor %	Flow (cfs) 55.3 7.7 63 entration of Me	ver Brook at E 8/13/2012 TN (mg/l) 2.8 2.8 1.64	2% BEAB04, rep Load 839.1 117 956 555 42%	Flow (cfs) 25.8 0.9 26.7	9/13/2012 TN (mg/l) 3.5 1.5 3.82	Load 488.4 7 495 549 -11%

Fact Sheet Attachment B NPDES No. MA0100897

The calculated value of k (0.28 day⁻¹) was used to determine the delivery factor for the Brockton AWRF and for the Bridgewater, Mansfield and Middleborough WWTPs that also discharge to effluent-dominated streams. For the small facilities discharging to tributaries the New England SPARROW attenuation coefficient was applied. Travel time from each point source to the Taunton River, was calculated using river distance and a calculated average summer velocity,⁶ Table B-3 shows the river distance, average velocity, travel time and percent load delivered for each facility.

Facility	River distance on tributary (ft)	Average velocity (fps)	Travel Time (days)	Percent of load delivered
Oak Point	9,613	0.67	0.17	88
MCI Bridgewater	7,665	0.67	0.13	90
Brockton	44,135	1.23	0.42	89
Bridgewater	13,015	1.04	0.14	96
Dighton-Rehoboth				
Schools	53,385	0.79	0.78	55
Mansfield	62,503	1.1	0.66	83
Middleboro	27,608	1.05	0.30	92
Wheaton College	81,449	1.1	0.86	52
East Bridgewater H.S.	22,976	0.99	0.27	81

Table B-3

EPA notes that the results of this field work confirm the complex nature of nitrogen cycling in the Salisbury Plain and Matfield River, and that continued work developing a water quality model of the Salisbury Plain and Matfield Rivers as contemplated by MassDEP and USGS would assist in informing this analysis and any future TMDL

$$V_p = 0.094 + 0.0143 \times (D'_a)^{0.919} \times (Q'_a)^{-0.469} \times S^{0.159} \times \frac{Q}{D_a}.$$

Where $Q'_a = Q/Qa$

Q = summer average flow Qa = annual average flow Da = Drainage area

$$D'_{a} = \frac{D_{a}^{125} \times \sqrt{g}}{Q_{a}}$$

The NHDPlus average annual velocities were calculated using the Jobson equation where Q=Qa. The Jobson equation can be used to derive a relationship between summer average and annual average velocity: $V_{summer} = 0.094 + (V_{annual} - 0.094) * (Q/Qa)^{0.531}$

This equation was used to calculate average summer flows for each reach in NHDPlus.

⁶ Annual average velocities by reach were obtained from the National Hydrography Dataset (NHDPlus), and were used to calculate the average summer velocity based on the following relationship from Jobson, H.E., 1996, *Prediction of traveltime and longitudinal dispersion in rivers and streams*: U.S. Geological Survey Water-Resources Investigations Report 96-4013 (equation 12).

Fact Sheet Attachment B NPDES No. MA0100897

analysis, particularly with respect to attenuation under differing loads as upgrades are implemented. However, at this time no modeling effort is ongoing, and the attenuation analysis performed by EPA is the best available information upon which to develop this permit limit. EPA also notes that the permit limit for the Taunton facility of 3.0 mg/l would remain the same under a wide range of assumptions regarding attenuation of the Brockton discharge. For example, the Fact Sheet notes that, using the 7% attenuation figure, if a uniform permit limit were applied to all facilities in the watershed it would have to be less than 3.5 mg/l. For comparison, if it were assumed that there is zero attenuation of Brockton's discharge, the resulting uniform permit limit would be only slightly higher (approximately 3.7). On the other hand, if the attenuation factor was doubled (approximately 21% attenuation), a permit limit between 3.1 and 3.2 mg/l would need to be applied. (Required permit limits are more stringent if greater attenuation is assumed. This is because the attenuation factor is used in calculating how much of the measured load is from nonpoint sources; a higher attenuation rate means more load is attributed to the (more difficult to control) nonpoint sources, so that greater reduction from point sources is needed to meet the same total load target). As discussed in the Fact Sheet, since the highest possible permit limit is less than 4, and the Taunton WWTP is the second largest discharge and is a direct discharger to the estuary, a permit limit of 3.0 mg/l would still be applied.

EPA REGION 1 NPDES PERMITTING APPROACH FOR PUBLICLY OWNED TREATMENT WORKS THAT INCLUDE MUNICIPAL SATELLITE SEWAGE COLLECTION SYSTEMS

This interpretative statement provides an explanation to the public of EPA Region 1's interpretation of the Clean Water Act ("CWA" or "Act") and implementing regulations, and advises the public of relevant policy considerations, regarding the applicability of the National Pollutant Discharge Elimination System ("NPDES") program to publicly owned treatment works ("POTWs") that are composed of municipal satellite sewage collection systems owned by one entity and treatment plants owned by another ("regionally integrated POTWs"). When issuing NPDES permits to these types of sanitary sewer systems, it is EPA Region 1's practice to directly regulate, as necessary, the owners/operators of the municipal satellite collection systems through a co-permitting structure. This interpretative statement is intended to explain, generally, the basis for this practice. In determining whether to include municipal satellite collection systems as co-permittees in any particular circumstances, Region 1's decision will be made by applying the law and regulations to the specific facts of the case before the Region.

EPA has set out a national policy goal for the nation's sanitary sewer systems to adhere to strict design and operational standards:

"Proper [operation and maintenance] of the nation's sewers is integral to ensuring that wastewater is collected, transported, and treated at POTWs; and to reducing the volume and frequency of ...[sanitary sewer overflow] discharges. Municipal owners and operators of sewer systems and wastewater treatment facilities need to manage their assets effectively and implement new controls, where necessary, as this infrastructure continues to age. Innovative responses from all levels of government and consumers are needed to close the gap."¹

Because ownership/operation of a regionally integrated POTW is sometimes divided among multiple parties, the owner/operator of the treatment plant many times lacks the means to implement comprehensive, system-wide operation and maintenance ("O & M") procedures. Failure to properly implement O & M measures in a POTW can cause, among other things, excessive extraneous flow (*i.e.*, inflow and infiltration) to enter, strain and occasionally overload treatment system capacity. This failure not only impedes EPA's national policy goal concerning preservation of the nation's wastewater infrastructure assets, but also frustrates achievement of the water quality- and technology-based requirements of CWA § 301 to the extent it results in sanitary sewer overflows and degraded treatment plant performance, with adverse impacts on human health and the environment.

In light of these policy objectives and legal requirements, it is Region 1's permitting practice to subject all portions of the POTW to NPDES requirements in order to ensure that the treatment system as a whole is properly operated and maintained and that human health and water quality impacts resulting from excessive extraneous flow are minimized. The approach of addressing

¹ See Report to Congress: Impacts and Control of CSOs and SSOs (EPA 833-R-04-001) (2004), at p. 10-2. See also "1989 National CSO Control Strategy," 54 Fed. Reg. 37371 (September 8, 1989).

O&M concerns in a regionally integrated treatment works by adding municipal satellite collection systems as co-permittees is consistent with the definition of "publicly owned treatment works," which by definition includes sewage collection systems. Under this approach, the POTW in its entirety will be subject to NPDES regulation as a point source discharger under the Act. Region 1's general practice will be to impose permitting requirements applicable to the POTW treatment plant along with a more limited set of conditions applicable to the connected municipal satellite collection systems.

The factual and legal basis for the Region's position is set forth in greater detail in Attachment A.

Attachment A

ANALYSIS SUPPORTING EPA REGION 1 NPDES PERMITTING APPROACH FOR PUBLICLY OWNED TREATMENT WORKS THAT INCLUDE MUNICIPAL SATELLITE SEWAGE COLLECTION SYSTEMS

Exhibit A	List of POTW permits that include municipal satellite collection systems as co-permittees
Exhibit B	Analysis of extraneous flow trends and SSO reporting for representative systems
Exhibit C	Form of Regional Administrator's waiver of permit application requirements for municipal satellite collection systems

Introduction

On May 28, 2010, the U.S. EPA Environmental Appeals Board ("Board") issued a decision remanding to the Region certain NPDES permit provisions that included and regulated satellite collection systems as co-permittees. *See In re Upper Blackstone Water Pollution Abatement District*, NPDES Appeal Nos. 08-11 to 08-18 & 09-06, 14 E.A.D. ___(*Order Denying Review in Part and Remanding in Part*, EAB, May 28, 2010).² While the Board "did not pass judgment" on the Region's position that its NPDES jurisdiction encompassed the entire POTW and not only the treatment plant, it held that "where the Region has abandoned its historical practice of limiting the permit only to the legal entity owning and operating the wastewater treatment plant, the Region had not sufficiently articulated in the record of this proceeding the statutory, regulatory, and factual bases for expanding the scope of NPDES authority beyond the treatment plant owner/operator to separately owned/operated collection systems that do not discharge directly to waters of the United States, but instead that discharge to the treatment plant." *Id., slip op.* at 2, 18. In the event the Region decided to include and regulate municipal satellite collection systems as co-permittees in a future permit, the Board posed several questions for the Region to address in the analysis supporting its decision:

(1) In the case of a regionally integrated POTW composed of municipal satellite collection systems owned by different entities and a treatment plant owned by another, is the scope of NPDES authority limited to owners/operators of the POTW treatment plant, or does the authority extend to owners/operators of the municipal satellite collection systems that convey wastewater to the POTW treatment plant?

(2) If the latter, how far up the collection system does NPDES jurisdiction reach, *i.e.*, where does the "collection system" end and the "user" begin?

² The decision is available on the Board's website via the following link: <u>http://yosemite.epa.gov/oa/EAB_Web_Docket.nsf/30b93f139d3788908525706c005185b4/34e841c87f346d9485257</u> <u>7360068976f!OpenDocument</u>.

(3) Do municipal satellite collection systems "discharge [] a pollutant" within the meaning of the statute and regulations?

(4) Are municipal satellite collection systems "indirect dischargers" and thus excluded from NPDES permitting requirements?

(5) Is the Region's rationale for regulating municipal satellite collection systems as copermittees consistent with the references to "municipality" in the regulatory definition of POTW, and the definition's statement that "[t]he term also means the municipality...which has jurisdiction over the Indirect Discharges to and the discharges from such a treatment works"?

(6) Is the Region's rationale consistent with the permit application and signatory requirements under NPDES regulations?

See Blackstone, slip op. at 18, 20, n. 17.

This regional interpretative statement is, in part, a response to the Board's decision. It details the legal and policy bases for regulating publicly owned treatment works ("POTWs") that include municipal satellite collection systems through a co-permittee structure. Region 1's analysis is divided into five sections. First, the Region provides context for the co-permitting approach by briefly describing the health and environmental impacts associated with poorly maintained sanitary sewer systems. Second, the Region outlines its evolving permitting practice regarding regionally integrated POTWs, particularly its attempts to ensure that such entity's municipal satellite collection systems are properly maintained and operated. Third, the Region explains the legal authority to include municipal satellite collection systems as co-permittees when permitting regionally integrated POTWs. In this section, the Region answers the questions posed by the Board in the order presented above. Fourth, the Region sets forth the basis for the specific conditions to which the municipal satellite collection systems will be subject as co-permittees. Finally, the Region discusses other considerations informing its decision to employ a co-permittee structure when permitting regionally integrated POTWs.

I. Background

A sanitary sewer system (SSS) is a wastewater collection system owned by a state or municipality that conveys domestic, industrial and commercial wastewater (and limited amounts of infiltrated groundwater and some storm water runoff) to a POTW.³ *See* 40 C.F.R. § 35.2005(b)(37) (defining "sanitary sewer"). The purpose of these systems is to transport wastewater uninterrupted from its source to a treatment facility. Developed areas that are served by sanitary sewers often also have a separate storm sewer system (*e.g.*, storm drains) that collects and conveys runoff, street wash waters and drainage and discharges them directly to a receiving

³ See generally Report to Congress: Impacts and Control of CSOs and SSOs (EPA 833-R-04-001) (2004), from which EPA Region 1 has drawn this background material.

water (*i.e.*, without treatment at a POTW). While sanitary sewers are not designed to collect large amounts of runoff from precipitation events or provide widespread drainage, they typically are built with some allowance for higher flows that occur during periods of high groundwater and storm events. They are thus able to handle minor and controllable amounts of extraneous flow (*i.e.*, inflow and infiltration, or I/I) that enter the system. Inflow generally refers to water other than wastewater—typically precipitation like rain or snowmelt—that enters a sewer system through a direct connection to the sewer. Infiltration generally refers to other water that enters a sewer system from the ground, for example through defects in the sewer.

Municipal sanitary sewer collection systems can consist of a widespread network of pipes and associated components (*e.g.*, pump stations). These systems provide wastewater collection service to the community in which they are located. In some situations, the municipality that owns the collector sewers may not provide treatment of wastewater, but only conveys its wastewater to a collection system that is owned and operated by a different municipal entity (such as a regional sewer district). This is known as a satellite community. A "satellite" community is a sewage collection system owner/operator that does not have ownership of the treatment facility and the wastewater outfall but rather the responsibility to collect and convey the community's wastewater to a POTW treatment plant for treatment. *See* 75 Fed. Reg. 30395, 30400 (June 1, 2010).

Municipal sanitary sewer collection systems play a critical role in protecting human health and the environment. Proper operation and maintenance of sanitary sewer collection systems is integral to ensuring that wastewater is collected, transported, and treated at POTW treatment plants. Through effective operation and maintenance, collection system operators can maintain the capacity of the collection system; reduce the occurrence of temporary problem situations such as blockages; protect the structural integrity and capacity of the system; anticipate potential problems and take preventive measures; and indirectly improve treatment plant performance by minimizing I/I-related hydraulic overloading.

Despite their critical role in the nation's infrastructure, many collection systems exhibit poor performance and are subjected to flows that exceed system capacity. Untreated or partially treated overflows from a sanitary sewer system are termed "sanitary sewer overflows" (SSOs). SSOs include releases from sanitary sewers that reach waters of the United States as well as those that back up into buildings and flow out of manholes into city streets.

There are many underlying reasons for the poor performance of collection systems. Much of the nation's sanitary sewer infrastructure is old, and aging infrastructure has deteriorated with time. Communities also sometimes fail to provide capacity to accommodate increased sewage delivery and treatment demand from increasing populations. Furthermore, institutional arrangements relating to the operation of sewers can pose barriers to coordinated action, because many municipal sanitary sewer collection systems are not entirely owned or operated by a single municipal entity.

The performance and efficiency of municipal sanitary sewer collection systems influence the performance of sewage treatment plants. When the structural integrity of a municipal sanitary sewer collection system deteriorates, large quantities of infiltration (including rainfall-induced

infiltration) and inflow can enter the collection system, causing it to overflow. These extraneous flows are among the most serious and widespread operational challenges confronting treatment works.⁴

Infiltration can be long-term seepage of water into a sewer system from the water table. In some systems, however, the flow characteristics of infiltration can resemble those of inflow, *i.e.*, there is a rapid increase in flow during and immediately after a rainfall event, due, for example, to rapidly rising groundwater. This phenomenon is sometimes referred to as rainfall-induced infiltration.

Sanitary sewer systems can also overflow during periods of normal dry weather flows. Many sewer system failures are attributable to natural aging processes or poor operation and maintenance. Examples include years of wear and tear on system equipment such as pumps, lift stations, check valves, and other moveable parts that can lead to mechanical or electrical failure; freeze/thaw cycles, groundwater flow, and subsurface seismic activity that can result in pipe movement, warping, brittleness, misalignment, and breakage; and deterioration of pipes and joints due to root intrusion or other blockages.

Inflow and infiltration impacts are often regional in nature. Satellite collection systems in the communities farthest from the POTW treatment plant can cause sanitary sewer overflows ("SSOs") in communities between them and the treatment plant by using up capacity in the interceptors. This can cause SSOs in the interceptors themselves or in the municipal sanitary sewers that lead to them. The implication of this is that corrective solutions often must also be regional in scope to be effective.

The health and environmental risks attributed to SSOs vary depending on a number of factors including location and season (potential for public exposure), frequency, volume, the amount and type of pollutants present in the discharge, and the uses, conditions, and characteristics of the receiving waters. The most immediate health risks associated with SSOs to waters and other areas with a potential for human contact are associated with exposure to bacteria, viruses, and other pathogens.

Human health impacts occur when people become ill due to contact with water or ingestion of water or shellfish that have been contaminated by SSO discharges. In addition, sanitary sewer systems can back up into buildings, including private residences. These discharges provide a direct pathway for human contact with untreated wastewater. Exposure to land-based SSOs typically occurs through the skin via direct contact. The resulting diseases are often similar to those associated with exposure through drinking water and swimming (*e.g.*, gastroenteritis), but may also include illness caused by inhaling microbial pathogens. In addition to pathogens, raw sewage may contain metals, synthetic chemicals, nutrients, pesticides, and oils, which also can be detrimental to the health of humans and wildlife.

⁴ In a 1989 Water Pollution Control Federation survey, 1,003 POTWs identified facility performance problems. Infiltration and inflow was the most frequently cited problem, with 85 percent of the facilities reporting I/I as a problem. I/I was cited as a major problem by 41 percent of the facilities (32 percent as a periodic problem).

II. Region 1 Past Practice of Permitting POTWs that Include Municipal Satellite Collection Systems

Region 1's practice in permitting regionally integrated POTWs has developed in tandem with its increasing focus on addressing I/I in sewer collection systems, in response to the concerns outlined above. Up to the early 1990s, POTW permits issued by Region 1 generally did not include specific requirements for collection systems. When I/I and the related issue of SSOs became a focus of concern both nationally and within the region in the mid-1990s, Region 1 began adding general requirements to POTW permits that required the permittees to "eliminate excessive infiltration and inflow" and provide an annual "summary report" of activities to reduce I/I. As the Region gathered more information and gained more experience in assessing these reports and activities, it began to include more detailed requirements and reporting provisions in these permits.

MassDEP also engaged in a parallel effort to address I/I, culminating in 2001 with the issuance of MassDEP Policy No. BRP01-1, "Interim Infiltration and Inflow Policy." Among other provisions, this policy established a set of standard NPDES permit conditions for POTWs that included development of an I/I control plan (including funding sources, identification and prioritization of problem areas, and public education programs) and detailed annual reporting requirements (including mapping, reporting of expenditures and I/I flow calculations). Since September 2001, these requirements have been the basis for the standard operation and maintenance conditions related to I/I.

Regional treatment plants presented special issues as I/I requirements became more specific, as it is generally the member communities, rather than the regional sewer district, that own the collection systems that are the primary source of I/I. Before the focus on I/I, POTW permits did not contain specific requirements related to the collection system component of POTWs. Therefore, when issuing NPDES permits to authorize discharges from regionally integrated treatment POTWs, Region 1 had generally only included the legal entity owning and/or operating the regionally centralized wastewater treatment plant as the permit issued only to the owner or operator of the treatment plant was sufficient to ensure that permit conditions could be fully implemented and that EPA had authority to enforce the permit requirements.

In implementing the I/I conditions, Region 1 initially sought to maintain the same structure, placing the responsibility on the regional sewer district to require I/I activities by the contributing systems and to collect the necessary information from those systems for submittal to EPA. MassDEP's 2001 Interim I/I Policy reflected this approach, containing a condition for regional systems:

((FOR REGIONAL FACILITIES ONLY)) The permittee shall require, through appropriate agreements, that all member communities develop and implement infiltration and inflow control plans sufficient to ensure that high flows do not cause or contribute to a violation of the permittee's effluent limitations, or cause overflows from the permittee's collection system. As existing NPDES permittees, the POTW treatment plants were an obvious locus of regulation. The Region assumed the plants would be in a position to leverage preexisting legal and/or contractual relationships with the satellite collection systems they serve to perform a coordinating function, and that utilizing this existing structure would be more efficient than establishing a new system of direct reporting to EPA by the collection system owners. The Region also believed that the owner/operator of the POTW treatment plant would have an incentive to reduce flow from contributing satellite systems because doing so would improve treatment plant performance and reduce operation costs. While relying on this cooperative approach, however, Region 1 also asserted that it had the authority to require that POTW collection systems be included as NPDES permittees and that it would do so if it proved necessary. Indeed, in 2001 Region 1 acceded to Massachusetts Water Resources Authority's ("MWRA") request to include as co-permittees the contributing systems to the MWRA Clinton wastewater treatment plant ("WWTP") based on evidence provided by MWRA that its relationship with those communities would not permit it to run an effective I/I reduction program for these collection systems. Region 1 also put municipal satellite collection systems on notice that they would be directly regulated through legally enforceable permit requirements if I/I reductions were not pursued or achieved.

In time, the Region realized that its failure to assert direct jurisdiction over municipal satellite dischargers was becoming untenable in the face of mounting evidence that cooperative (or in some cases non-existent) efforts on the part of the POTW treatment plant and associated satellites were failing to comprehensively address the problem of extraneous flow entering the POTW. The ability and/or willingness of regional sewer districts to attain meaningful I/I efforts in their member communities varied widely. The indirect structure of the requirements also tended to make it difficult for EPA to enforce the implementation of meaningful I/I reduction programs.

It became evident to Region 1 that a POTW's ability to comply with CWA requirements depended on successful operation and maintenance of not only the treatment plant but also the collection system. For example, the absence of effective I/I reduction and operation/maintenance programs was impeding the Region's ability to prevent or mitigate the human health and water quality impacts associated with SSOs. Additionally, these excess flows stressed POTW treatment plants from a hydraulic capacity and performance standpoint, adversely impacting effluent quality. *See Exhibit B* (Analysis of extraneous flow trends and SSO reporting for representative systems). Addressing these issues in regional systems was essential, as these include most of the largest systems in terms of flow, population served and area covered.

The Region's practice of imposing NPDES permit conditions on the municipal collection systems in addition to the treatment plant owner/operator represents a necessary and logical progression in its continuing effort to effectively address the serious problem of I/I in sewer collection systems.⁵ In light of its past permitting experience and the need to effectively address

⁵ Although the Region has in the past issued NPDES permits only to the legal entities owning and operating the wastewater treatment plant (*i.e.*, only a portion of the "treatment works"), the Region's reframing of permits to include municipal satellite collection systems does not represent a break or reversal from its historical legal position. Region 1 has never taken the legal position that the satellite collection systems are beyond the reach of the CWA and the NPDES permitting program. Rather, the Region as a matter of discretion had merely never determined it

the problem of extraneous flow on a system-wide basis, Region 1 decided that it was necessary to refashion permits issued to regionally integrated POTWs to include all owners/operators of the treatment works (*i.e.*, the regional centralized POTW treatment plant and the municipal satellite collection systems).⁶ Specifically, Region 1 determined that the satellite systems should be subject as co-permittees to a limited set of O&M-related conditions on permits issued for discharges from regionally integrated treatment works. These conditions pertain only to the portions of the POTW collection system that the satellites own. This ensures maintenance and pollution control programs are implemented with respect to all portions of the POTW. Accordingly, since 2005, Region 1 has generally included municipal satellite collection systems as co-permittees for limited purposes while it required the owner/operator of the treatment plant, as the primary permittee, to comply with the full array of NPDES requirements, including secondary treatment and water-quality based effluent limitations. The Region has identified 25 permits issued by the Region to POTWs in New Hampshire and Massachusetts that include municipal satellite collection systems as co-permittees. *See Exhibit A*. The 25 permits include a total of 55 satellite collection systems as co-permittees.

III. Legal Authority

The Region's prior and now superseded practice of limiting the permit only to the legal entity owning and/or operating the wastewater treatment plant had never been announced as a regional policy or interpretation. Similarly, the Region's practice of imposing NPDES permit conditions on the municipal collection systems in addition to the treatment plant owner/operator has also never been expressly announced as a uniform, region-wide policy or interpretation. Upon consideration of the Board's decision, described above, Region 1 has decided to supply a clearer, more detailed explanation regarding its use of a co-permittee structure when issuing NPDES permits to regionally integrated POTWs. In this section, the Region addresses the questions posed by the Board in the *Upper Blackstone* decision referenced above.

(1) In the case of a regionally integrated POTW composed of municipal satellite collection systems owned by different entities and a treatment plant owned by another, is the scope of

necessary to exercise its statutory authority to directly reach these facilities in order to carry out its NPDES permitting obligations under the Act.

Although the Region adopted a co-permittee structure to deal I/I problems in the municipal satellite collection systems, that decision does nothing to foreclose a permitting authority from opting for alternative permitting approaches that are consistent with applicable law. Each permitting authority has the discretion to determine which permitting approach best achieves the requirements of the Act based on the facts and circumstances before it. Upon determining that direct regulation of a satellite collection system via an NPDES permit is warranted, a permitting authority has the discretion to make the owner or operator of the collection system a co-permittee, or to cover it through an individual or general permit. Nothing in EPA regulations precludes the issuance of a separate permit to an entity that is part of the larger system being regulated. As in the pretreatment program, there are many ways to ensure that upstream collection systems are adequately contributing to the successful implementation of a POTW's permit requirements.

⁶ EPA has "considerable flexibility in framing the permit to achieve a desired reduction in pollutant discharges." *Natural Resources Defense Council, Inc. v. Costle*, 568 F.2d 1369, 1380 (D.C.Cir.1977). ("[T]his ambitious statute is not hospitable to the concept that the appropriate response to a difficult pollution problem is not to try at all.").

NPDES authority limited to owners/operators of the POTW treatment plant, or does the authority extend to owners/operators of the municipal satellite collection systems that convey wastewater to the POTW treatment plant?

The scope of NPDES authority extends beyond the owners/operators of the POTW treatment plant to include the owners/operators of the municipal satellite collection systems conveying wastewater to the treatment plant for the reasons discussed below.

The CWA prohibits the "discharge of any pollutant by any person" from any point source to waters of the United States, except, *inter alia,* in compliance with an NPDES permit issued by EPA or an authorized state pursuant to Section 402 of the CWA. CWA § 301, 402(a)(1); 40 C.F.R. § 122.1(b).

"Publicly owned treatment works" are facilities that, when they discharge, are subject to the NPDES program. Statutorily, POTWs as a class must meet performance-based effluent limitations based on available wastewater treatment technology. See CWA § 402(a)(1) ("[t]he Administrator may...issue a permit for the discharge of any pollutant....upon condition that such discharge will meet (A) all applicable requirements under [section 301]..."); § 301(b)(1)(B) ("In order to carry out the objective of this chapter there shall be achieved...for publicly owned treatment works in existence on July 1, 1977...effluent limitations based upon secondary treatment[.]"); see also 40 C.F.R. pt 133. In addition to secondary treatment requirements, POTWs are also subject to water quality-based effluent limits if necessary to achieve applicable state water quality standards. See CWA § 301(b)(1)(C). See also 40 C.F.R. § 122.44(a)(1) ("...each NPDES permit shall include...[t]echnology-based effluent limitations based on: effluent limitations and standards published under section 301 of the Act") and (d)(1) (same for water quality standards and state requirements). NPDES regulations similarly identify the "POTW" as the entity subject to regulation. See 40 C.F.R. § 122.21(a) (requiring "new and existing POTWs" to submit information required in 122.21(j)," which in turn requires "all POTWs," among others, to provide permit application information).

The CWA and its implementing regulations broadly define "POTW" to include not only wastewater treatment plants but also the sewer systems and associated equipment that collect wastewater and convey it to the treatment plants. When a municipal satellite collection system conveys wastewater to the POTW treatment plant, the scope of NPDES authority extends to both the owner/operators of the treatment facility and the municipal satellite collection system, because the POTW is discharging pollutants.

Under section 212 of the Act,

"(2)(A) The term 'treatment works' means any devices and systems used in the storage, treatment, recycling, and reclamation of municipal sewage or industrial wastes of a liquid nature to implement section 1281 of this title, or necessary to recycle or reuse water at the most economical cost over the estimated life of the works, including intercepting sewers, outfall sewers, *sewage collection systems* [emphasis added], pumping, power, and other equipment, and their appurtenances; extensions, improvements, remodeling, additions, and alterations thereof; elements essential to provide a reliable recycled supply such as

standby treatment units and clear well facilities; and any works, including site acquisition of the land that will be an integral part of the treatment process (including land used for the storage of treated wastewater in land treatment systems prior to land application) or is used for ultimate disposal of residues resulting from such treatment.

(B) In addition to the definition contained in subparagraph (A) of this paragraph, 'treatment works' means any other method or system for preventing, abating, reducing, storing, treating, separating, or disposing of municipal waste, including storm water runoff, or industrial waste, including waste in combined storm water and *sanitary sewer systems* [emphasis added]. Any application for construction grants which includes wholly or in part such methods or systems shall, in accordance with guidelines published by the Administrator pursuant to subparagraph (C) of this paragraph, contain adequate data and analysis demonstrating such proposal to be, over the life of such works, the most cost efficient alternative to comply with sections 1311 or 1312 of this title, or the requirements of section 1281 of this title."

EPA has defined POTW as follows:

"The term *Publicly Owned Treatment Works* or *POTW* [emphasis in original]...includes any devices and systems used in the storage, treatment, recycling and reclamation of municipal sewage or industrial wastes of a liquid nature. It also includes sewers, pipes and other conveyances only if they convey wastewater to a POTW Treatment Plant. The term also means the municipality as defined in section 502(4) of the Act, which has jurisdiction over the Indirect Discharges to and the discharges from such a treatment works."

See 40 C.F.R. §§ 403.3(q) and 122.2.

Thus, under the CWA and its implementing regulations, wastewater treatment plants and the sewer systems and associated equipment that collect wastewater and convey it to the treatment plants fall within the broad definition of "POTW."

The statutory and regulatory definitions plainly encompass both the POTW treatment plant and municipal satellite collection systems conveying wastewater to the POTW treatment plant even if the treatment plant and the satellite collection system have different owners. Municipal satellite collection systems indisputably fall within the definition of a POTW. First, they are "sewage collection systems" under section 212(A) and "sanitary sewer systems" under section 212(B). Second, they convey wastewater to a POTW treatment plant for treatment under 40 C.F.R. § 403.3(q)). The preamble to the rule establishing the regulatory definition of POTW supports the reading that the treatment plant comprises only one portion of the POTW. *See* 44 Fed. Reg. 62260, 62261 (Oct. 29, 1979).⁷ Consistent with Region 1's interpretation, courts have similarly

⁷ "A new provision...defining the term 'POTW Treatment Plant' has been added to avoid an ambiguity that now exists whenever a reference is made to a POTW (publicly owned treatment works). ...[T]he existing regulation defines a POTW to include both the treatment plant and the sewer pipes and other conveyances leading to it. As a result, it is unclear whether a particular reference is to the pipes, the treatment plant, or both. The term "POTW

taken a broad reading of the terms treatment works and POTW.⁸ Finally, EPA has long recognized that a POTW can be composed of different parts, and that sometimes direct control is required under a permit for all parts of the POTW system, not just the POTW treatment plant segment. *See Multijurisdictional Pretreatment Programs Guidance Manual*, Office off Water (4203) EPA 833-B-94-005 (June 1994) at 19. ("If the contributing jurisdiction owns or operates the collection system within its boundaries, then it is a co-owner or operator of the POTW. As such, it can be included on the POTW's NPDES permit and be required to develop a pretreatment program. Contributing jurisdictions should be made co-permittees where circumstances or experience indicate that it is necessary to ensure adequate pretreatment program implementation."). The Region's interpretation articulated here is consistent with the precepts of the pretreatment program, which pertains to the same regulated entity, i.e., the POTW.⁹

Thus, under the statutory and regulatory definitions, a satellite collection system owned by one municipality that transports municipal sewage to another portion of the POTW owned by another municipality can be classified as part of a single integrated POTW system discharging to waters of the U.S.

(2) If the latter, how far up the collection system does NPDES jurisdiction reach, i.e., where does the "collection system" end and the "user" begin?

NPDES jurisdiction extends beyond the treatment plant to the outer boundary of the municipallyowned sewage collection systems, that is, to the outer bound of those sewers whose purpose is to transport wastewater for others to a POTW treatment plant for treatment, as explained below.

As discussed in response to Question 1 above, the term "treatment works" is defined to include "sewage collection systems." CWA § 212. In order to identify the extent of the sewage collection system for purposes of co-permittee regulation—*i.e.*, to identify the boundary between the portions of the collection system that are subject to NPDES requirements and those that are not—Region 1 is relying on EPA's regulatory interpretation of the term "sewage collection system." In relevant part, EPA regulations define "sewage collection system" at 40 C.F.R. § 35.905 as:

treatment plant" will be used to designate that portion of the municipal system which is actually designed to provide treatment to the wastes received by the municipal system."

⁸ See, e.g., United States v. Borowski, 977 F.2d 27, 30 n.5 (1st Cir. 1992) ("We read this language [POTW definition] to refer to such sewers, pipes and other conveyances that are publicly owned. Here, for example, the City of Burlington's sewer is included in the definition because it conveys waste water to the Massachusetts Water Resource Authority's treatment works."); *Shanty Town Assoc. v. Envtl. Prot. Agency, 843 F.2d 782, 785* (4th Cir. 1988) ("As defined in the statute, a 'treatment work' need not be a building or facility, but can be any device, system, or other method for treating, recycling, reclaiming, preventing, or reducing liquid municipal sewage and industrial waste, including storm water runoff.") (citation omitted); *Comm. for Consideration Jones Fall Sewage System v. Train,* 375 F. Supp. 1148, 1150-51 (D. Md. 1974) (holding that NPDES wastewater discharge permit coverage for a wastewater treatment plant also encompasses the associated sanitary sewer system and pump stations under § 1292 definition of "treatment work").

⁹ The fact that EPA has endorsed a co-permittee approach in addressing pretreatment issues in situations where the downstream treatment plant was unable to adequately regulate industrial users to the collection system in another jurisdiction reinforces the approach taken here.

".... each, and all, of the common lateral sewers, within a publicly owned treatment system, which are primarily installed to receive waste waters directly from facilities which convey waste water from individual structures or from private property and which include service connection "Y" fittings designed for connection with those facilities. The facilities which convey waste water from individual structures, from private property to the public lateral sewer, or its equivalent, are specifically excluded from the definition...."

Put otherwise, a municipal satellite collection system is subject to NPDES jurisdiction under the Region's approach insofar as it transports wastewater for others to a POTW treatment plant for treatment. This test (i.e., common sewer installed to receive and carry waste water from others) allows Region 1 to draw a principled, predictable and readily ascertainable boundary between the POTW's collection system and the users. This test would exclude, for example, single user branch drainpipes that collect and transport wastewater from plumbing fixtures in a commercial building or public school to the common lateral sewer, just as service connections from private residential structures to lateral sewers are excluded. This type of infrastructure would not be considered part of the collection system, because it is not designed to receive and carry wastewaters from other users. Rather, it is designed to transport its users' wastewater to such a common collection system at a point further down the sanitary sewer system.

EPA's reliance on the definition of "sewage collection system" from the construction grants regulations for interpretative guidance is reasonable because these regulations at 40 C.F.R. Part 35, subpart E pertain to grants specifically for POTWs, the entity that is the subject of this NPDES policy. Additionally, the term "sewage collection systems" expressly appears in the definition of treatment works under section 212 of the Act as noted above.

(3) Do municipal satellite collection systems "discharge [] a pollutant" within the meaning of the statute and regulations?

Yes, the collection system "discharges a pollutant" because it adds pollutants to waters of the U.S. from a point source. This position is consistent with the definition of "discharge of a pollutant" at 40 C.F.R. § 122.¹⁰ The fact that a collection system may be located in the upper reaches of the POTW and not necessarily near the ultimate discharge point at the treatment plant, or that its contribution may be commingled with other wastewater flows prior to the discharge point, is not material to the question of whether it "discharges" a pollutant and consequently may be subject to conditions of an NPDES permit issued for discharges from the POTW.¹¹ 40 C.F.R. § 122.2 defines "discharge of a pollutant" as follows:

¹⁰ This position differs from that taken by the Region in the *Upper Blackstone* litigation. There, the Region stated that the treatment plant was the discharging entity for regulatory purposes. The Region has clarified this view upon further consideration of the statute, EPA's own regulations and case law and determined that a municipal satellite collection system in a POTW is a discharging entity for regulatory purposes.

¹¹ As explained more fully below, non-domestic contributors of pollutants to the collection system and treatment plant do not require NPDES permits because they are regulated through the pretreatment program under Section 307 of the CWA and are specifically excluded from needing an NPDES permit. 40 C.F.R. § 122.3(c).

"Discharge of a pollutant means:

- (a) Any addition of any 'pollutant'' or combination of pollutants to 'waters of the United States'' from any 'point source,' or
- (b) Any addition of any pollutant or combination of pollutants to the waters of the 'contiguous zone' or the ocean from any point source other than a vessel or other floating craft which is being used as a means of transportation.

This definition includes additions of pollutants into waters of the United States from: surface runoff which is collected or channeled by man; discharges through pipes, sewers, or other conveyances owned by a State, municipality, or other person which do not lead to a treatment works; and discharges through pipes, sewers, or other conveyances, leading into privately owned treatment works. This term does not include an addition of pollutants by any 'indirect discharger.'"

POTW treatment plants as well as the municipal satellite collection systems that comprise portions of the larger POTW and that transport flow to the POTW treatment plant clearly add pollutants or combinations of pollutants to waters of the U.S. and to waters of the "contiguous zone" and are thus captured under sections (a) and (b) of this definition.¹²

(4) Are municipal satellite collection systems "indirect dischargers" and thus excluded from NPDES permitting requirements?

No, municipal satellite collection systems that convey wastewater from domestic sources to another portion of the POTW for treatment are not "indirect dischargers" to the POTW.

Section 307(b) of the Act requires EPA to establish regulatory pretreatment requirements to prevent the "introduction of pollutants into treatment works" that interfere, pass through or are otherwise incompatible with such works. Section 307 is implemented through the General Pretreatment Regulations for Existing and New Sources of Pollution (40 C.F.R. Part 403) and categorical pretreatment standards (40 C.F.R. Parts 405-471). Section 403.3(i) defines "indirect discharger" as "any non-domestic" source that introduces pollutants into a POTW and is regulated under pretreatment standards pursuant to CWA § 307(b)-(d). The source of an indirect discharge is termed an "industrial user." *Id.* at § 403.3(j). Under regulations governing the

¹² Some municipal satellite collection systems have argued that the addition of pollutants to waters of the United States from pipes, sewers or other conveyances that go to a *treatment plant* are not a "discharge of a pollutant" under 40 C.F.R. § 122.2. This is erroneous. Only one category of such discharges is excluded: indirect discharges. For the reasons explained below in section 4, the satellite system discharges at issue here are not indirect discharges. It is correct that the discharge of wastewater that does not go to the treatment works is included as a discharge under the definition. However, interpreting the *inclusion* of such discharges under the definition as categorically *excluding* the conveyance of other discharges that do go to the treatment works is not a reasonable reading of the regulation. This argument is also flawed in that it incorrectly equates "treatment works," the term used in the definition above, with "treatment plant." To interpret "treatment works" as it appears in the regulatory definition of "discharge of a pollutant" as consisting of only the POTW treatment plant would be inconsistent with the definition of "treatment works" at 40 C.F.R. § 403.3(q), which expressly includes the collection system. *See also* § 403.3(r) (defining "POTW Treatment Plant" as "*that portion* [emphasis added] of the POTW which is designed to provide treatment (including recycling and reclamation) of municipal sewage and industrial waste.")

NPDES permitting program, the term "indirect discharger" is defined as "a non-domestic discharger introducing 'pollutants' to a 'publicly owned treatment works." 40 C.F.R. § 122.2. Indirect dischargers are excluded from NPDES permit requirements at 40 C.F.R. § 122.3(c), which provides, "The following discharges do not require an NPDES permit: . . . The introduction of sewage, industrial wastes or other pollutants into publicly owned treatment works by indirect dischargers."

Municipal satellite collection satellite systems are not indirect dischargers as that term is defined under part 122 or 403 regulations. Unlike indirect dischargers, municipal satellite collection systems are not a non-domestic discharger "introducing pollutants" to POTWs as defined in 40 C.F.R. § 122.2. Instead, they themselves fall within the definition of POTW, whose components consist of the municipal satellite collection system owned and operated by one POTW and a treatment system owned and operated by another POTW. Additionally, they are not a non-domestic *source* regulated under section 307(b) that introduces pollutants into a POTW within the meaning of § 403.3(i). Rather, they are part of the POTW and collect and convey municipal sewage from industrial, commercial and domestic users of the POTW.

The Region's determination that municipal satellite collection systems are not indirect dischargers is, additionally, consistent with the regulatory history of the term indirect discharger. The 1979 revision of the part 122 regulations defined "indirect discharger" as "a non-municipal, non-domestic discharger introducing pollutants to a publicly owned treatment works, which introduction does not constitute a 'discharge of pollutants'..." *See* National Pollutant Discharge Elimination System, 44 Fed. Reg. 32854, 32901 (June 7, 1979). The term "non-municipal" was removed in the Consolidated Permit Regulations, 45 Fed. Reg. 33290, 33421 (May 19, 1980) (defining "indirect discharger" as "a nondomestic discharger..."). Although the change was not explained in detail, the substantive intent behind this provision remained the same. EPA characterized the revision as "minor wording changes." 45 Fed. Reg. at 33346 (Table VII: "Relationship of June 7[, 1979] Part 122 to Today's Regulations"). The central point again is that under any past or present regulatory incarnation, municipal satellite collection systems, as POTWs, are not within the definition of "indirect discharger," which is limited to non-domestic sources subject to section 307(b) that introduce pollutants to POTWs.

(5) How is the Region's rationale consistent with the references to "municipality" in the regulatory definition of POTW found at 40 C.F.R. § 403.3(q), and the definition's statement that "[t] he term also means the municipality....which has jurisdiction over the Indirect Discharges to and the discharges from such a treatment works?"

There is no inconsistency between the Region's view that municipally-owned satellite collection systems fall within the definition of POTW, and the references to municipality in 40 C.F.R. § 403.3(q), including the final sentence of the regulatory definition of POTW in the pretreatment regulations.

The Region's co-permitting rationale is consistent with the first part of the pretreatment program's regulatory definition of POTW, because the Region is only asserting NPDES jurisdiction over satellite collection systems that are owned by a "State or municipality (as defined by section 502(4) of the Act)." The term "municipality" as defined in CWA § 502(4)

"means a city, town, borough, county, parish, district, association, or other public body created by or pursuant to State law and having jurisdiction over disposal of sewage, industrial wastes, or other wastes..." Thus, in order to qualify under this definition, a wastewater collection system need only be "owned by a State or municipality." There is no requirement that the constituent components of a regionally integrated POTW, *i.e.*, the collection system and regional centralized POTW treatment plant, be owned by the same State or municipal entity.

Furthermore, there is no inconsistency between the Region's view that a satellite collection system is part of a POTW, and the final sentence of the regulatory definition of POTW in the pretreatment regulations. As noted above, the sentence provides that "POTW" may "also" mean a municipality which has jurisdiction over indirect discharges to and discharges from the treatment works. This is not a limitation because of the use of the word "also" (contrast this with the "only if" language in the preceding sentence of the regulatory definition).

(6) How does the Region's rationale comport with the permit application and signatory requirements under NPDES regulations?

"Any person who discharges or proposes to discharge pollutants"... must comply with permit application requirements set forth in 40 C.F.R. § 122.21 ("Application for a Permit"), including the duty to apply in subsection 122.21(a). It is the operator's duty to obtain a permit. See 40 C.F.R. § 122.21(b). An operator of a sewage collection system in a regionally integrated treatment works is operating a portion of the POTW and thus can be asked to submit a separate permit application pursuant to § 122.21(a) (requiring applicants for "new and existing POTWs" to submit information required in 122.21(j)," which in turn requires "all POTWs," among others, to provide permit application information). In the Region's experience, however, sufficient information about the collection system can be obtained from the treatment plant operator's permit application. The NPDES permit application for POTWs solicits information concerning portions of the POTW beyond the treatment plant itself, including the collection system used by the treatment works. See 40 C.F.R. § 122.21(j)(1). Where this information is not sufficient for writing permit conditions that apply to a separately owned municipal satellite system, EPA can request that the satellite system to submit an application with the information required in 122.21(j), or alternatively use its authority under CWA section 308 to solicit the necessary information. Because Region 1 believes that it will typically receive information sufficient for NPDES permitting purposes from the POTW treatment plant operator's application, the Region will formalize its historical practice by issuing written waivers to exempt municipal satellite collection systems from permit application and signatory requirements in accordance with 40 C.F.R. § 122.21(j).¹³ To the extent the Region requires additional information, it intends to use its information collection authority under CWA § 308.

IV. Basis for the Specific Conditions to which the Municipal Satellite Collection Systems are Subject as Co-permittees

¹³ EPA may waive applications for municipal satellite collection systems, when requiring such applications may result in duplicative or immaterial information. The Regional Administrator ("RA") may waive any requirement of this paragraph if he or she has access to substantially identical information. 40 C.F.R. § 122.21(j). *See generally*, 64 Fed. Reg. 42440 (August 4, 1999). The RA may also waive any application requirement that is not of material concern for a specific permit. *Id*.

Section 402(a) of the CWA is the legal authority for extending NPDES conditions to all portions of the municipally-owned treatment works to ensure proper operation and maintenance and to reduce the quantity of extraneous flow into the POTW. This section of the Act authorizes EPA to issue a permit for the "discharge of pollutants" and to prescribe permit conditions as necessary to carry out the provisions of the CWA, including Section 301 of the Act. Among other things, Section 301 requires POTWs to meet performance-based requirements based on secondary treatment technology, as well as any more stringent requirements of State law or regulation, including water quality standards. *See* CWA § 301(b)(1)(B),(C).

The Region imposes requirements on co-permittees when it determines that they are necessary to assure continued achievement of effluent limits based on secondary treatment requirements and state water quality standards in accordance with sections 301 and 402 of the Act, and to prevent unauthorized discharges of sewage from downstream collection systems. With respect to achieving effluent limits, the inclusion of the satellite systems as co-permittees may be necessary when high levels of I/I dilute the strength of influent wastewater and increase the hydraulic load on treatment plants, which can reduce treatment efficiency (*e.g.*, result in violations of technology-based percent removal limitations for BOD and TSS due to less concentrated influent, or violation of other technology-based or water quality-based effluent limitations due to reduction in treatment efficiency). Excess flows from an upstream collection system can also lead to bypassing a portion of the treatment process, or in extreme situations make biological treatment facilities inoperable (*e.g.*, wash out the biological organisms that treat the waste).

By preventing excess flows, the co-permittee requirements will also reduce water quality standards violations that result from SSOs by lessening their frequency and extent. *See Exhibit* B (Analysis of extraneous flow trends and SSO reporting for representative systems). SSOs that reach waters of the U.S. are discharges in violation of section 301(a) of the CWA to the extent not authorized by an NPDES permit.

Imposing standard permit conditions on the satellite communities may be necessary to give full effect to some of the standard permit conditions applicable to all NPDES permits at 40 C.F.R. § 122.41 . To illustrate, NPDES permitting regulations require standard conditions that "apply to all NPDES permits," pursuant to 40 C.F.R. § 122.41, including a duty to mitigate and to properly operate and maintain "all facilities and systems of treatment and control (and related appurtenances) which are installed or used by the permittee to achieve compliance with the conditions of the permit." *Id.* at § 122.41(d), (e). If the owner or operator of a downstream POTW treatment plant is unable, due to legal constraints for example, or unwilling to ensure that upstream collection systems are implementing requirements concerning the collection system, such as I/I requirements, making the upstream POTW collection system subject to its own permit requirements may be the only or best available option to give full effect to these permit obligations.

V. Conclusion

For all the reasons above, Region 1 has determined that it is reasonable to, as necessary, directly regulate municipal satellite collection systems as co-permittees when issuing NPDES permits for discharges from regionally integrated treatment works.

Exhibit A

Name	Issue Date
Massachusetts Water Resources Authority – Clinton (NPDES Permit No. MA0100404)	September 27, 200
City of Brockton (NPDES Permit No. MA0101010)	May 11, 2005
City of Marlborough (NPDES Permit No. MA0100480)	May 26, 2005
Westborough Wastewater Treatment Plant (NPDES Permit No. MA0100412)	May 20, 2005
Lowell Regional Wastewater Utilities (NPDES Permit No. MA0100633)	September 1, 2005
Town of Webster Sewer Department (NPDES Permit No. MA0100439)	March 24, 2006
Town of South Hadley, Board of Selectmen (NPDES Permit No. MA0100455)	June 12, 2006
City of Leominster (NPDES Permit No. MA0100617)	September 28, 200
Hoosac Water Quality District (NPDES Permit No. MA0100510)	September 28, 200
Board of Public Works, North Attleborough (NPDES Permit No. MA0101036)	January 4, 2007
Town of Sunapee (NPDES Permit No. 0100544)	February 21, 2007
Lynn Water and Sewer Commission (NPDES Permit No. MA0100552)	March 3, 2007
City of Concord (NPDES Permit No. NH0100331)	June 29, 2007
City of Keene (NPDES Permit No. NH0100790)	August 24, 2007
Town of Hampton (NPDES No. NH0100625)	August 28, 2007
Town of Merrimack, NH (NPDES No. NH0100161)	September 25, 200
City of Haverhill (NPDES Permit No. MA0101621)	December 5, 2007
Greater Lawrence Sanitary District (NPDES Permit No. MA0100447)	August 11, 2005
City of Pittsfield, Department of Public Works (NPDES No. MA0101681)	August 22, 2008

City of Manchester (NPDES No. NH0100447)	September 25, 2008
City of New Bedford (NPDES Permit No. MA0100781)	September 28, 2008
Winnipesaukee River Basin Program Wastewater Treatment Plant (NPDES Permit No. NH0100960)	June 19, 2009
City of Westfield (NPDES Permit No. MA0101800)	September 30, 2009
Hull Permanent Sewer Commission (NPDES Permit No. MA0101231)	September 1, 2009
Gardner Department of Public Works (NPDES Permit No. MA0100994)	September 30, 2009

<u>Exhibit B</u>

Analysis of extraneous flow trends and SSO reporting for representative systems I. <u>Representative POTWS</u>

The **South Essex Sewer District (SESD)** is a regional POTW with a treatment plant in Salem, Massachusetts. The SESD serves a total population of 174,931 in six communities: Beverly, Danvers, Marblehead, Middleton, Peabody and Salem. The **Charles River Pollution Control District (CRPCD)** is a regional POTW with a treatment plant in Medway, Massachusetts. The CRPCD serves a total population of approximately 28,000 in four communities: Bellingham, Franklin, Medway and Millis. The CRPCD has been operating since 2001 under a permit that places requirements on the treatment plant to implement I/I reduction programs with the satellite collection systems, while SESD's existing permit does not include specific I/I requirements related to the satellite collection systems, in contrast to Region 1's current practice of including the satellite collection systems as co-permittees.

II. Comparison of flows to standards for nonexcessive infiltration and I/I

Flow data from the facilities' discharge monitoring reports (DMRs) are shown in comparison to the EPA standard for nonexcessive infiltration/inflow (I/I) of 275 gpcd wet weather flow and the EPA standard for nonexcessive infiltration of 120 gallons per capita per day (gpcd) dry weather flow; the standards are multiplied by population served for comparison with total flow from the facility. See *I/I Analysis and Project Certification*, EPA Ecol. Pub. 97-03 (1985); 40 CFR 35.2005(b)(28) and (29).

Figures 1 and 2 show the daily maximum flows (the highest flow recorded in a particular month) for the CRPCD and SESD, respectively, along with monthly precipitation data from nearby weather stations. Both facilities experience wet weather flows far exceeding the standard for nonexcessive I/I, particularly in wet months, indicating that these facilities are receiving high levels of inflow and wet weather infiltration.

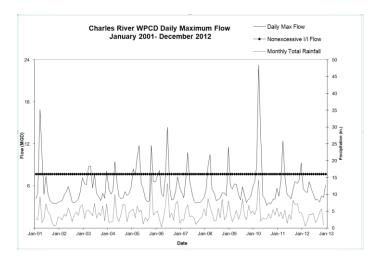


Figure 1. CRPCD Daily Maximum Flow Compared to Nonexcessive I/I Standard

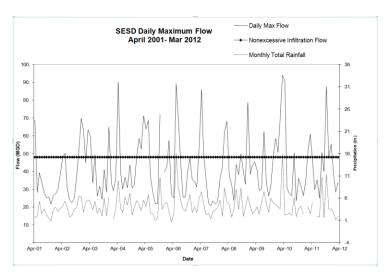
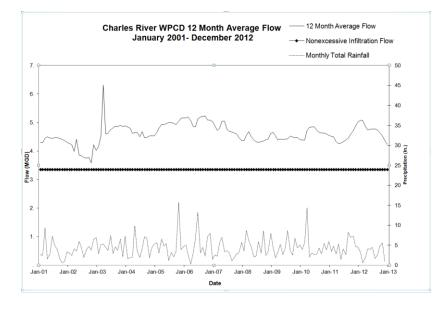


Figure 2. SESD Daily Maximum Flow Compared to Nonexcessive I/I Standard

Figures 3 and 4 shows the average flows for the CRPCD and SESD, which exceed the nonexcessive infiltration standard for all but the driest months. This indicates that these systems experience high levels of groundwater infiltration into the system even during dry weather.

Figure 3. CRPCD 12 Month Average Flow Compared to Nonexcessive Infiltration Standard



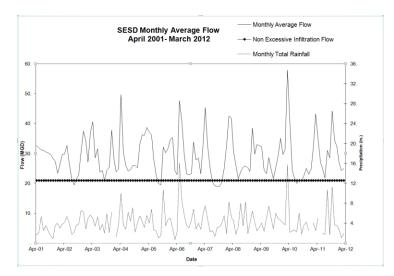


Figure 4. SESD Monthly Average Flow Compared to Nonexcessive Infiltration Standard

II. Flow Trends

Successful I/I reduction programs should result in decreases in wet weather flows to the treatment plant over the long term. Figures 5 and 6 show the trend in maximum daily flows since 2001. The maximum daily flow reflects the highest wet weather flow for each month. Charts are shown for both the reported maximum daily flow and for a one year rolling average of the maximum daily flow (provided to reduce the impact of seasonality on the regression results). The linear regressions indicates a weak trend over this time period of increasing maximum daily flow; while most of the variability from year to year is due to changes in precipitation, the trends are generally inconsistent with reduction in maximum daily flow over this time period. This indicates that I/I has not been reduced in either system.

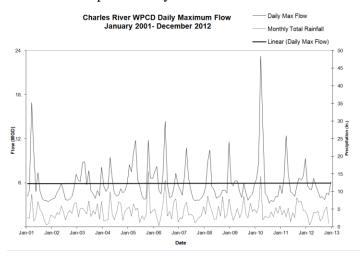
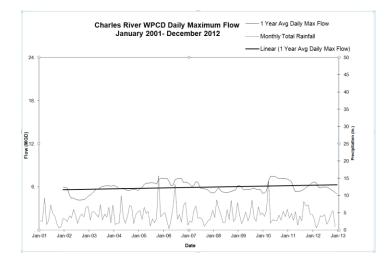
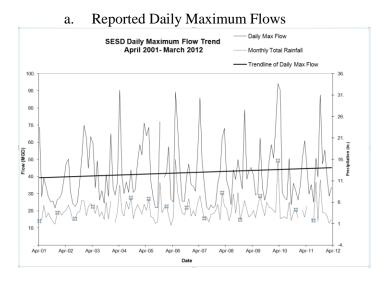


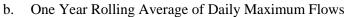
Figure 5. CRPCD Daily Maximum Flow Trends a. Reported Daily Maximum Flows

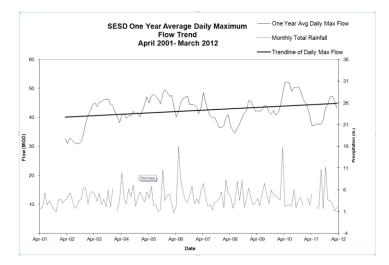
b. One Year Rolling Average of Daily Maximum Flows











III. Violations Associated with Wet Weather Flows

The CRPCD has experienced permit violations that appear to be related to I/I, based on their occurrence during wet weather months when excessive I/I standards are exceeded. Figure 7 shows violations of CRPCD's effluent limits for CBOD (concentration) and TSS (concentration and percent removal). Thirteen of the nineteen violations occurred during months when daily maximum flows exceeded the EPA standard.

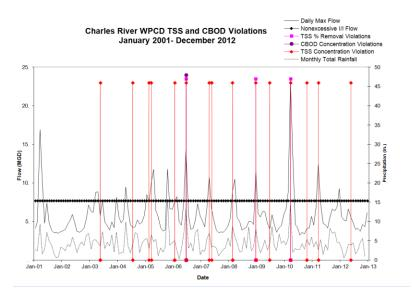
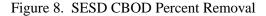
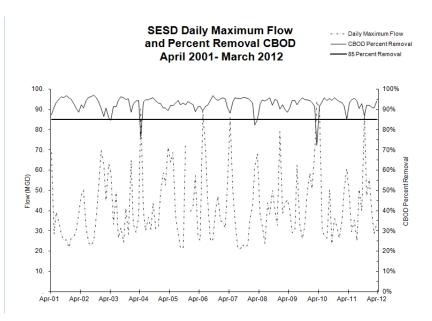


Figure 7. CRPCD CBOD and TSS Effluent Limit Violations

In addition, SESD has been unable to achieve the secondary treatment requirement of 85% CBOD removal, also related to I/I. Figure 8 shows SESD's results for removal of CBOD, in percentage, as compared to maximum daily flow. SESD had three months where CBOD removal fell below 85%, all during months with high maximum daily flows. While SESD's current permit requires 85% removal in dry weather, so that these excursions did not constitute permit violations, SESD's proposed draft permit does not limit this requirement to dry weather. Relief from the 85% removal requirement is allowed only when the treatment plant receives flows from CSOs or if it receives less concentrated influent wastewater from separate sewers that is not the result of excessive I/I (including not exceeding the 275 gpcpd nonexcessive I/I standard). 40 CFR § 133.103(a) and (d).





IV. SSO Reporting

In addition, both of these regional POTWs have experienced SSOs within the municipal satellite collection systems. In the SESD system, Beverly, Danvers, Marblehead and Peabody have reported SSOs between 2006 and 2008, based on data provided by MassDEP. In the CRPCD system, Bellingham reported SSOs in its system between 2006 and 2009.

Exhibit C

Form of Regional Administrator's or Authorized Delegate's Waiver of Permit Application Requirements for Municipal Satellite Collection Systems



Re: Waiver of Permit Application and Signatory Requirements for [Municipal Satellite Sewage Collection System]

Dear ____:

Under NPDES regulations, all POTWs must submit permit application information set forth in 40 C.F.R. § 122.21(j) unless otherwise directed. Where the Region has "access to substantially identical information," the Regional Administrator [or Authorized Delegate] may waive permit application requirements for new and existing POTWs. *Id.* Pursuant to my authority under this regulation, I am waiving NPDES permit application and signatory requirements applicable to the above-named municipal satellite collection systems.

Although EPA has the authority to require municipal satellite collection systems to submit individual permit applications, in this case I find that requiring a single permit application executed by the regional POTW treatment plant owner/operator will deliver "substantially identical information," and will be more efficient, than requiring separate applications from each municipal satellite collection system owner/operator. Municipal satellite collection system owners/operators are expected to consult and coordinate with the regional POTW treatment plant operators to ensure that any information provided to EPA about their respective entities is accurate and complete. In the event that EPA requires additional information, it may use its information collection authority under CWA § 308. 33 U.S.C. § 1318.

This notice reflects my determination based on the specific facts and circumstances in this case. It is not intended to bind the agency in future determinations where a separate permit for municipal satellites would not be duplicative or immaterial.

If you have any questions or would like to discuss this decision, please contact [EPA Contact] at [Contact Info].

Sincerely,

Regional Administrator

Fact Sheet Attachment D NPDES No. MA0100897

Endangered Species Act Assessment

Section 7(a) of the Endangered Species Act of 1973, as amended (ESA) grants authority to and imposes requirements upon Federal agencies regarding endangered or threatened species of fish, wildlife, or plants ("listed species") and habitat of such species that has been designated as critical (a "critical habitat"). The ESA requires every Federal agency, in consultation with and with the assistance of the Secretary of Interior, to insure that any action it authorizes, funds, or carries out, in the United States or upon the high seas, is not likely to jeopardize the continued existence of any listed species or result in the destruction or adverse modification of critical habitat. The United States Fish and Wildlife Service (USFWS) administers Section 7 consultations for freshwater species. The National Marine Fisheries Service (NMFS) administers Section 7 consultations for marine species and anadromous fish.

EPA has reviewed the federal endangered or threatened species of fish, wildlife, or plants to determine if any listed species might potentially be impacted by the re-issuance of this NPDES permit. The only listed species that have the potential to be present in the vicinity of the facility is the Atlantic sturgeon (*Acipenser oxyrinchus*). Based on the analysis of potential impacts to Atlantic sturgeon presented below, EPA has determined that impacts to Atlantic sturgeon from the Taunton WWTP, if any, will be insignificant or discountable.

Atlantic Sturgeon Information

The following information was taken from the Status Review of Atlantic Sturgeon (Atlantic Sturgeon Status Review Team. 2007. Status Review of Atlantic sturgeon (*Acipenser oxyrinchus oxyrinchus*). Report to National Marine Fisheries Service, Northeast Regional Office. February 23, 2007.)

Taunton River – Massachusetts and Rhode Island (page 11)

"Historical records indicate that Atlantic sturgeon spawned in the Taunton River at least until the turn of the century (Tracy 1905). A gill net survey was conducted in the Taunton River during 1991 and 1992 to document the use of this system by sturgeon. Three subadult Atlantic sturgeon were captured but were determined to be non-natal fish (Burkett and Kynard 1993). In June 2004, a fisherman fishing in state waters noted that the first three fathoms of towed up gear held three juvenile Atlantic or shortnose sturgeon (Anoushian 2004). Trawlers fishing in state waters (less than three miles offshore) also occasionally report Atlantic sturgeon captures. Since 1997, only two sturgeon have been captured by the Rhode Island Department of Environmental Management Trawl Survey (RIDEM), one measuring 85 cm TL was captured in 1997 in Narragansett Bay, and another (130 cm TL) was captured in October 2005 in Rhode Island Sound (A. Libby, RIDEM, Pers. Comm. 2006). The NMFS observer program has also documented Atlantic sturgeon bycatch off the coast of Rhode Island in Federal waters. Since spawning adults were not

found during the expected spawning period of May and June, it is likely that a spawning population of Atlantic sturgeon does not occur in the Taunton River, though the system is used as a nursery area for Atlantic sturgeon (Burkett and Kynard 1993)."

New York Bight DPS [Distinct Population Segment] Taunton River – Rhode Island and Massachusetts (page 42)

"Historic upstream migration of Atlantic sturgeon in the Taunton River is unknown. Currently, Atlantic sturgeon are restricted to the lower 70 km of the river as a result of the Town River Pond Dam, allowing access to 89% of the river. However, there has been no evidence of Atlantic sturgeon spawning in this river in recent years (last 15 years). Though spawning habitat is likely available, it is unlikely that water quality conditions are favorable for supporting nursery habitat as the river suffers from low DO (< 5 mg/L) and high ammonia-nitrogen levels (> 0.2 mg/L) (Taunton River Journal 2006). Surveys conducted in 1970 for American shad noted DO levels as low as 0.3 mg/L and ammonia-nitrogen levels as high as 1.22 mg/L (Taunton River Journal 2006). Low DO and excessive nutrient levels are still observed in the river, but water quality has slightly improved since 1970 (Taunton River Journal 2006). The river passes through several municipalities from which 23 million gallons of treated wastewater is added to the river daily; the majority of which is produced from a single treatment facility in the city of Brockton. In 2003, the EPA noted the Brockton facility was in violation of its discharge permit on many occasions, when it released water with excessive nutrient loads."

Ammonia-nitrogen discharges have been addressed through permit limits on ammonia-nitrogen for facilities on the Taunton River and its tributaries, including the Taunton WWTP. The permit violations at the Brockton facility referenced in the Status Review document have been addressed through an facility upgrade and Infiltration/Inflow reduction plan implemented at the Brockton facility, which have resulted in reduced wet weather-related high flows and improved permit compliance.

Based on the information included in the Status Review document, Atlantic sturgeon are present in the Taunton River, although it is unclear whether the range extends upstream to the location of the Taunton WWTP discharge. For purposes of this analysis, EPA assumes that Atlantic sturgeon may be present in the vicinity of the discharge. While spawning activity is not likely to take place in the river, the species is expected to use this habitat as a nursery.

Facility Description

The Taunton Wastewater Treatment Facility is engaged in the collection and treatment of municipal wastewater, including industrial wastewater from 12 non-categorical significant industrial users and 10 categorical industrial users (including a semiconductor manufacturer, battery manufacturer and metal finishers). The facility provides advanced treatment and single stage ammonia-nitrogen removal. Figure 2. The wastewater treatment processes are as follows:

At the headworks, wastewater passes through one of two mechanically cleaned bar screens or a bypass bar rack. Lime is added for pH control and flocculation. After screening, the wastewater passes through a distribution structure and then to one of three primary settling tanks. Grit is removed by pumping primary sludge to a cyclone degritter. After settling, the flow continues on through one of two parallel treatment trains. Each treatment train, or "Battery," consists of a bank of three aeration tanks and two secondary settling tanks. Battery 2 is twice the size of Battery 1 and the flow is split approximately 2/3 to 1/3, with adjustments depending on treatment performance. After settling, the recombined flow is sent to the chlorine contact chamber where it is disinfected with the flow paced addition of liquid hypochlorite and dechlorinated with bisulfate. Defoamer is added for suppression of foam at the discharge. The effluent passes through a reaeration cascade to a 36" pipe leading to a headwall on the bank of the Taunton River. Sludge is dewatered by centrifuge and is sent for co-disposal at the Taunton Municipal Sanitary Landfill.

The treatment process described reflects a treatment plant rehabilitation and upgrade project completed in 2004. The rehabilitation and upgrade included the construction of increased pumping capacity, conversion of the activated sludge aeration facilities from pure oxygen to air, addition of two new aeration tanks, replacement of the influent screens, and rehabilitation of the primary clarifiers.

The sewage collection system is partially combined, with over 150 miles of sewer and 20 pump stations in the municipalities of Taunton, Raynham, Dighton and Norton. Table 2 below shows the number of households served in each municipality.

Under this proposed action, the facility is permitted to discharge from two outfalls. Outfall 001 is the wastewater treatment plant outfall and is located on the west bank of the Taunton River at the end of West Water Street in Taunton. Outfall 004 is the single remaining combined sewer overflow (CSO), located north of the WWTP, behind the Taunton Municipal Light plant on West Water Street. Discharges from Outfall 004 are intermittent (i.e. 3 activations in 2010) and occur only in wet weather conditions. Pursuant to a 2008 Administrative Order from EPA, the City is required to work on improving its collection system and to evaluate its ability to eliminate the CSO outfall through the collection system improvements. If the collection system improvements by themselves will not eliminate the CSO outfall, the AO requires that the City submit and plan and schedule for additional options.

NPDES No. MA0100897

Receiving Water Description

The Taunton WWTP discharges to segment MA62-02 of the Taunton River, extending from the Rte 24 Bridge to the Berkley Bridge in Dighton/Berkley. The Massachusetts Surface Water Quality Standards (314 CMR 4.06 – Table 18) classify this segment of the River as Class SB-Shellfishing (R) and CSO.

Class SB - These waters are designated as a habitat for fish, other aquatic life and wildlife and for primary and secondary contact recreation. In approved areas they shall be suitable for shellfish harvesting with depuration (Restricted Shellfish Areas). These waters shall have consistently good aesthetic value. (314 CMR 4.05(4)(b))

Restricted shellfishing areas are designated as "(R)". These waters are subject to more stringent regulation in accordance with the rules and regulations of the Massachusetts Division of Marine Fisheries pursuant to M.G.L. c. 130, § 75. These include applicable criteria of the National Shellfishing Sanitation Program. (314 CMR 4.06(4))

CSO - (314 CMR 4.06(10)) These waters are identified as impacted by the discharge of combined sewer overflows in the classification tables in 314 CMR 4.06(3). Overflow events may be allowed by the permitting authority without a variance or partial use designation provided that:

a. an approved facilities plan under 310 CMR 41.25 provides justification for the overflows;

b. the Department finds through a use attainability analysis, and EPA concurs, that achieving a greater level of CSO control is not feasible for one of the reasons specified at 314 CMR 4.03(4);

c. existing uses and the level of water quality necessary to protect the existing uses shall be maintained and protected; and

d. public notice is provided through procedures for permit issuance and facility planning under M.G.L. c. 21, §§ 26 through 53 and regulations promulgated pursuant to M.G.L.c. 30A. In addition, the Department will publish a notice in the *Environmental Monitor*. Other combined sewer overflows may be eligible for a variance granted through permit issuance procedures. When a variance is not appropriate, partial use may be designated for the segment after public notice and opportunity for a public hearing in accordance with M.G.L. c. 30A.

The current permit incorrectly lists the Taunton River segment at the point of discharge as Class B (freshwater). The draft permit corrects this error. Effluent limitations for fecal coliform and total copper have been made more stringent based on the SB criteria.

The Massachusetts 2010 303(d) list (Category 5 of the Year 2010 Integrated List of Waters) lists this segment of the Taunton River, Segment MA62-02, as impaired due to pathogens. The segments of the River downstream of this segment, to the mouth of the River at the Braga Bridge in Fall River, are listed as impaired for pathogens and organic enrichment/low dissolved oxygen.

Mount Hope Bay, which receives the discharge of the Taunton River, is listed as impaired for fishes bioassessments, total nitrogen, dissolved oxygen, temperature, fecal coliform and chlorophyll-a.

Pollutant Discharges Permitted and Potential Effects on Atlantic Sturgeon

The draft permit includes water quality based effluent limitations on all pollutants for which the Taunton WWTP has a reasonable potential to cause, or contributes to, an exceedance of water quality standards in the receiving water. These include effluent limitations on carbonaceous biochemical oxygen demand (CBOD₅), total suspended solids (TSS), pH, DO, total residual chlorine, bacteria, total nitrogen, copper, and whole effluent toxicity. The derivation of these permit limits is discussed below.

Biochemical Oxygen Demand (BOD₅) and Carbonaceous Biochemical Oxygen Demand (CBOD₅)

Limits for BOD₅ and CBOD₅ are the same as in the current permit. Publicly Owned Treatment Works (POTWs) are subject to the secondary treatment requirements set forth at 40 CFR Part 133. The permit alternates BOD₅ and CBOD₅ limits seasonally. For November through March the standard secondary treatment requirements for BOD₅ (30 mg/l avg monthly; 45 mg/l avg weekly) apply based on the requirements set forth at 40 C.F.R. § 133.102(a)(1), (2), (3), and 40 CFR § 122.45(f). For April through October, the permit contains more stringent water quality based limitations for CBOD₅. The limits are an average monthly concentration of 15 mg/l, and a weekly average concentration of 15 mg/l, with accompanying mass limitations. These were established by the MassDEP as a wasteload allocation for BOD₅. These limits are more stringent than those required in 40 CFR §133.102(a)(4).

EPA has determined that these effluent limits are sufficient to ensure that discharges from this facility do not cause an excursion below the Massachusetts water quality standard, which requires that Class B waters attain a minimum DO saturation of 5.0 mg/l. While information regarding the impact of DO levels on Atlantic sturgeon specifically are not available, the related species shortnose sturgeon are known to be adversely affected by DO levels below 5 mg/l (Jenkins et al. 1994, Niklitschek 2001), the same threshold established in the Massachusetts WQS. As such, the BOD criteria are protective of Atlantic sturgeon in the Taunton River.

Total Suspended Solids (TSS)

Limits for TSS are the same as in the current permit. The draft permit includes average monthly and average weekly TSS limitations that are based on secondary treatment requirements set forth at 40 C.F.R. §133.102(b)(1), (2), and (3), and 40 CFR § 122.45(f) for November through March. For April through October, the TSS limits are based on the wasteload allocation. The maximum daily concentration shall continue to be reported.

TSS can affect aquatic life directly by killing them or reducing growth rate or resistance to disease, by preventing the successful development of fish eggs and larvae, by modifying natural movements and migration, and by reducing the abundance of available food (EPA 1976). These effects are caused by TSS decreasing light penetration and by burial of the benthos. Eggs and larvae are most vulnerable to increases in solids, but this area is not considered spawning habitat for Atlantic sturgeon.

Studies of the effects of turbid waters on fish suggest that concentrations of suspended solids can reach thousands of milligrams per liter before an acute toxic reaction is expected (Burton 1993). The studies reviewed by Burton demonstrated lethal effects to fish at concentrations of 580mg/L to 700,000mg/L depending on species. Sublethal effects have been observed at substantially lower turbidity levels. For example, prey consumption was significantly lower for striped bass larvae tested at concentrations of 200 and 500 mg/L compared to larvae exposed to 0 and 75 mg/L (Breitburg 1988 in Burton 1993). Studies with striped bass adults showed that pre-spawners did not avoid concentrations of 954 to 1,920 mg/L to reach spawning sites (Summerfelt and Moiser 1976 and Combs 1979 in Burton 1993). While there have been no directed studies on the effects of TSS on Atlantic sturgeon, another species of sturgeon, the shortnose sturgeon, have been documented in turbid water in the juvenile and adult stage. Dadswell (1984) reports that shortnose sturgeon are more active under lowered light conditions, such as those in turbid waters. As such, sturgeon species are assumed to be as least as tolerant to suspended sediment as other estuarine fish such as striped bass. Based on this information, it is likely that the stormwater discharge from the site will have an insignificant effect on Atlantic sturgeon.

pH

The draft permit includes pH limitations required as a condition of state certification, that are protective of pH standards set forth at Title 314 CMR 4.05(4)(b)(3), for Class SB waters.

The biological nitrification process uses alkalinity, which tends to lower the pH of wastewater leaving the activated sludge process. Lime is added to supplement alkalinity during the nitrification season, but there are still occasional periods when the pH is depressed below 6.5 SU. The MassDEP has stated that a permitted pH range of 6.0-8.5 SU is protective of State water quality standards, and this range has been included in the draft permit. These pH limits are more stringent than those required under 40 C.F.R. §133.102(c). The monitoring frequency remains once (1) per day.

A pH of 6.0 - 9.0 is harmless to most marine organisms (Ausperger 2004) and is within the normal range of pH for freshwater. As such, no adverse effects to Atlantic sturgeon are likely to occur as a result of the discharge of this pH into the Taunton River.

Bacteria

The Massachusetts Water Quality Standards include criteria for two bacterial indicators for Class SB waters. Fecal coliform bacteria are applicable in water designated for shellfishing and enterococci criteria have been established to protect recreational uses.

Criteria for enterococci were first promulgated for Massachusetts coastal waters by EPA on November 16, 2004 (see 40 CFR 131.41). Massachusetts subsequently adopted enterococci criteria for marine waters into its water quality standards that were approved by EPA on September 19, 2007.

The fecal coliform criteria for SB water designated for shellfishing require that the median or geometric mean MPN not exceed 88 organisms/100 ml, and that no more than 10% of the samples may exceed an MPN of 260/100 ml. The draft permit includes a monthly average (geometric mean) effluent limit of 88 MPN and a maximum daily limit of 260 MPN.

The enterococci criteria require that no single sample exceed 104 colonies per 100 ml and that geometric mean of all samples taken within the most recent six months based on a minimum of five samples shall not exceed 35 colonies per 100 ml. MassDEP views the use of the 90% upper confidence level of 276 cfu/100ml as appropriate for setting the maximum daily limit for enterococci in the draft permit. Therefore EPA has established monthly average (geometric mean) effluent limit of 35 cfu/100ml and daily maximum effluent limit of 276 cfu/100ml for enterococci in the draft permit in order to ensure that the discharge does not cause or contribute to exceedances of Massachusetts Surface Water Quality Standards found at 314 CMR 4.05 (4)(a)4b.

Fecal bacteria are not known to be toxic to aquatic life and are expected to have no direct effect on Atlantic sturgeon.

Dissolved Oxygen

The instantaneous minimum effluent dissolved oxygen limit of 6.0 mg/l or greater is carried forward from the current permit. The limit ensures that dissolved oxygen levels depleted during wastewater treatment process are restored prior to discharge to the Taunton River. The limit is established to protect the dissolved oxygen minimum Water Quality Criteria of 5.0 mg/l for waters designated by the State as Class SB.

While information regarding the impact of DO levels on Atlantic sturgeon specifically are not available, the related species shortnose sturgeon are known to be adversely affected by DO levels below 5 mg/l. Therefore discharges from the Taunton WWTP with DO concentrations of at least 6.0 mg/l are not expected to have an adverse effect on Atlantic sturgeon.

Total Residual Chlorine (TRC)

Chlorine compounds resulting from the disinfection process can be extremely toxic to aquatic life. The instream chlorine criteria are defined in *National Recommended Water Quality Criteria: 2002*, EPA 822R-02-047 (November 2002), as adopted by the MassDEP into the state water quality standards at 314 CMR 4.05(5)(e). The criteria establish that the total residual chlorine in the receiving water should not exceed 7.5 ug/l (chronic) and 13 ug/l (acute). The following is a water quality based calculation of chlorine limits:

Acute Chlorine Salt Water Criteria = 13 ug/l

Chronic Chlorine Salt Water Criteria = 7.5 ug/l

(acute criteria * dilution factor) = Acute (Maximum Daily) 13 ug/l x 3.4 = 44.2 ug/l X 1000 = 0.044 mg/l Maximum Daily.

(chronic criteria * dilution factor) = Chronic (Average Monthly) 7.5 ug/l x 3.4 = 25.5 ug/l X 1000 = 0.026 mg/l Average Monthly

There are a number of studies that have examined the effects of TRC (Post 1987; Buckley 1976; EPA 1986) on fish; however, no directed studies that have examined the effects of TRC on Atlantic sturgeon. The EPA has set the Criteria Maximum Concentration (CMC or acute criteria; defined in 40 CFR 131.36 as equals the highest concentration of a pollutant to which aquatic life can be exposed for a short period of time (1 hour average) without deleterious effects) at 13 ug/l mg/L, based on an analysis of exposure of 24 saltwater animals in 21 genera (EPA 1986) where acute effect values ranged from 26 ug/L for the eastern oyster to 1,418 ug/l for a mixture of two shore crab species. The CMC is set well below the minimum effect values observed in any species tested. As the water quality criteria levels have been set to be protective of even the most sensitive of the 24 saltwater species tested, it is reasonable to assume that the criteria are also protective of Atlantic sturgeon. As such, the discharge of the permitted concentrations of TRC is likely to have an insignificant effect on Atlantic sturgeon.

Total nitrogen

EPA conducted an extensive analysis of the impact of nitrogen loads from the Taunton WWTP and other facilities in the Taunton River Watershed to cause or contribute to eutrophication-related water quality violations in the Taunton River Estuary and Mount Hope Bay and included a seasonal average total nitrogen limit of 3.0 mg/l (May to October) in the new draft permit.¹ The analysis is set forth in pages 12-35 of the Fact Sheet and is not repeated here. The seasonal limit shall be applied on a rolling basis (e.g. the average reported for June shall include May and June of the reporting year as well as July through October of the preceding year). Also, in accordance with 40 CFR 122.45(f), EPA is imposing a monthly average mass limit of 210 lbs/day, also applicable during the months of May through October. This mass limit is based on the monthly average concentration limit and the design flow of the facility, and represents the highest load that the facility can discharge consistent with achieving water quality standards.

¹ The May to October seasonal period is consistent with other Narragansett Bay-related nitrogen limits. See Upper Blackstone Water Pollution Abatement District, MA01002369. The Mount Hope Bay Monitoring Program did not include May and October sampling, so those months were not explicitly included in the loading analysis. However, the Narragansett Bay Fixed Site Monitoring Program extends through October and includes limited data at the end of May and supports the need for permit limits in those months. For example, in 2006 chlorophyll-a concentrations in the last week of May averaged 13 ug/l with a maximum of 25 ug/l, with an average DO at the surface sonde of less than 5.0 mg/l. In 2005, chlorophyll-a concentrations from October 1 through 5 averaged 15 ug/l, with a maximum of 45 ug/l; DO concentrations measured at the near-bottom datasonde were less than 5.0 mg/l for approximately 5% of that time.

The sampling frequency is three times per week. The permit contains a compliance schedule for meeting the nitrogen limits (See Permit Section 1.G).

The total nitrogen limits in the draft permit are designed to address a significant water quality issue and are expected to significantly improve Atlantic sturgeon habitat in the Taunton River and Mount Hope Bay.

Ammonia-nitrogen

The draft permit also carries over the ammonia-nitrogen limits of the current permit of 1 mg/l average monthly and average weekly, and 2 mg/l maximum daily, in the June to September period. EPA notes that the new 3 mg/l total nitrogen limits, once in effect, should be sufficient to ensure that ammonia-nitrogen concentrations are below these limits. The ammonia limits are based on DO impacts and are lower than would be required to meet water quality criteria for ammonia toxicity, While there is a lack of available literature on the impact of ammonia-nitrogen on Atlantic sturgeon, available data with respect to shortnose sturgeon, a related species, indicate that an acute LC50 of 151 mg/l, well above the permit limits. As such, the discharge of the permitted concentrations of TRC is likely to have an insignificant effect on Atlantic sturgeon

Copper

The current permit for this facility contains an effluent limit for total recoverable copper based on the freshwater criteria for class B waters. The correct criteria for SB waters is set forth below in terms of dissolved metals (form used for water quality standard) and total recoverable metals (used for permit limits). See 314 CMR 4.05(5)(e).

Dissolved Criteria CMC ug/l	Dissolved Criteria CCC ug/l	Translator	Total Criteria CMC ug/l	Total Criteria CCC ug/l
4.8	3.1	0.83	5.8	3.7

Permit limits are calculated based on the meeting the criteria in the receiving water under 7Q10 conditions after accounting for the background concentration in the receiving water.

Mass balance:

```
(Upstream 7Q10 flow)*(Background) + (Taunton WWTP design flow)*(permit limit) = Criteria
(Upstream 7Q10 flow + Taunton WWTP flow)
```

Where: Upstream flow = 31.6 cfs Taunton flow = 13 cfs Background copper = 2 ug/l(tr) (median of upstream concentration from WET reports) Criteria = CCC (3.7 ug/l tr) for average monthly permit limit CMC (5.8 ug/l tr) for daily maximum permit limit

The resulting permit limits are:

Average monthly = 8 ug/l Maximum Daily = 15 ug/l

Average Monthly Mass Loading Limits = (constant)(chronic criteria mg/l)(design Q mgd)

(8.34)(0.008 mg/l)(8.4 mgd) = 0.56 lbs/Day

The average monthly limit for total recoverable copper based on the chronic water quality criteria will be 8 ug/l and the maximum daily limit, based on the acute criteria, will be 15 ug/l. These limits are made more stringen than those in the existing permit based upon the use of salt water criteria and revised dilution.

Very few toxicity tests have been conducted with Atlantic sturgeon. In the absence of speciesspecific chronic and acute toxicity data, EPA has identified the EPA aquatic life criteria as the best available scientific information in this case. The draft permit is designed to ensure that the Taunton WWTP discharge will not cause or contribute to conditions exceeding these criteria in the Taunton River. As such, the discharge of the permitted concentrations is likely to have an insignificant effect on Atlantic sturgeon.

Other metals

EPA also reviewed analytical data submitted in connection with the Taunton WET Reports to determine whether the facility discharges other toxic metals. Data from samples of the effluent and receiving water for the period February 2008 through August 2011 are set forth in Table 11 (attachment), along with the relevant water quality criteria for each parameter. The facility discharges none of these metals at concentrations above the water quality criteria, so no limits are required.

As noted above, in the absence of species-specific chronic and acute toxicity data, EPA has identified the EPA aquatic life criteria) as the best available scientific information in this case. As none of these metals are discharged at concentrations above the water quality criteria, these discharges are not expected to adversely affect Atlantic sturgeon.

Whole Effluent Toxicity – (WET)

In addition to analysis of specific toxic pollutants, EPA and MassDEP as a matter of policy include effluent limitations and monitoring requirements for toxicity bioassays (Whole Effluent Toxicity testing) in wastewater treatment facility permits. The principal advantages of such biological techniques are: (1) the effects of complex discharges of many known and unknown constituents can be measured only by biological analyses; (2) bioavailability of pollutants after discharge is best measured by toxicity testing including any synergistic effects of pollutants; and

(3) pollutants for which there are inadequate chemical analytical methods or criteria can be addressed. The draft permit therefore requires the permittee to conduct four chronic (modified acute) WET tests per year, using the species, <u>Ceriodaphnia dubia</u>, to ensure that the discharge does not present toxicity problems. The permit requires an acute LC_{50} limit of $\geq 100\%$. The chronic no observable effects concentration (C-NOEC) limit is calculated to be greater than or equal to the effluent concentration in the receiving water. The inverse of the receiving water concentration (chronic dilution factor) multiplied by one hundred is used to calculate the chronic C-NOEC as a percent limit. $(1/3.4)(100) \geq 29\%$.

The Taunton WWTP has had no violations of either WET limit in the past five years; in fact, while the CNOEC limit is 29%, the facility has achieved a CNOEC of 100% for every WET test in the past five years. These permit limits are designed to prevent toxicity of the effluent and therefore will avoid adverse effects on Atlantic sturgeon.

Dilution and Extent of Discharge Plume

The water quality based effluent limitations for total residual chlorine, copper and whole effluent toxicity discussed above were calculated using a dilution factor calculated based on 7Q10 conditions for the freshwater component of the Taunton River flow in the vicinity of the discharge. The 7Q10 flow is the lowest mean river flow for seven consecutive days to be expected once in ten years. EPA did not include in the calculation of available dilution the additional seawater component of the receiving water, which is transient depending on tidal conditions.

A CORMIX type dilution model or plume mapping study was not performed to characterize the discharge plume from the Taunton WWTP, but given the tidal nature of the receiving water transient plume conditions may develop in the receiving water. In the absence of specific discharge plume information at this facility, EPA reviewed a thermal plume characterization study from a nearby facility to assess the maximum potential extent of a discharge plume in the Taunton River.

The Taunton Municipal Lighting Plant – Clear Flood Power Generating Station is located approximately one mile downstream of the Taunton WWTP, also on the West Bank of the Taunton River. A thermal plume characterization was conducted for the Cleary Flood Station in 2011 in connection with the application for reissuance of its NPDES Permit. This study utilized the Flow-3D model and incorporated calibration data collected in September 2010 to assess the facility's operation at a flow of 18.7 mgd (twice the design flow from the Taunton WWTP) from a forty foot wide surface discharge channel. At low slack tide, determined to be "worst case" conditions, the plume extended across the surface of the river averaging two feet deep and approximately 400' in length, leaving a large zone of passage in the deeper portions of the river (approximately 12 feet deep in that location). While detailed results for non-"worst case" conditions were not presented, the charts presented in the report indicate that the maximum downstream or upstream distance of the plume from the discharge point under any condition studied was approximately 1500 feet. The report noted that 85% of the river's cross sectional

area remained as a zone of passage under the "worst case" conditions. These "worst case" conditions were conservatively estimated and are transient, present only for slack tide conditions expected to last on the order of ten minutes.

In addition the Aquaria desalinization plant, located approximately two miles downstream in Dighton on the opposite bank of the Taunton River, conducted plume modeling in 2005 to support its proposed 33.2 mgd submerged discharge. That study found that under buoyant conditions the plume became laterally mixed at approximately 200 meters with a plume thickness on the order of 2 feet (although this study considered only high tide conditions). The Taunton WWTP discharge is expected to be buoyant because it has lower salinity and higher temperature than the receiving water.

As reported earlier in this letter, the design flow of the Taunton WWTP is 8.14 mgd, less than half that of the Cleary Flood Station and one-fourth that of the Aquaria discharge. While an exact correlation between these discharge plumes is not possible due to a number of variables that are not quantified, it is reasonable to assume that Taunton WWTP's discharge influences the river a distance less than an upstream or downstream distance of 1,500 feet and allows a zone of passage of at least 85% of the river's cross sectional area.

Finding

Based on the analysis of potential impacts to Atlantic sturgeon presented in this letter, EPA has determined that impacts to Atlantic sturgeon from the Taunton WWTP discharge, if any, will be insignificant or discountable. Therefore, EPA has judged that a formal consultation pursuant to Section 7 of the ESA is not required. EPA is seeking concurrence from NMFS regarding this determination through the information in this letter, as well as supporting information contained in the Fact Sheet and the Draft Permit.

Reinitiation of consultation will take place: (a) if new information reveals effects of the action that may affect listed species or critical habitat in a manner or to an extent not previously considered in the consultation; (b) if the identified action is subsequently modified in a manner that causes an effect to the listed species or critical habitat that was not considered in the consultation; or (c) if a new species is listed or critical habitat is designated that may be affected by the identified action.

MASSACHUSETTS DEPARTMENT OF ENVIRONMENTAL PROTECTION COMMONWEALTH OF MASSACHUSETTS 1 WINTER STREET BOSTON, MASSACHUSETTS 02108 UNITED STATES ENVIRONMENTAL PROTECTION AGENCY OFFICE OF ECOSYSTEM PROTECTION REGION I BOSTON, MASSACHUSETTS 02109

JOINT PUBLIC NOTICE OF A DRAFT NATIONAL POLLUTANT DISCHARGE ELIMINATION SYSTEM (NPDES) PERMIT TO DISCHARGE INTO THE WATERS OF THE UNITED STATES UNDER SECTIONS 301 AND 402 OF THE CLEAN WATER ACT, AS AMENDED, AND UNDER SECTIONS 27 AND 43 OF THE MASSACHUSETTS CLEAN WATERS ACT, AS AMENDED, AND REQUEST FOR STATE CERTIFICATION UNDER SECTION 401 OF THE CLEAN WATER ACT.

DATE OF NOTICE: March 20, 2013

PERMIT NUMBER: MA0100897

PUBLIC NOTICE NUMBER: MA-010-13

NAME AND MAILING ADDRESS OF APPLICANT:

The City of Taunton Department of Public Works 90 Ingell Street Taunton, MA 01890

NAME AND ADDRESS OF THE FACILITY WHERE DISCHARGE OCCURS:

Taunton Wastewater Treatment Plant 825 West Water Street Taunton, MA 02780 (and one combined sewer overflow (CSO))

RECEIVING WATER: Taunton River

RECEIVING WATER CLASSIFICATION: Class SB

PREPARATION OF THE DRAFT PERMIT:

The U.S. Environmental Protection Agency (EPA) and the Massachusetts Department of Environmental Protection (MassDEP) have cooperated in the development of a permit for the above identified facility. The effluent limits and permit conditions imposed have been drafted to assure compliance with the Clean Water Act, 33 U.S.C. sections 1251 et seq., the Massachusetts Clean Waters Act, G.L. c. 21, §§ 26-53, 314 CMR 3.00 and State Surface Water Quality Standards at 314 CMR 4.00. EPA has formally requested that the State certify this draft permit pursuant to Section 401 of the Clean Water Act and expects that the draft permit will be

S. Exh. 32

certified. However, sludge conditions in the draft permit are not subject to State certification requirements.

INFORMATION ABOUT THE DRAFT PERMIT:

A fact sheet (describing the type of facility; type and quantities of wastes; a brief summary of the basis for the draft permit conditions; and significant factual, legal and policy questions considered in preparing this draft permit) and the draft permit may be obtained at no cost at http://www.epa.gov/region1/npdes/draft_permits_listing_ma.html or by writing or calling EPA's contact person named below:

Susan Murphy U.S. Environmental Protection Agency – Region 1 5 Post Office Square, Suite 100 (OEP06-1) Boston, MA 02109-3912 Telephone: (617) 918-1534

The administrative record containing all documents relating to this draft permit is on file and may be inspected at the EPA Boston office mentioned above between 9:00 a.m. and 5:00 p.m., Monday through Friday, except holidays.

PUBLIC COMMENT AND REQUEST FOR PUBLIC HEARING:

All persons, including applicants, who believe any condition of this draft permit is inappropriate, must raise all issues and submit all available arguments and all supporting material for their arguments in full by **April 18, 2013**, to the U.S. EPA, 5 Post Office Square, Boston, Massachusetts 02109-3912. Any person, prior to such date, may submit a request in writing to EPA and the State Agency for a public hearing to consider this draft permit. Such requests shall state the nature of the issues proposed to be raised in the hearing. A public hearing may be held after at least thirty days public notice whenever the Regional Administrator finds that response to this notice indicates significant public interest. In reaching a final decision on this draft permit, the Regional Administrator will respond to all significant comments and make the responses available to the public at EPA's Boston office.

FINAL PERMIT DECISION:

Following the close of the comment period, and after a public hearing, if such hearing is held, the Regional Administrator will issue a final permit decision and forward a copy of the final decision to the applicant and each person who has submitted written comments or requested notice.

DAVID FERRIS, DIRECTOR MASSACHUSETTS WASTEWATER MANAGEMENT PROGRAM MASSACHUSETTS DEPARTMENT OF ENVIRONMENTAL PROTECTION KEN MORAFF, ACTING DIRECTOR OFFICE OF ECOSYSTEM PROTECTION ENVIRONMENTAL PROTECTION AGENCY – REGION 1

Supplemental Exhibit 33

Guiding Principles on an Optional Approach for Developing and Implementing a Numeric Nutrient Criterion that Integrates Causal and Response Parameters

Purpose

The purpose of these guiding principles is to offer clarity to states about an optional approach for developing a numeric nutrient criterion that integrates causal (nitrogen and phosphorus) and response parameters into one water quality standard (WQS). The EPA recognizes that developing numeric values for both nitrogen and phosphorus may present challenges associated with the temporal and spatial variability, as well as the ability to tie them to environmental outcomes. As the EPA's understanding of nutrient science progresses, these guiding principles may be updated or supplemented with additional information.

States are, as always, encouraged to work closely with their EPA counterparts when developing numeric nutrient criteria, particularly if they are interested in following the approach outlined in these principles.

Disclaimer

These guiding principles do not impose legally binding requirements on the EPA, states, or the regulated community, nor do they confer legal rights or impose legal obligations upon any member of the public. The Clean Water Act (CWA) provisions and EPA regulations described in this document contain legally binding requirements. These guiding principles do not constitute a regulation, nor do they change or substitute for any CWA provision or EPA regulation.

I. Applicability

- 1. The integrated approach described in these guiding principles applies only to WQS for the nutrients nitrogen and phosphorus.
- 2. These guiding principles apply when states wish to rely on response parameters to indicate that a designated use is protected, even though a nitrogen and/or phosphorus level is/are above an adopted threshold. If a state prefers to apply causal and response parameters independently, the principles in II.C will not apply.
- 3. States interested in this approach should have a biological assessment program that confidently measures biological responses and other nutrient-related response parameters through a robust monitoring program to account for spatial and temporal variability to document the effects of nutrient pollution. This will allow the state to have the capability to: a) identify shifts in multiple biological assemblages (e.g., periphyton, benthic macroinvertebrates, fish) along a gradient of anthropogenic stress that can be tied to designated uses, and b) quantify the relationship between nitrogen and phosphorus concentrations and measures of biological assemblage response.

II. Criterion science and expression

A. Protectiveness

1. A criterion must protect the designated use of the water, and states should clearly identify the use(s) they are seeking to protect. Where a criterion is intended to

protect multiple designated uses, states must ensure that it protects the most sensitive one (40 CFR 131.11(a)).

- 2. Numeric values for all parameters must be set at levels that protect uses (i.e., before adverse conditions that will require restoration).
- 3. In order to comply with 40 CFR 131.10(b), states must ensure that WQS provide for the attainment and maintenance of the WQS of downstream waters.

B. Sound science rationale

- 1. Documentation supporting the criterion should identify all applicable nutrient pathways, addressing all potential direct and indirect effects (e.g., as identified in a conceptual model that outlines the effects of nutrient pollution). Documentation for the criterion should describe which pathways are and are not accounted for and why.
- 2. It is important to select biological response parameters that are consistent with the Agency's definition of assessment endpoints in the *Ecological Risk Assessment Guidelines*. Assessment endpoints should be relevant to management goals (e.g., protect and maintain aquatic life) and should be sensitive to the stressor of interest (e.g., increased nitrogen and phosphorus concentrations). Appropriate biological response parameters will directly link nutrient concentrations to the protection of designated uses.

Indicators that are most indicative of nutrient pollution in streams are intensively measured total phosphorus and total nitrogen, measures of primary productivity (e.g., benthic chlorophyll *a*, percent cover of macrophytes), measures of the algal assemblage (e.g., algal assemblage indices), and measures of ecosystem function (e.g., continuously monitored pH and dissolved oxygen).¹ On the other hand, reliance on higher trophic level indicators designed to measure general biological condition (fish or invertebrates) may not be adequately sensitive or diagnostic of nutrient pollution. Therefore, these general higher trophic level indicators may be used in a suite of response variables but should not be the predominant or sole indicator of nutrient pollution.

The EPA recommends the use of one or multiple of these ideal response indicators when deriving a combined criterion. This criterion should demonstrate the sensitivity of the response indicator(s) to increased nutrient concentrations and quantify how these nutrient-response linkages will achieve the goal of protecting and maintaining aquatic communities.

Appropriate type and quantity of response parameters may vary by state, ecosystem, and waterbody type.

- 3. It is important to have sufficient data to allow the development of quantitative relationships (e.g., via regression models). Sufficient data can also inform the selection of reference sites for deriving a criterion using the reference condition approach and calibration of mechanistic models.
- 4. States should clearly and thoroughly document in their WQS (or supporting documentation)—for public review and submission to the EPA—how the criterion was developed and the technical aspects of their biological assessment protocols

¹This conclusion resulted from a 2013 EPA-hosted scientific workshop held in Washington, DC.

(including the assessment endpoints). This will ensure reproducibility, transparency, and defensibility. (See 40 CFR 131.6(b), 131.20(b)).²

C. Expression of the Criterion

- 1. In order to ensure that states evaluate causal and response components as one standard when determining whether a segment is meeting any applicable WQS for purposes of CWA §303(d)(1)(A) and 40 CFR 130.7, causal and response parameters must be combined into one criterion.
- 2. All causal and response parameters should be expressed numerically.
- 3. Duration and frequency components for all parameters should be included in the criterion in the state's WQS.
- 4. The criterion should be expressed in a way that clearly establishes the water quality goal that applies for permitting, assessment/listing, and total maximum daily load (TMDL) decisions. However, the criterion should not include provisions or conditions (e.g., minimum sample size) that restrict its use for any CWA implementing program, including permitting, assessment/listing, or TMDL activities.

If a state identifies a scientifically defensible range of numeric values for the response parameters above which impairment of designated uses is known and below which designated uses are protected, the state should transparently identify and include as part of the criterion the decision framework it will use when waterbody conditions are within that range.

- 5. The criterion should be constructed in a way that integrates causal parameters and a suite of response parameters, clearly states the desired ambient condition of, or level of protection for, the waterbody, and allows for a transparent and reproducible assessment/listing decision. The criterion should make the following situations clear:
 - a. If all causal and response parameters are met, then the water quality criterion is met and the waterbody is meeting its designated uses.
 - b. If all response parameters are met, but one or more of the causal parameters is exceeded, then the criterion is met and the waterbody is meeting its designated uses.
 - c. If a causal parameter is exceeded and any applicable response parameter is exceeded, then the criterion is not met and the waterbody is not meeting its designated uses.
 - d. If a causal parameter is exceeded and data are unavailable for any applicable response parameters, then the criterion is not met and the waterbody is not meeting its designated uses.
 - e. If a causal parameter is not exceeded but an applicable response variable is exceeded, then the criterion is not met and the waterbody is not meeting its designated uses (in this scenario, further investigation may be warranted to determine if nutrient pollution is the cause).

² For example, the submittal should have sufficient detail so that the public and the EPA can understand and evaluate the appropriateness of the metrics, QA/QC of data, thresholds for determining biological attainment/nonattainment, evaluation of upstream/downstream conditions, and how trends in biological and chemical quality will be considered, when available.

III. Implementation

A. Section 303(d) Assessment and Listing

- 1. The CWA Section 303(d) assessment methodology should be consistent with the criterion.
- CWA Section 303(d) requirement that states identify water quality-limited segments still requiring TMDLs where pollution controls are not stringent enough to implement any WQS still applies.
- 3. If a causal parameter is significantly exceeded but no response parameters are exceeded, then the state should pursue additional studies to determine whether site-specific criteria are appropriate.
- 4. States should have a process for monitoring response parameters downstream when assessing upstream conditions.

B. Permitting

- 1. States should develop NPDES permitting implementation procedures to ensure a consistent application of the criterion.
- 2. NPDES permits must contain limits for any pollutants or pollutant parameters that are or may be discharged at levels that will cause, have reasonable potential to cause, or contribute to an excursion above any WQS. (40 CFR 122.44(d)(1)). Such limits must be sufficiently stringent to achieve all applicable WQSs. Under this approach, where reasonable potential exists, permit writers must include limits in permits to achieve the WQS and, in doing so, should develop water quality-based effluent limits based on the numeric nutrient causal parameters.